Drain: John OSAM ORAM Drain #: /67
Improvement/Arm: KINGSMULT SECTION 5
Operator: JOH Date: 6-3-09
Drain Classification: Urban/Rural Year Installed: /998

GIS Drain Input Checklist

Pull Source Documents for Scanning

Digitize & Attribute Tile Drains

Digitize & Attribute Storm Drains

Digitize & Attribute SSD

Digitize & Attribute Open Ditch

Stamp Plans

Sum drain lengths & Validate

Enter Improvements into Posse

Enter Drain Age into Posse

Sum drain length for Watershed in Posse

Check Database entries for errors

Gash 34 Footages for Historical Cost

	<u> </u>	<u>Drain Le</u>	ength Log	ai Cost		
Drain-Improvement:	Kir	gsmile D	rain: Ki	ngshill	Sec 5	м.
		•			Maralin'Apopt	
Drain Type:	Size:	Length	Length (DB Query)	Length Reconcile	Price:	Cost:
550	6"	3,738.54		-2,426'	1356,54	
RLP	15"	3,738.54' 337'	ø	-337		
	18"	447	ø	-447		
	214	84'	ø	-84		
	244	285.	Ø	-84 -285 -168		
	27"	168'	Ø	-168		
			,	,		
						_
	Sum:	5,059,54	1312.54'	-3,747'	-	
Final Report:						
Comments:						

rinai Report:	
Comments: ALL PIPE LENGTH OF LEAGES ARE PLACED IN KINGSMILL SECTION 5 - SPRINGHAM RUN DRAIN	

Kingsmill - Section 5

Bonds: SIN044554 = \$79,000.00

Total bond amount split 2 ways:

John Osborn drain Springmill Run drain 1,312.54'

3,590'

Total Footage

4,902.54'

John Osborn drain:

1312.54 / 4902.54 = 0.27 = 27%

Springmill Run drain:

3590 / 4902.54 = 0.73 = 73%

27 + 73 = 100

Cost Per Improvement:

John Osborn drain:

79,000.00 * 27% = \$21,330.00

Springmill Run drain:

79,000.00 * 73% = \$57,670.00

\$21,330.00 + \$57,670.00 = \$79,000.00





Kenton C. Ward, Surveyor

Phone (317) 776-8495

Fax (317) 776-9628

Suite 146 One Hamilton County Square Noblesville, Indiana 46060-2230

TO: HAMILTON COUNTY DRAINAGE BOARD

Jan 12, 1998

RE: John Osborn Drain-Kingsmill, Section 5 Arm

Attached is a petition, non-enforcement request, plans, calculations, quantity summary and assessment roll for the <u>Kingsmill Section 5 Arm, John Osborn</u> Drain. I have reviewed the submittals and petition and have found each to be in proper form.

I have made a personal inspection of the land described in the petition. Upon doing so, I believe that the drain is practicable; will improve the public health; benefit a public highway and be of public utility; and that the costs, damages and expenses of the proposed drain will probably be less than the benefits accruing to the owners of land likely to be benefited. The drain will consist of the following:

6"	SSD	1686 ft	21"	RCP	84 ft
15"	RCP	337 ft	24"	RCP	285 ft
18"	RCP	447 ft	27"	RCP	168 ft

The total length of the drain will be 3007 feet.

The subsurface drains (SSD) to be part of the regulated drain are those located under the curbs. Only the main SSD lines which are located within the right of way are to be maintained as regulated drain. Laterals for individual lots will not be considered part of the regulated drain.

I have reviewed the plans and believe the drain will benefit each lot equally. Therefore, I recommend each lot be assessed equally. I also believe that no damages will result to landowners by the construction of this drain. I recommend a maintenance assessment of \$25.00 per lot, \$2.00 per acre for roadways with a \$25.00 minimum. With this assessment the total annual assessment for this drain/this section will be \$\frac{1}{25000}\$.

Parcels assessed for this drain may be assessed for the Williams Creek, Springmill Run or Collins-Osborn Drain at sometime in the future.

I believe this proposed drain meets the requirements for Urban Drain Classification as set out in IC 36-9-27-67 to 69. Therefore, this drain shall be designated as an Urban Drain.

I recommend that upon approval of the above proposed drain that the Board also approve the attached non-enforcement request. This request is for the reduction of the regulated drain easement to those easement widths as shown on the secondary plat for <u>Kingsmill</u>, <u>Section 5 Arm</u> as recorded in the office of the Hamilton County Recorder.

I recommend the board set a hearing for this proposed drain for February 1998.

Kenton C. Ward Hamilton County Surveyor STATE OF INDIANA)
COUNTY OF HAMILTON)

TO: Hamilton County Drainage Board, Noblesville, Indiana & County Surveyor, Courthouse, Hoblesville, Indiana

In the matter of Kings Mill Subdivision,

Section Five Drain Petition.

Petitioner believes that the cost, damages and expenses of the proposed improvement will be less than the benefits which will result to the owners of the land likely to be benefited thereby. Petitioner believes the proposed improvement will:

- (a) improve public health
- (b) bounfit a public street
- (c) be of public utility

Petitioner agrees to pay the cost of construction of the drainage system and requests periodic maintenance assessments by the Board thereafter. The Petitioner also agrees to the following:

1. To provide the Drainage Board a Performance Bond for the portion of the drainage system which will be made a regulated drain. The bond will be in the amount of 100% of the Engineers estimate. The bond will be in effect until construction of 100% of the system is completed and so certified by the Engineer.

- 2. The Petitioner shall retain the Engineer throughout the construction phase. At completion of the project the Petitioners Engineer shall pertify that the drainage system which is to be maintained as a regulated drain has been constructed as per construction plans.
- 3. The Petitioner shall request all changes from the approved plan prior to implementation of the change. All changes shall be documented and given to the Surveyor to be placed in the Drain file.
- 4. The Petitioner shall fustruct his Engineer to provide a a reproducable print on a 24" x 36" mylar of the final design of the Drainage System. This shall be submitted prior to the release of the Performance Bond.
- 5. The Petitioner shall comply with the Erosion Control Plan as specified on the construction plans. Failure to comply with the Erosion Control Plan shall be determined by the Board as being an obstruction to the drainage system. The Surveyor shall immediately install or repair the needed measures as per 10 36-9-27-46.

The Petitioner further requests that the Drain be classified as an Urban Drain.

SIGNED

STORED

STORED

STORED

STORED

FRINTED NAME

FRINTED NAME

RECORDED OWNER (S) OF LAND INVOLVED

FINDINGS AND ORDER

CONCERNING THE MAINTENANCE OF THE

Kingsmill-5 John Osborn DRAIN

On this <u>23rd</u> day of <u>February</u> 19 98 the Hamilton County Drainage Board has held a hearing on the Maintenance Report and Schedule of Assessments of the <u>John Osborn Drain-Kingsmill Section</u> 5

Evidence has been heard. Objections were presented and considered. The Board then adopted the original/amended Schedule of Assessments. The Board now finds that the annual maintenance assessments will be less than the benefits to the landowners and issues this order declaring that this <u>Maintenance Fund be established</u>.

HAMILTON COUNTY DRAINAGE BOARD

Henr C. Member

Member

ATTEST: Manual Con Olong Administrative Secretary Revised 12/95

BEFORE THE HAMILTON COUNTY DRAINAGE BOARD IN THE MATTER OF THE John Osborn Drain-Kingsmill Section 5

NOTICE

TO WHOM IT MAY CONCERN AND	
Notice is hereby given of the Hearing of the Hamil	ton County
Drainage Board on the <u>Kingsmill Section 5 John Osborn</u> Dr	ain, on
February 23, 1998 , at 9:20 A.M. in the Commissioner	s's Court,
Hamilton County Judicial Center, One Hamilton County Sq	<u>uare</u>
Noblesville, Indiana and which the Maintenance Report o	f the
Board have been filed and are available for public insp	ection in
the Office of the Hamilton County Surveyor.	

Hamilton County Drainage Board

ATTEST Manufellen Oldham Administrative Secretary

ONE TIME ONLY

BEFORE THE HAMILTON
COUNTY DRAINAGE BOARD
IN THE MATTER OF THE

Kingsmill Section 5 - John Osborn DRAIN

NOTICE

Notice is hereby given pursuant to Section 405 of the 1965
Indiana Drainage Code that this Board, prior to final adjournment
has issued an order adopting the Schedule of Assessments, filed
the same and made public announcement thereof at the hearing and
ordered publication. If judicial review of the findings and order
of the Board is not requested pursuant to Article Eight of this
code within twenty (20) days from the date of this publication,
the order shall be conclusive.

HAMILTON COUNTY DRAINAGE BOARD

ATTEST

Administrative Secretary

ONE TIME ONLY





National City Bank, Indiana 101 West Washington Street Indianapolis, IN 46255

International Department

Telex: 244038 Cable: Frenzel

STANDBY LETTER OF CREDIT

Letter of Credit No. SIN044554

December 15, 1997

BENEFICIARY

APPLICANT

HAMILTON COUNTY DRAINAGE BOARD

KINGSMILL CORPORATION P. O. Box 649

1 Hamilton County Square Noblesville, IN 46060 Carmel, IN 46032

We hereby establish our Irrevocable Letter of Credit in your favor, for the account indicated above, for the sum or sums not exceeding an aggregate amount of USD\$80,500.00 (Eighty Thousand Five Hundred U.S. Dollars.)

Funds are available by your drafts at sight drawn on National City Bank of Indiana, Indianapolis, Indiana.

Drafts are to accompanied by:

- 1. The original of this Letter of Credit No. SIN044554.
- 2. Beneficiary's signed certificate stating that "Kingsmill Corporation has failed to complete the storm sewers (\$43,000.00), subsurface drain (\$24,500.00), erosion control (\$11,500.00), and monuments and markers (\$1,500.00) in Kings Mill, Section V."

We engage with you that all draft(s) drawn under and in accordance with the terms of this Letter of Credit shall be duly honored upon presentation.

Drafts must be marked "Drawn under National City Bank of Indiana, Indianapolis, Indiana letter of credit number SIN044554." Drafts drawn under this letter of credit must be presented on or prior to the expiration date of December 15, 1998.

Except as otherwise expressly stated herein, this credit is subject to the Uniform Customs and Practice for Documentary Credits (1993 Revision), International Chamber of Commerce, Publication No. 500.

Very Truly Yours,

Letter of Credit Specialist I

Janet Stroebel Vice President

CERTIFICATE OF COMPLETION AND COMPLIANCE

FILED

NOV 0 C 1998

OFFICE OF HAMILTON COUNTY SURVEYOR

To: Hamilton County Surveyor

Re: Kings Mill Section Five

I hereby certify that:

- 1. I am a Registered Land Surveyor or Engineer in the State of Indiana.
- 2. I am familiar with the plans and specifications for the above referenced subdivision .
- 3. I have personally observed and supervised the completion of the drainage facilities for the above referenced subdivision.
- 4. The drainage facilities within the above referenced subdivision to the best of my knowledge, information and belief have been installed and completed in comformity with all plans and specifications.

Signature: Ull H. New	Date: 11/4/98
Type or Print Name: Allan H. Weihe	
Business Address: 10505 N. College	Ave., Indianapolis, IN. 46280
Telephone Number: 317-846-6611	·
SEAL NO. 8827	INDIANA REGISTRATION NUMBER
NO. 8827 STATE OF	#8827





Kenton C. Ward, Surveyor

Phone (317) 776-8495 Fax (317) 776-9628 Suite 146 One Hamilton County Square Noblesville, Indiana 46060-2230

To: Hamilton County Drainage Board

September 8, 1999

Re: John Osborne Drain: Kingsmill Sec. 5

Attached are as-builts, certificate of completion & compliance, and other information for Kingsmill Sec. 5. An inspection of the drainage facilities for this section has been made and the facilities were found to be complete and acceptable.

During construction, changes were made to the drain which will alter the plans submitted with my report for this drain dated January 12, 1998. The changes are as follows:

Structure: T.C.: I.E.: Pipe: Length: Original Plans: Difference:

# 25	894.25	890.95			
# 23	894.37	890.37	15	40	
# 24	894.4	891.1			
# 23	894.37	890.37	15	41	
# 23	894.37	890.37			
EX. STR.	893.39	888.99	15	256	
# 22	895.04	892.54			
# 21	895.36	891.55	18	175	
# 21	895.36	891.55			
# 20	895.34	891.51	18	28	
# 20	895.34	891.51			
# 19	895.86	891.16	18	43	
# 19	895.86	891.16			
# 18	893.41	889.71	18	201	
# 18	893.41	889.71			
# 17	892.24	889.64	21	84	
# 17	892.24	889.64			
# 16	892.81	888.53	24	213	
# 16	892.81	888.53			
# 15	892.44	888.14	24	72	

	X 2				24	285
					21	84
RUBY COURT	297.51				18	447
ONYX DRIVE	1025.48				15	337
TOPAZ LANE	546.28				27	168
6" SSD Streets:					RCP Totals:	
EX. STR.	892.45	887.25	27	168		
# 15		888.14				·

The length of the drain due to the changes described above is now 5,059 feet.

The non-enforcement was approved by the Board at its meeting on February 23, 1998 and recorded under instrument #9909902294.

The bond or letter of credit from National City Bank, number SIN44554; in the amount of \$80,500.00 for storm sewers, subsurface drains, erosion control and monumentation; was released March 22, 1999.

I recommend the Board approve the drains construction as complete and acceptable.

Sincerely,

Kenton C. Ward,

Hamilton County Surveyor

KCW/slm

Asbuilt Structures

Eng. Proj #Weihe Engineers 93-1292

Project: KING'S MILL SEC. 5

Structure:	T.C.;	I.E.:	Pipe:	Length:	Original Plans:	Difference:
# 25	894.25	890.95	!			1
# 23	894.37	890.37	15	40		
# 24	894.4	891.1				
# 23	894.37	890.37	15	41		
# 23		890.37				
EX. STR.	893.39	888.99	15	256		
# 22	895.04	892.54				- · · · · · · · · · · · · · · · · · · ·
# 21	895.36	891.55	18	175		<u> </u>
# 21	895.36	891.55				
# 20	895.34	891.51	18	28		
# 20	895.34	891.51				
# 19	895.86	891.16	18	43		
# 19	895.86	891.16				
# 18	893.41	889.71	18	201		
# 18	893.41	889.71				
# 17	892.24	889.64	21	84		
# 17	892.24	889.64				
# 16	892.81	888.53	24	213		
# 16	892.81	888.53				
# 15	892.44	888.14	24	72		
# 15	892,44	888.14			·	

6" SSD Streets:

TOPAZ LANE	546.28
ONYX DRIVE	1025.48
RUBY COURT	297.51
	X 2

EX. STR.

892.45

Total: 3738.54	Total:	1321
-----------------------	--------	------

27

168

RCP Totals:

27

15

18

21

168

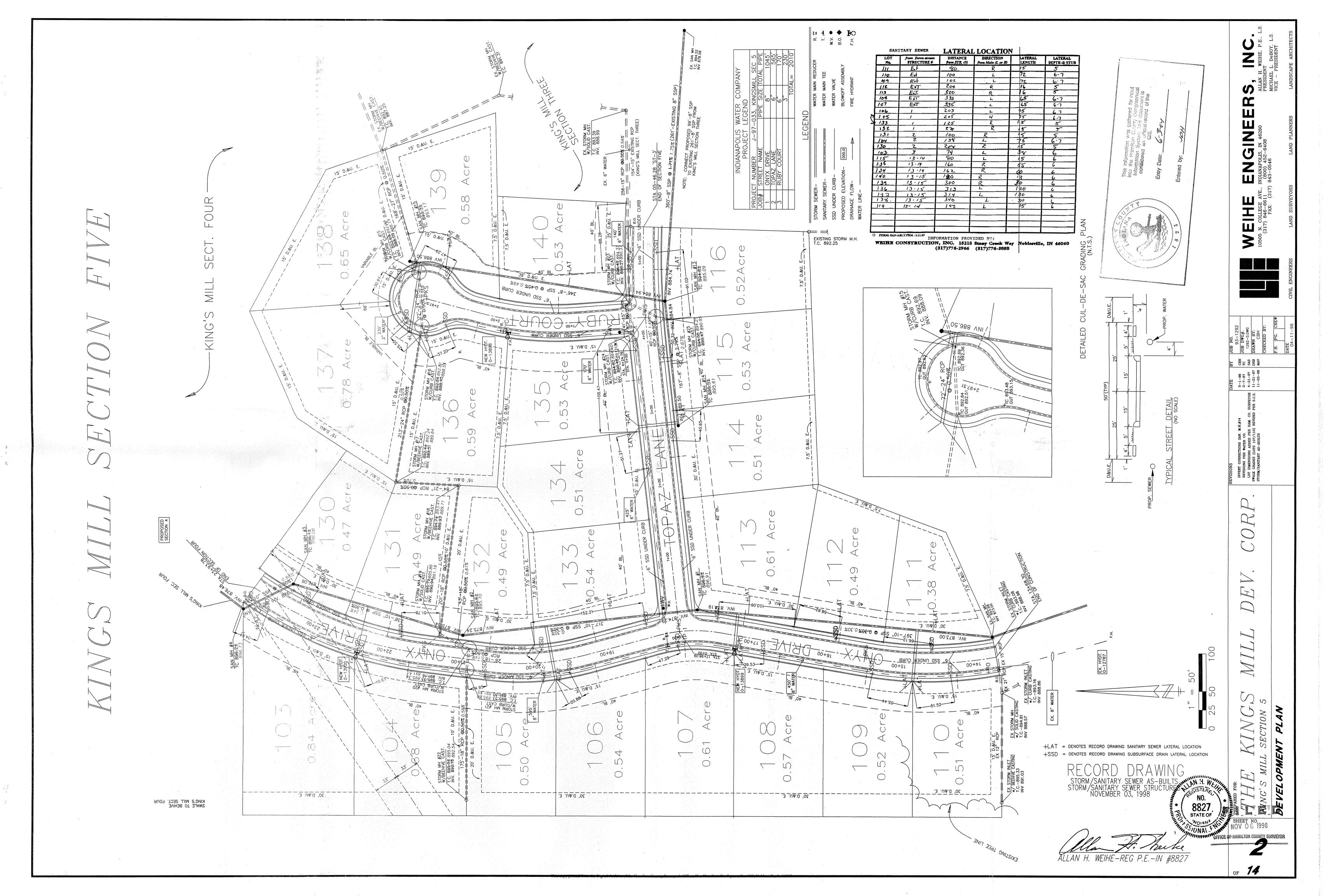
337

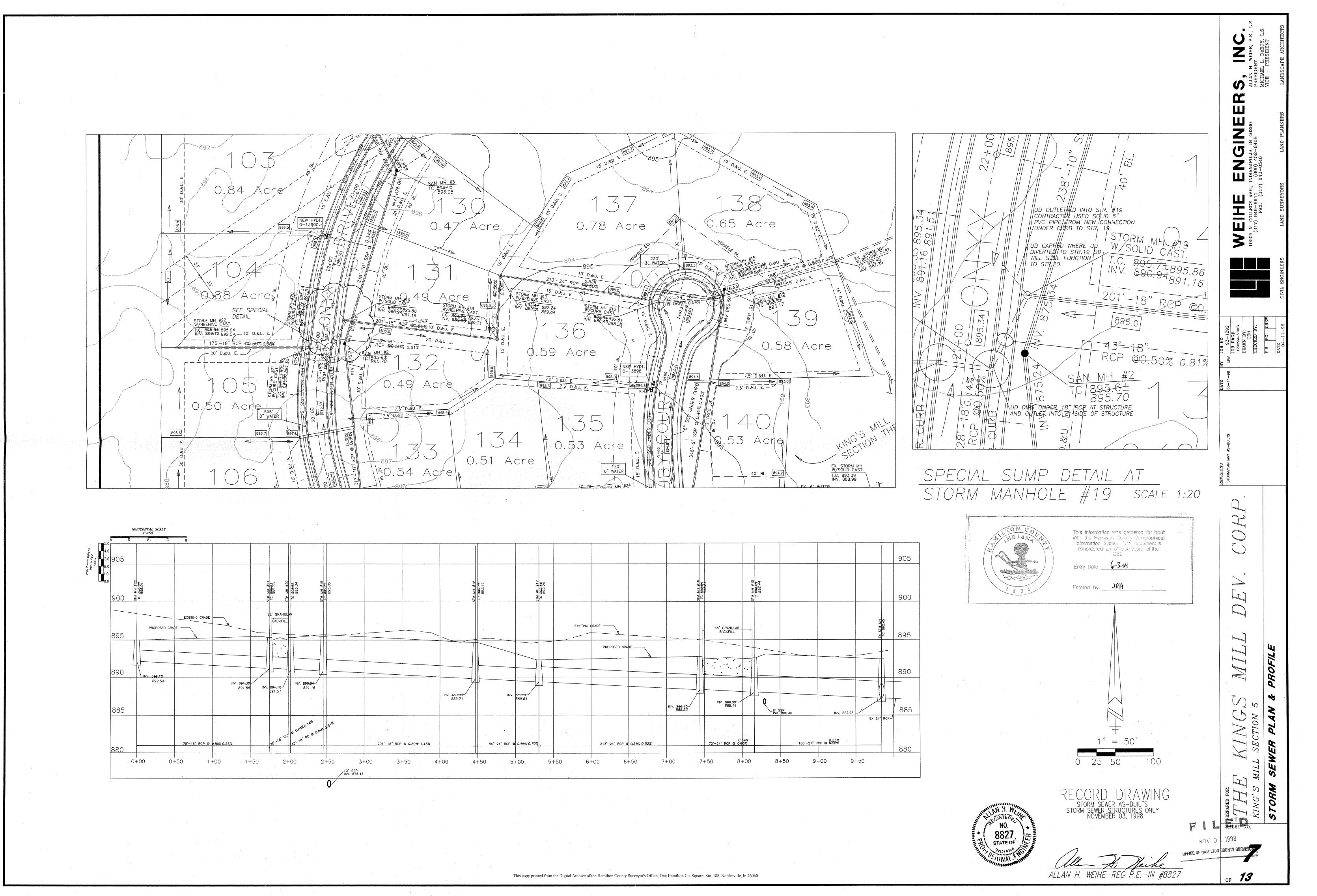
447

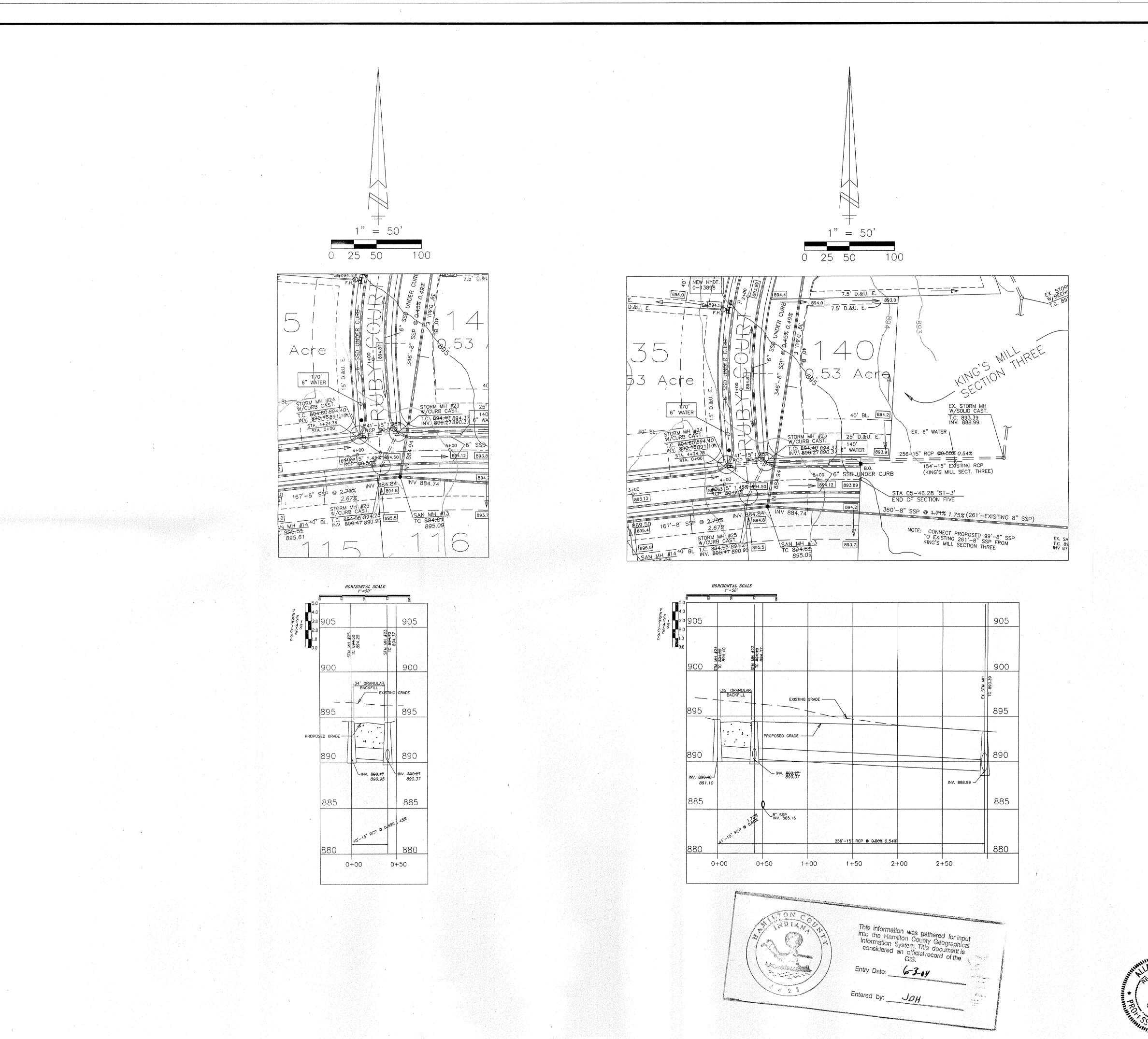
84 285

Total Length of Drain: 5,059

887.25

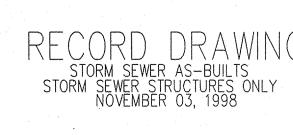






This copy printed from the Digital Archive of the Hamilton County Surveyor's Office; One Hamilton Co. Square, Ste. 188, Noblesville, In 46060





SHEET NO.

NEIHE, P.E., L.S

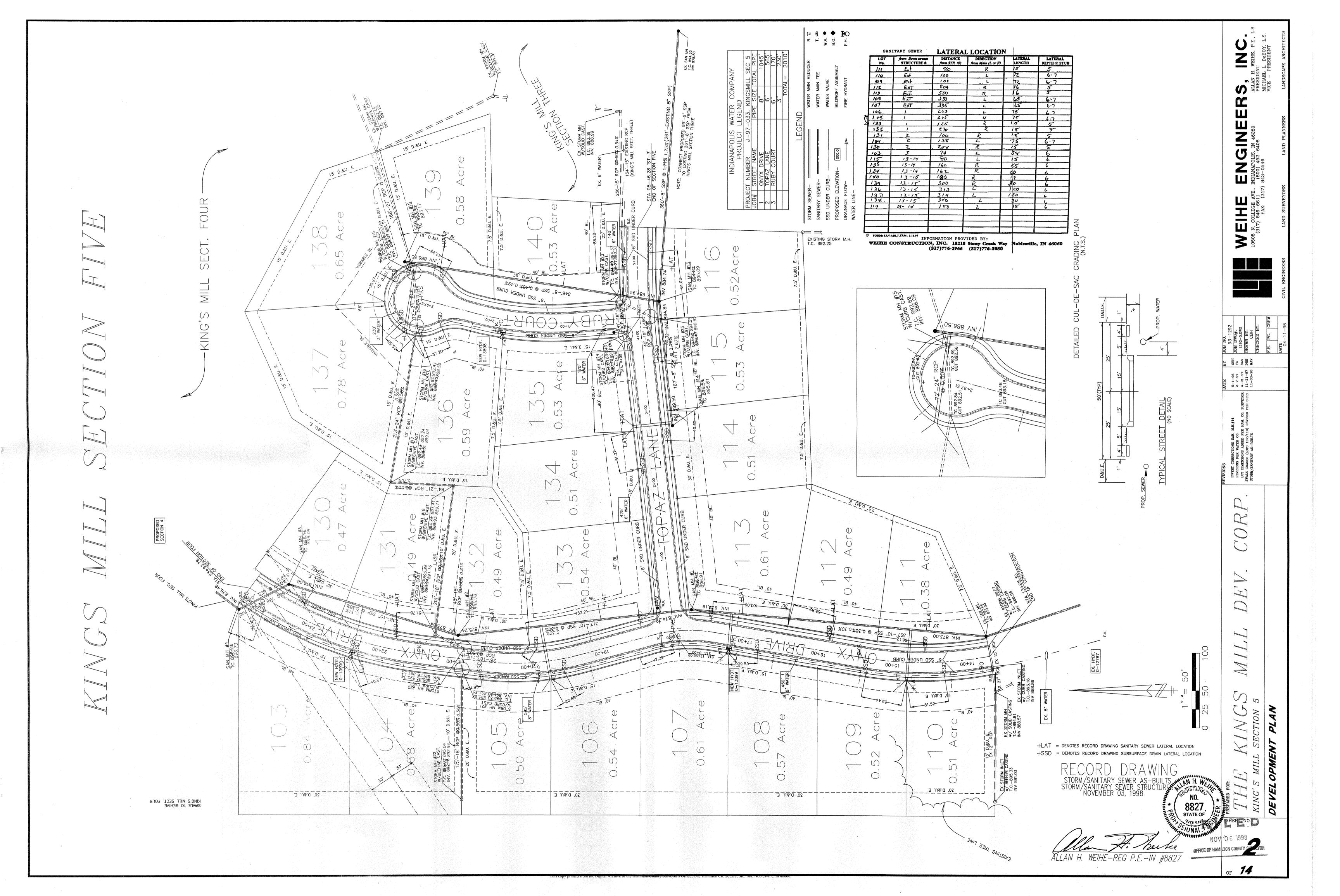
ENGINEERS, IN 46280 ALLAN H (800) 452-6408 MICHAEL (7) 843-0546 MICHAEL VICE -

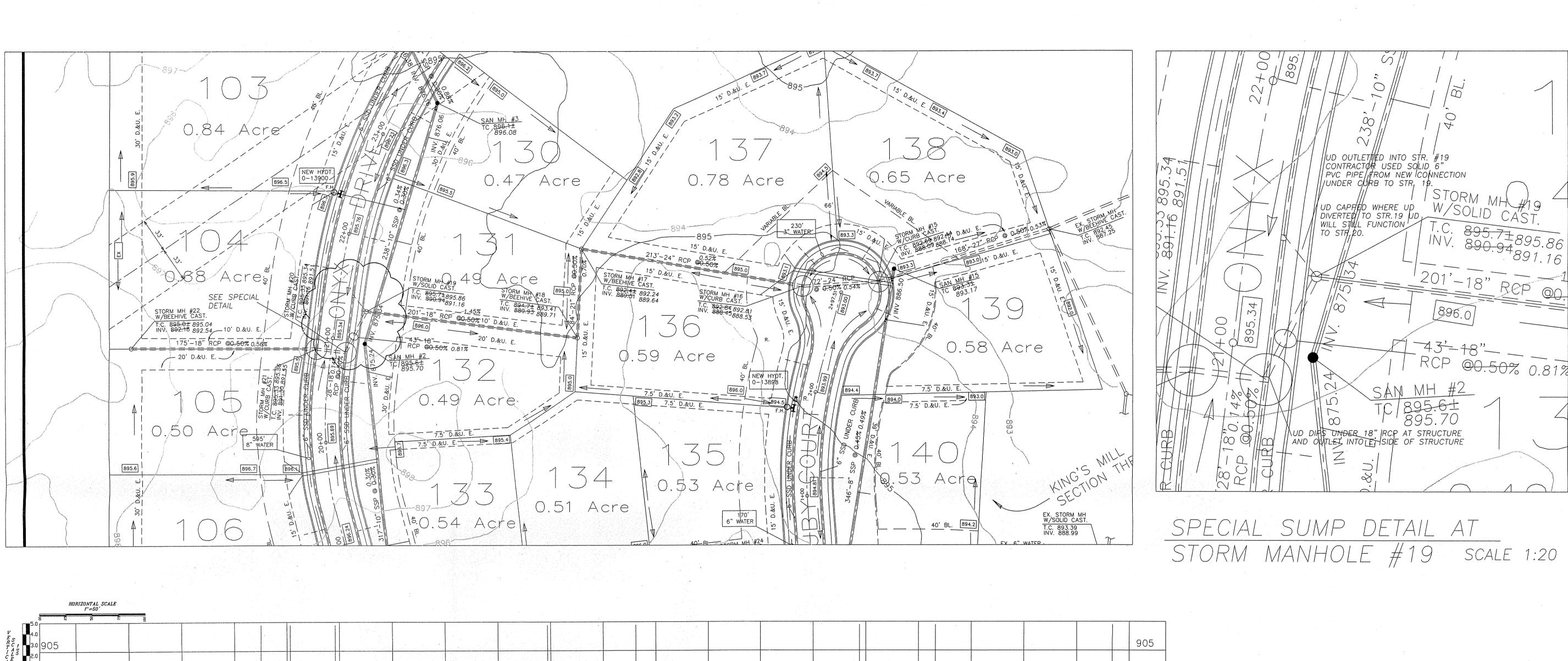
WEIHE

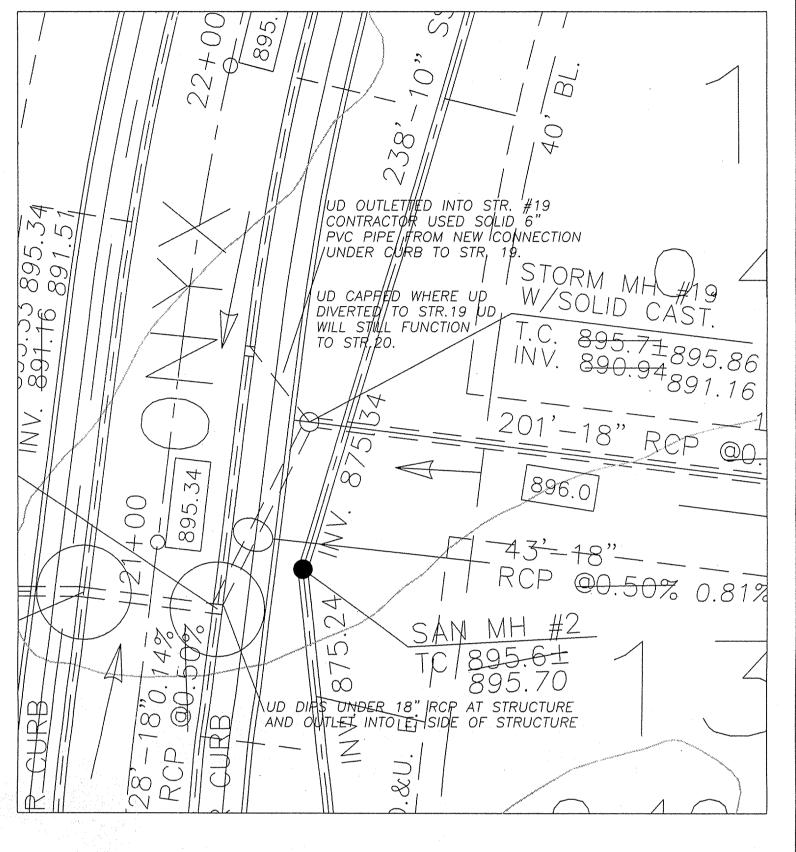
10505 N. COLLEGE AVE
(317) 846-6611
FAX: (31

NOV 0 6 1998

OFFICE OF HAMILTON COUNTY SURVEYOR



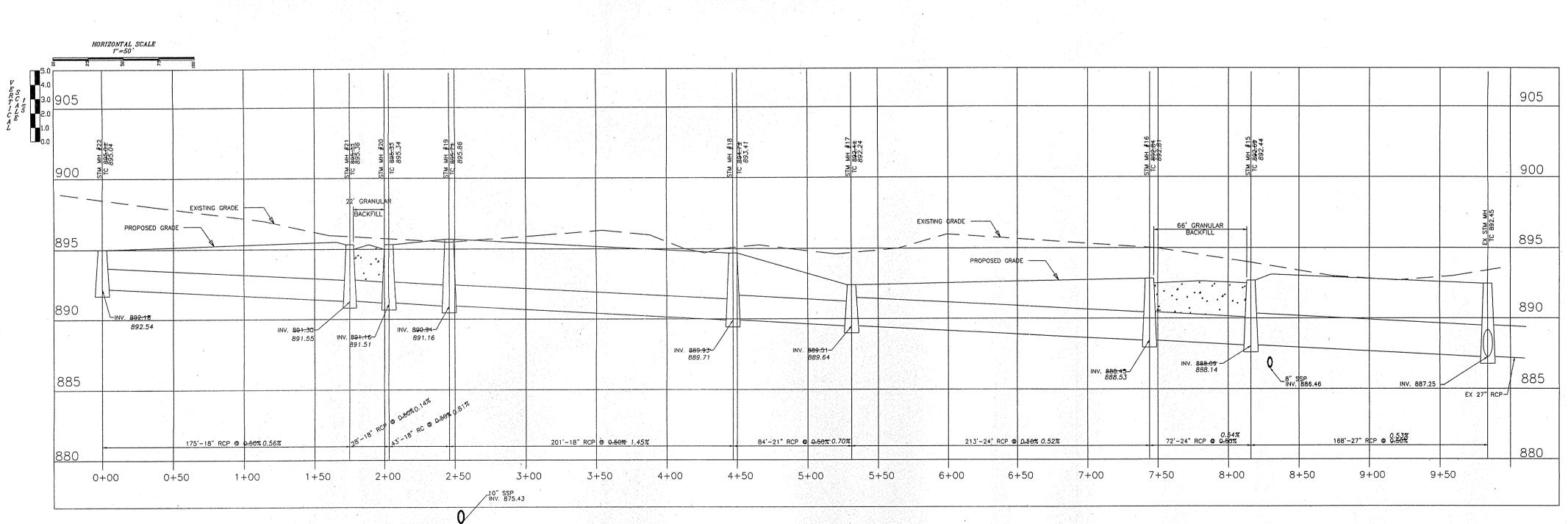


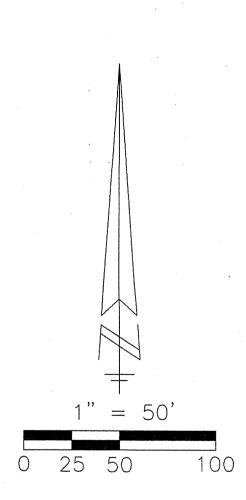


ENGINEERS, I MIDIANAPOLIS, IN 46280 ALLAN H. W (800) 452-6408 MICHAEL L. VICE - PRE

WEIHE
10505 N. COLLEGE AVE.,
(317) 846-6611
FAX: (317)

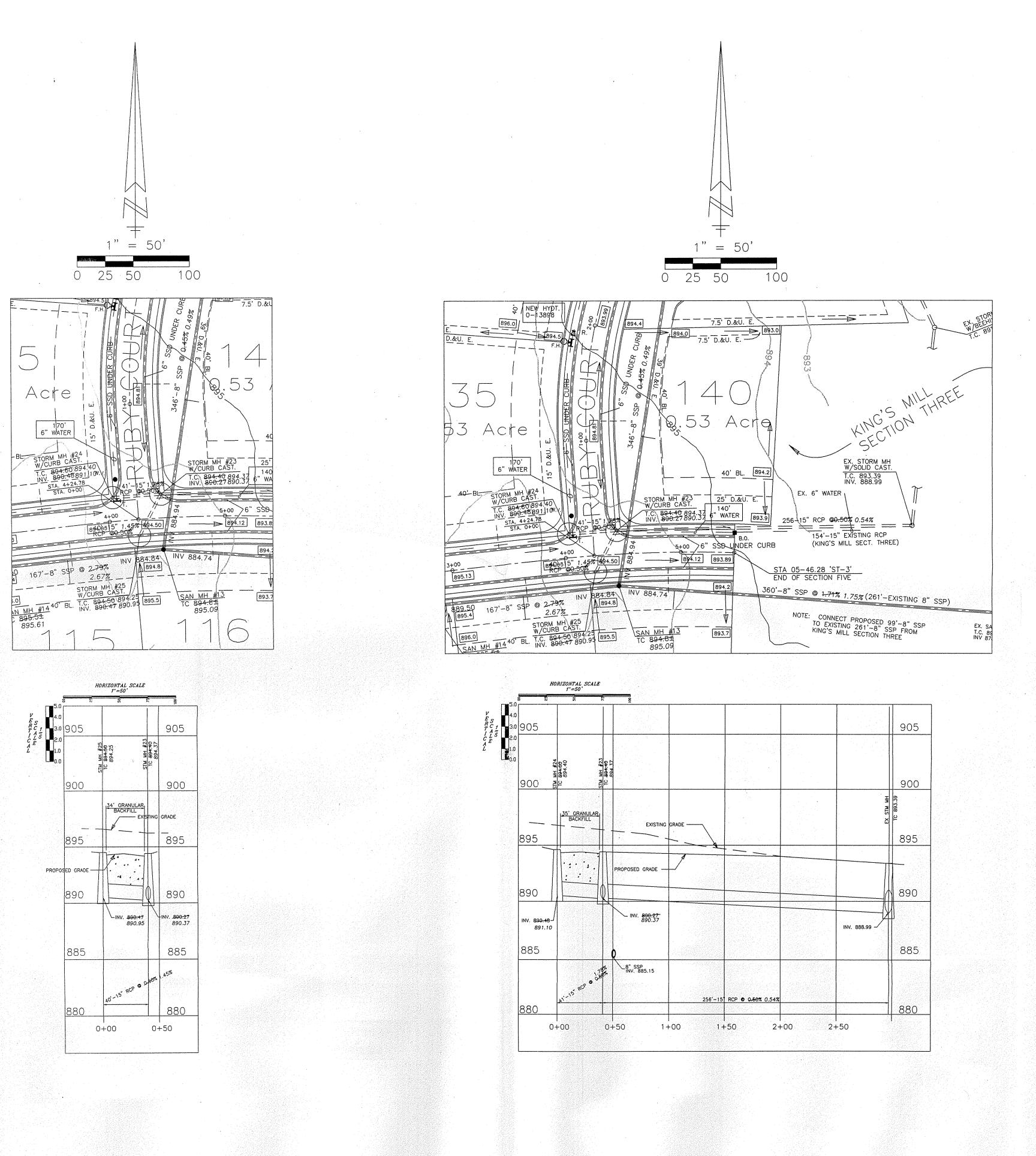
R





of 13

This copy printed from the Digital Archive of the Hamilton County Surveyor's Office; One Hamilton Co. Square, Ste. 188, Noblesville, In 46060



OFFICE OF HAMILTON COUNTY SURVEYOR

NEIHE, P.E., L.S

WEHE

10505 N. COLLEGE AVE., II

(317) 846-6611

FAX: (317) 4

0

This copy printed from the Digital Archive of the Hamilton County Surveyor's Office; One Hamilton Co. Square, Ste. 188, Noblesville, In 46060