
Drain: MERRIMAL DRAN	Drain #: 278
Improvement/Arm: <u>MERRIMAC-SEC</u>	TION 2
Operator: JOH	<b>Date:</b> <u>Z-10-04</u>
Drain Classification: Urban/Rur	al Year Installed: 278

### **GIS Drain Input-Checklist**

- Pull Source Documents for Scanning
- Digitize & Attribute Tile Drains
- Digitize & Attribute Storm Drains
- Digitize & Attribute SSD
- Digitize & Attribute Open Ditch
- Stamp Plans
- Sum drain lengths & Validate
- Enter Improvements into Posse
- Enter Drain Age into Posse
- Sum drain length for Watershed in Posse
- Check Database entries for errors

<u>AR 2-10</u> <u>NA</u> <u>QR 2-10</u> <u>QR 2-10</u> <u>NA</u> <u>QR 2-10</u> <u>QR 2-10</u> <u>QR 2-10</u> <u>QR 2-10</u> <u>QR 2-10</u> <u>JR 2-10</u> <u>JR 2-10</u> <u>JR 3-1</u> <u>JR 3-1</u> <u>JR 3-1</u> <u>QR 2-10</u>



Noblesville, Indiana 46060-2230

TO: HAMILTON COUNTY DRAINAGE BOARD RE: Merrimac Drain-Section 2

Fax (317) 776-9628

Attached is a petition, non-enforcement request, plans, calculations, quantity summary and assessment roll for the Section 2 Arm Merrimac Drain. I have reviewed the submittals and petition and have found each to be in proper form.

I have made a personal inspection of the land described in the petition. Upon doing so, I believe that the drain is practicable; will improve the public health; benefit a public highway and be of public utility; and that the costs, damages and expenses of the proposed drain will probably be less than the benefits accruing to the owners of land likely to be benefited. The drain will consist of the following:

6"	SSD	8,694	feet	24"	RCP	738	feet
12"	RCP	1,715	feet	30"	RCP	311	feet
15"	RCP	525	feet	36"	RCP	617	feet
18"	RCP	221	feet				

The total length of the drain will be 12,821 feet.

The subsurface drains (SSD) to be part of the regulated drain are those located under the curbs. Only the main SSD lines, which are located within the Right of Way, are to be maintained as regulated drain. Laterals for individual lots will not be considered part of the regulated drain.

I have reviewed the plans and believe the drain will benefit each lot equally. I also believe that no damages will result to landowners by the construction of this drain. I recommend a maintenance assessment of \$30.00 per lot, \$5.00 per acre for roadways, with a \$30.00 minimum. With this assessment the total annual assessment for this section will be \$ 1755.00 .

Page #2

Parcels assessed for this drain may be assessed for the Osborn-Collins Drain or Williams Creek Drain at sometime in the future.

I believe this proposed drain meets the requirements for Urban Drain Classification as set out in IC 36-9-27-67 to 69. Therefore, this drain shall be designated as an Urban Drain.

I recommend that upon approval of the above proposed drain that the Board also approve the attached non-enforcement request. This request is for the reduction of the regulated drain easement to those easement widths as shown on the secondary plat for Merrimac Section 2 as recorded in the office of the Hamilton County Recorder.

I recommend the Board set a hearing for this proposed drain for September 1996.

Kentón C. Ward Hamilton County Surveyor KCW/no

Fidelity and Deposit Company

HOME OFFICE

OF MARYLAND

BALTIMORE, MD. 21203

Has expired But not released

SUBDIVISION BOND #3069 58 07

KNOW ALL MEN BY THESE PRESENTS, That we, Wilfong Construction Co., Inc. and Merrimac Corporation and M. Kathleen McKinney Stasey and Fidelity and Deposit Company of Maryland, of Baltimore, as Principal, Maryland, as Surety, are held and firmly bound unto the Hamilton County Board of Commissioners in the sum of <u>One Hundred Seventy Six Thousand Five Hundred Sixty</u> Four & XX/100 (\$176,564.00 ) Dollars for the payment of which, well and truly to be made, we jointly and severally bind ourselves, our heirs, legatees, executors, administrators, personal representatives, successors and assigns firmly by these

Sealed with our seals and dated this 30th November 19 95 \_ day of

THE CONDITIONS OF THE ABOVE OBLIGATION ARE SUCH THAT:

Whereas, the Hamilton County Board of Commissioners

	has granted with
and Merrimac Corporation and M. Kathleen Mc	has granted Wilfong Construction Co., Inc.
Storm Sewer and	Sub surface - Merrimac - Section IT

Now, if said Wilfong Construction Co., Inc. and Merrimac Corporation and M. Kathleen shall improve said Merrimac Section II in accordance with specifications and regulations of the McKinney Stasey

Hamilton County Board of Commissioners and comply with all of the provisions of said permit then this obligation to be void, otherwise to be and remain in full force and effect. WILFONG CONSTRUCTION CO., INC.

Zereseptrat MERRIM CORPORATION BY: M Kathleen Mckinney Stasey FIDELITY AND DEPOSIT COMPANY OF MARYLAND

Attorney-in-Fact

1-27-97

## Power of Attorney FIDELITY AND DEPOSIT COMPANY OF MARYLAND

HOME OFFICE, BALTIMORE, MD

And the execution of such bonds or undertakings in pursuance of these presents, shall be as binding upon said Company, as fully and amply, to all intents and purposes, as if they had been duly executed and acknowledged by the regularly elected officers of the Company at its office in Baltimore, Md., in their own proper persons. This power of attorney revokes that issued on behalf of William E. Frick, Jr., etal, dated January 4, 1994.

The said Assistant Secretary does hereby certify that the extract set forth on the reverse side hereof is a true copy of Article VI, Section 2, of the By-Laws of said Company, and is now in force.

IN WITNESS WHEREOF, the said Vice-President and Assistant Secretary have hereunto subscribed their names and affixed the Corporate Seal of the said FIDELITY AND DEPOSIT COMPANY OF MARYLAND, this \_\_\_\_\_27th \_\_\_\_\_day of \_\_\_\_\_\_day of \_\_\_\_\_\_

	FIDELITY AND DEPOSIT COM	IPANY OF MARYLAND	$\Omega \rho$	
ATTEST:	Der	_		
	Assistant Secretary	By	Vice-President	
STATE OF MARYLAND COUNTY OF BALTIMORE	ss:		· · · ·	

On this <u>27th</u> day of <u>June</u>, A.D. 1925, before the subscriber, a Notary Public of the State of Maryland, duly commissioned and qualified, came C. M. PECOT, JR., Vice-President and C. W. ROBBINS, Assistant Secretary of the FIDELITY AND DEPOSIT COMPANY OF MARYLAND, to me personally known to be the individuals and officers described in and who executed the preceding instrument, and they each acknowledged the execution of the same, and being by me duly sworn, severally and each for himself deposeth and saith, that they are the said officers of the Company aforesaid, and that the seal affixed to the preceding instrument is the Corporate Seal of said Company, and that the said Corporate Seal and their signatures as such officers were duly affixed and subscribed to the said instrument by the authority and direction of the said Corporation.

IN TESTIMONY WHEREOF, I have hereunto set my hand and affixed my Official Seal the day and year first above written.



#### \_\_\_\_

#### CERTIFICATE //

I, the undersigned, Assistant Secretary of the FIDELITY AND DEPOSIT COMPANY OF MARYLAND, do hereby certify that the original Power of Attorney of which the foregoing is a full, true and correct copy, is in full force and effect on the date of this certificate; and I do further certify that the Vice-President who executed the said Power of Attorney was one of the additional Vice-Presidents specially authorized by the Board of Directors to appoint any Attorney-in-Fact as provided in Article VI, Section 2, of the By-Laws of the FIDELITY AND DEPOSIT COMPANY OF MARYLAND.

This Certificate may be signed by facsimile under and by authority of the following resolution of the Board of Directors of the FIDELITY AND DEPOSIT COMPANY OF MARYLAND at a meeting duly called and held on the 16th day of July, 1969.

RESOLVED: "That the facsimile or mechanically reproduced signature of any Assistant Secretary of the Company, whether made heretofore or hereafter, wherever appearing upon a certified copy of any power of attorney issued by the Company, shall be valid and binding upon the Company with the same force and effect as though manually affixed."

Assistant Secretary

L1428c-044

## EXTRACT FROM BY-LAWS OF FIDELITY AND DEPOSIT COMPANY OF MARYLAND

"Article VI, Section 2. The Chairman of the Board, or the President, or any Executive Vice-President, or any of the Senior Vice-Presidents or Vice-Presidents specially authorized so to do by the Board of Directors or by the Executive Committee, shall have power, by and with the concurrence of the Secretary or any one of the Assistant Secretaries, to appoint Resident Vice-Presidents, Assistant Vice-Presidents and Attorneys-in-Fact as the business of the Company may require, or to authorize any person or persons to execute on behalf of the Company any bonds, undertakings, recognizances, stipulations, policies, contracts, agreements, deeds, and releases and assignments of judgements, decrees, mortgages and instruments in the nature of mortgages, ... and to affix the seal of the Company thereto."

Fidelity and Deposit Company



HOME OFFICE

OF MARYLAND

Has expired But not relieved

SUBDIVISION BOND

#3069 58 08



BALTIMORE, MD. 21203

KNOW ALL MEN BY THESE PRESENTS, That we, Wilfong Construction Co., Inc. and Merrimac Corporation and M. Kathleen McKinney Stasey and Fidelity and Deposit Company of Maryland, of Baltimore, as Principal, Maryland, as Surety, are held and firmly bound unto the Hamilton County Board of Commissioners in the sum of Thirty Five Thousand Eight Hundred Ninety Three and XX/100 ) Dollars for the payment of which, well and truly to be made, we jointly and severally bind ourselves, our heirs, legatees, executors, administrators, personal representatives, successors and assigns firmly by these Sealed with our seals and dated this 30th day of November \_\_\_\_19 95 THE CONDITIONS OF THE ABOVE OBLIGATION ARE SUCH THAT: Whereas, the Hamilton County Board of Commissioners has granted Wilfong Construction Co., Inc. and Merrimac Corporation and M. Kathleen McKinney Stasey a permit to construct Erosion - Merrimac - Section II Now, if said Wilfong Construction Co., Inc. and Merrimac Corporation and M. Kathleen shall improve said \_ Merrimac Section II in accordance with specifications and regulations of the McKinney Stasey Hamilton County Board of Commissioners and comply with all of the provisions of said permit then this obligation to be void, otherwise to be and remain in full force and effect. WILFONG CONSTRUCTION CO., INC.

MERRIM CORPORATION H Kathleen McKinney Slase FIDELITY AND DEPOSIT COMPANY OF MARYLAND Kevin W. Birch Attorney-in-Fect

## Power of Attorney FIDELITY AND DEPOSIT COMPANY OF MARYLAND

HOME OFFICE, BALTIMORE, MD


And the execution of such bonds or undertakings in pursuance of these presents, shall be as binding upon said Company, as fully and amply, to all intents and purposes, as if they had been duly executed and acknowledged by the regularly elected officers of the Company at its office in Baltimore, Md., in their own proper persons. This power of attorney revokes that issued on behalf of William E. Frick, Jr., etal, dated January 4, 1994.

The said Assistant Secretary does hereby certify that the extract set forth on the reverse side hereof is a true copy of Article VI, Section 2, of the By-Laws of said Company, and is now in force.

ATTEST	FIDELITY AND DEPOSIT COM	PANY OF MARYLAND	
<u> </u>	Assistant Secretary	Vice-President	
STATE OF MARYLAND COUNTY OF BALTIMORE	SS:	, , ,	

On this <u>27th</u> day of <u>June</u>, A.D. 1995, before the subscriber, a Notary Public of the State of Maryland, duly commissioned and qualified, came C. M. PECOT, JR., Vice-President and C. W. ROBBINS, Assistant Secretary of the FIDELITY AND DEPOSIT COMPANY OF MARYLAND, to me personally known to be the individuals and officers described in and who executed the preceding instrument, and they each acknowledged the execution of the same, and being by me duly sworn, severally and each for himself deposeth and saith, that they are the said officers of the Company aforesaid, and that the seal affixed to the preceding instrument is the Corporate Seal of said Company, and that the said Corporate Seal and their signatures as such officers were duly affixed and subscribed to the said instrument by the authority and direction of the said Corporation.

IN TESTIMONY WHEREOF, I have hereunto set my hand and affixed my Official Seal the day and year first above written.



22 Hamilto Assistant Secretary

#### CERTIFICATE

I, the undersigned, Assistant Secretary of the FIDELITY AND DEPOSIT COMPANY OF MARYLAND, do hereby certify that the original Power of Attorney of which the foregoing is a full, true and correct copy, is in full force and effect on the date of this certificate; and I do further certify that the Vice-President who executed the said Power of Attorney was one of the additional Vice-Presidents specially authorized by the Board of Directors to appoint any Attorney-in-Fact as provided in Article VI, Section 2, of the By-Laws of the FIDELITY AND DEPOSIT COMPANY OF MARYLAND.

This Certificate may be signed by facsimile under and by authority of the following resolution of the Board of Directors of the FIDELITY AND DEPOSIT COMPANY OF MARYLAND at a meeting duly called and held on the 16th day of July, 1969.

RESOLVED: "That the facsimile or mechanically reproduced signature of any Assistant Secretary of the Company, whether made heretofore or hereafter, wherever appearing upon a certified copy of any power of attorney issued by the Company, shall be valid and binding upon the Company with the same force and effect as though manually affixed."

IN TESTIMONY WHEREOF, I have hereunto subscribed my name and affixed the corporate seal of the said Company, this <u>30th</u> day of <u>November</u>, 19.95

L1428c-044

## EXTRACT FROM BY-LAWS OF FIDELITY AND DEPOSIT COMPANY OF MARYLAND

"Article VI, Section 2. The Chairman of the Board, or the President, or any Executive Vice-President, or any of the Senior Vice-Presidents or Vice-Presidents specially authorized so to do by the Board of Directors or by the Executive Committee, shall have power, by and with the concurrence of the Secretary or any one of the Assistant Secretaries, to appoint Resident Vice-Presidents, Assistant Vice-Presidents and Attorneys-in-Fact as the business of the Company may require, or to authorize any person or persons to execute on behalf of the Company any bonds, undertakings, recognizances, stipulations, policies, contracts, agreements, deeds, and releases and assignments of judgements, decrees, mortgages and instruments in the nature of mortgages,... and to affix the seal of the Company thereto."



3020 North Post Road Indianapolis, Indiana 46226-0068 317-898-8282 317-899-8010 Fax Engineering Surveying GIS • LIS Geology

## CERTIFICATE OF COMPLETION AND COMPLIANCE

## TO: HAMILTON COUNTY SURVEYOR

RE: MERRIMAC SECTION 2

I hereby certify that:

- 1). I am a Registered Professional Engineer in the State of Indiana,
- 2). I am familiar with the plans and specifications for the above referenced subdivision,
- 3.) I have personally observed and supervised the completion of the Drainage Facilities for the above referenced subdivision, and
- 4.) To the best of my knowledge, information and belief, the Drainage Facilities within the subdivision has been installed and completed in conformity with all plans and specifications.

Date: <u>10/2/96</u> Signature:

Typed or Printed Name: Richard A. Henderson


Business Address:Schneider Engineering Corp.3020 North Post Road, Indianapolis, IN 46226

Telephone: <u>898-8282</u>

SEAL

A. HENO A. HENO BOISTERED NO 900081 STATE OF MOLAND ON SALE Indiana Registration Number

900081



To: Hamilton County Drainage Board

January 7, 1997

Re: Merrimac Drain - Sec. 2 Arm

Attached are as-builts, certificate of completion & compliance, and other information for Merrimac Sec. 2. An inspection of the drainage facilities for this section has been made and the facilities were found to be complete and acceptable.

During construction, changes were made to the drain which will alter the plans submitted with my report for this drain dated August 26, 1996. The changes are as follows: Structure 128-127 12" RCP shortened from 45' feet to 41" feet. Structure 126-125 12" RCP shortened from 120' feet to 118' feet. Structure 124-123 15" RCP shortened from 28' feet to 27' feet. Structure 122-119 30" RCP lengthened from 150' feet to 153' feet. Structure 119-120 12" RCP shortened from 100' feet to 99' feet. Structure 130-129 15" RCP lengthened from 20' feet to 21' feet. Structure 139-134 12" RCP shortened from 195' feet to 189' feet. Structure 133-132 18" RCP lengthened from 20' feet to 21' feet. Structure 129-122 24" RCP was incorrectley reported at 320' feet. The correct length is 230' feet. Structure 132-135 15" RCP was lengthened from 120' feet to 123' feet. Structure 135-136 12" RCP was lengthened from 192' feet to 196' feet. Structure EX-101 36" RCP was lengthened from 152' feet to 155' feet. Structure 101-102 36" RCP was shortened from 180' feet to 179' feet. Structure 102-103 12" RCP was shortened from 110' feet to 107' feet. Structure EX-140 15" RCP was shortened from 161' feet to 160' feet. Structure 141-142 12" RCP was shortened from 85' feet to 37' feet, Structure 112-118 12" RCP was shortened from 105' feet to 99' feet. Structure 135-137 12" RCP was shortened from 235' feet to 232' feet. Structure 137-138 12" RCP was shortened from 120' feet to 116' feet. Structure 116-114 15" RCP was lengthened from 70' feet to 71' feet. Structure 108-102 30" RCP was lengthened from 161' feet to 150' feet.

Structure 102-104 18" RCP was lengthened from 161' feet to 163' feet. Structure 104-106 12" RCP was shortened from 70' feet to 69' feet.

The length of the drain due to the changes described above is now 12,657 feet.

The non-enforcement was approved by the Board at its meeting on June 3, 1996 and recorded under instrument # 9609641978.

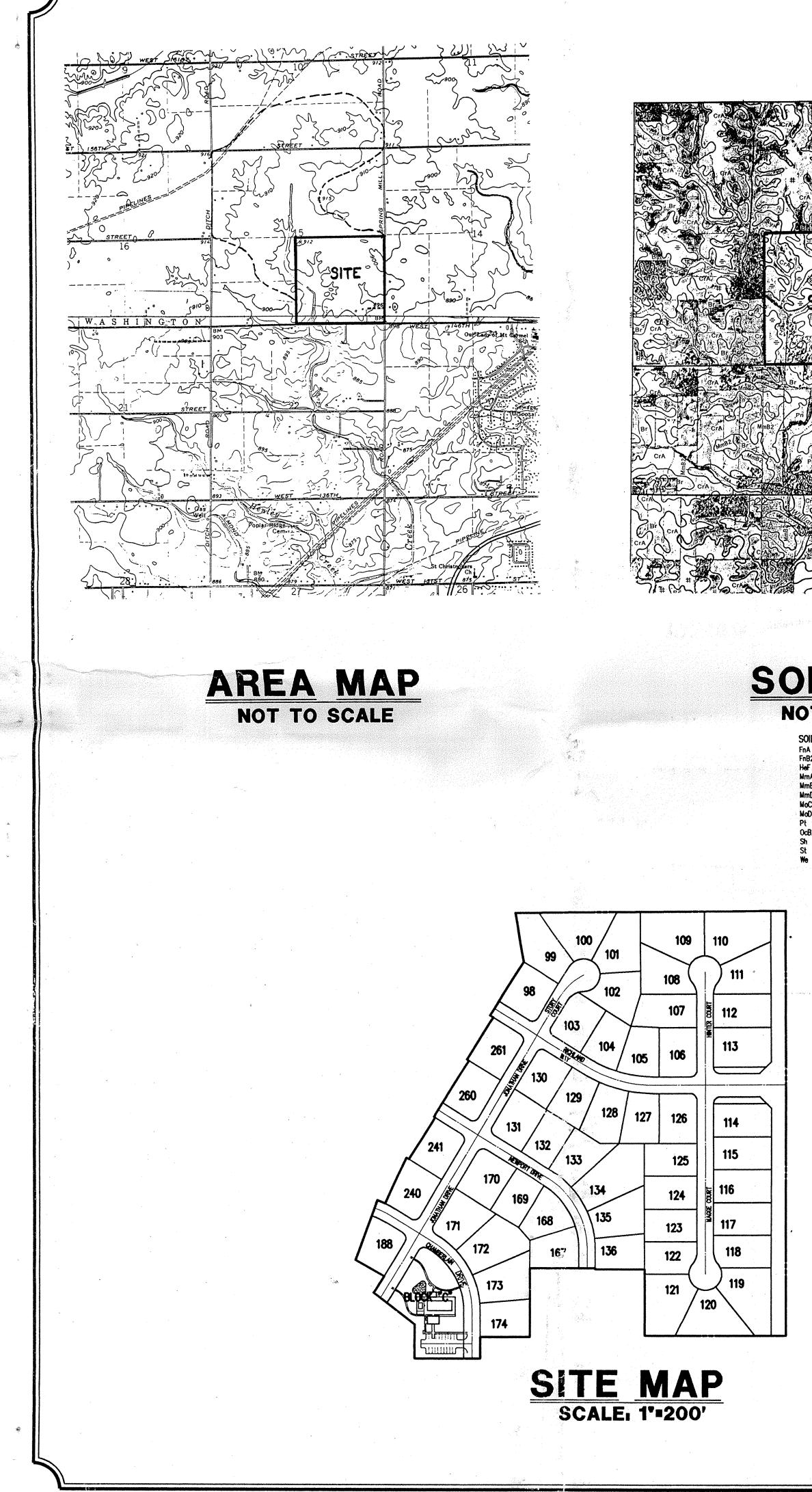
The bond or letter of credit from Fidelity and Deposit Company, number 30695807 form Storm Sewer and Sub Surface drainage, and 30695808 for eroison control, dated November 30, 1995, in the amount of \$176,564.00 and \$35,893.00, has expired.

I recommend the Board approve the drains construction as complete and acceptable.

Sincerely,

Kenton C. Ward, Hamilton County Surveyor

KCW/slm



# (CONSTRUCTION PLANS)

# MERRIMAC SECTION 2

# WESTFIELD, INDIANA WASHINGTON TOWNSHIP HAMILTON COUNTY, INDIANA **DEVELOPER:**

MERRIMAC CORP. 254 EAST CARMEL DRIVE CARMEL, INDIANA 46032 [317] 844-5111

# Engineer:

# **3020 NORTH POST ROAD** INDIANAPOLIS, INDIANA 46226


	INDEX
SHEET No.	DESCRIPTION
S-1	TITLE SHEET
S-2-3	DEVELOPMENT PLAN
S-4-5	EROSION CONTROL PLAN
S-6	ENTRANCE PLAN
S-7-10	STREET PLANS
S-11	CUL-DE-SAC & INTERSECTION DETAILS
S-12-16	SANITARY SEWER PLANS
S-17-20	STORM SEWER PLANS
S-21-21A	WATER DISTRIBUTION SYSTEM
S-22	WATER DISTRIBUTION DETAILS & SPECS.
S-23-24	GENERAL DETAILS
S-25	SPECIFICATIONS
S-26	COMMUNITY CENTER
L101-102	LANDSCAPING PLANS

3-23-24	<u>IGENERA</u>
S-25	SPECIFI
S-26	COMMU
L101-102	LANDSC

# SOILS MAP NOT TO SCALE

soils legend: FnA Fox Loom, 0-2% slopes HeF Hennepin loam, 18 to 50% slopes MmA Miami silt loam, 0-2% slopes MmB2 Miami silt loam, 2-6% slopes, eroded ilt loom, 12—18% slopes, eroded Mami clay loam, 6—12% slopes, severely eroded Mami clay loam, 12—18% slopes OcB2 Ockley silt loarn, 2-6% slopes, eroded Shools silt loam Sleeth loam

We Westland silty clay loam



CHECKED BY: \_\_\_\_\_

This information was gethered for input inter the state of their by state gradiental In armation Systems of Statutinent is considered an of-stat record of the GIS. Entry Date: 2-10-04

Entered by: \_\_\_\_\_\_\_

DATE CHECKED:

# SEC. 15-18N-3E

# SCHNEIDER ENGINEERING CORP.

# Schneider Engineering Corporation

Engineering FILED 3020 North Post Road Surveying Indianapolis, Indiana OCT 04 1996 46226-0068 OFFICE OF HAMILTON COUNTY SURVEYOR Geology 317-898-8282 317-899-8010 Fax A Partnered Entity with Bohlen, Meyer, Gibson & Associates, Incorporated

CERTIFIED BY: RICHARD HENDERSON

 $\mathbf{C}$ 2 WER 2 4 Ш S 2  $\bigcirc$ ORM 2 S 5 


SHEET

OF

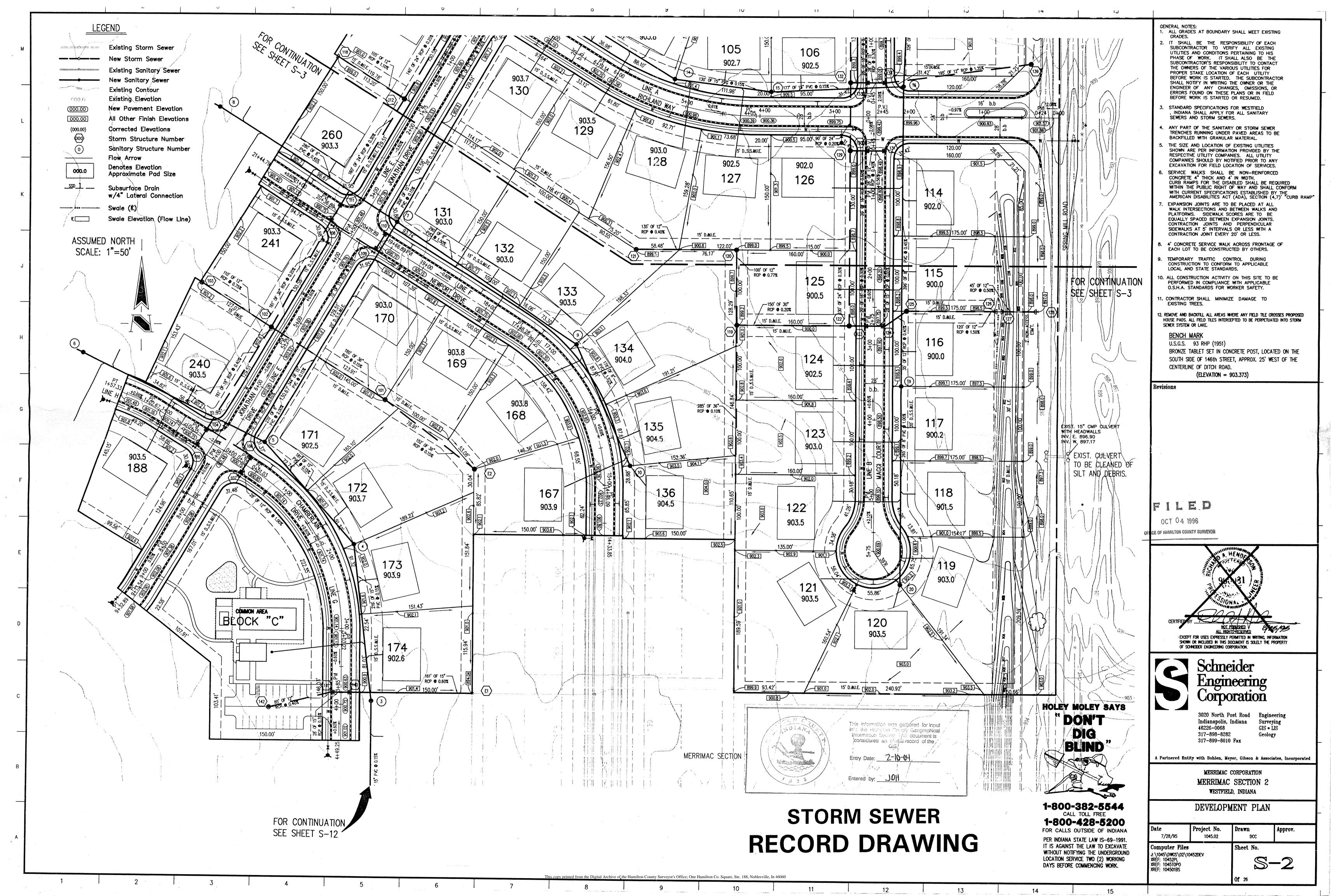
26

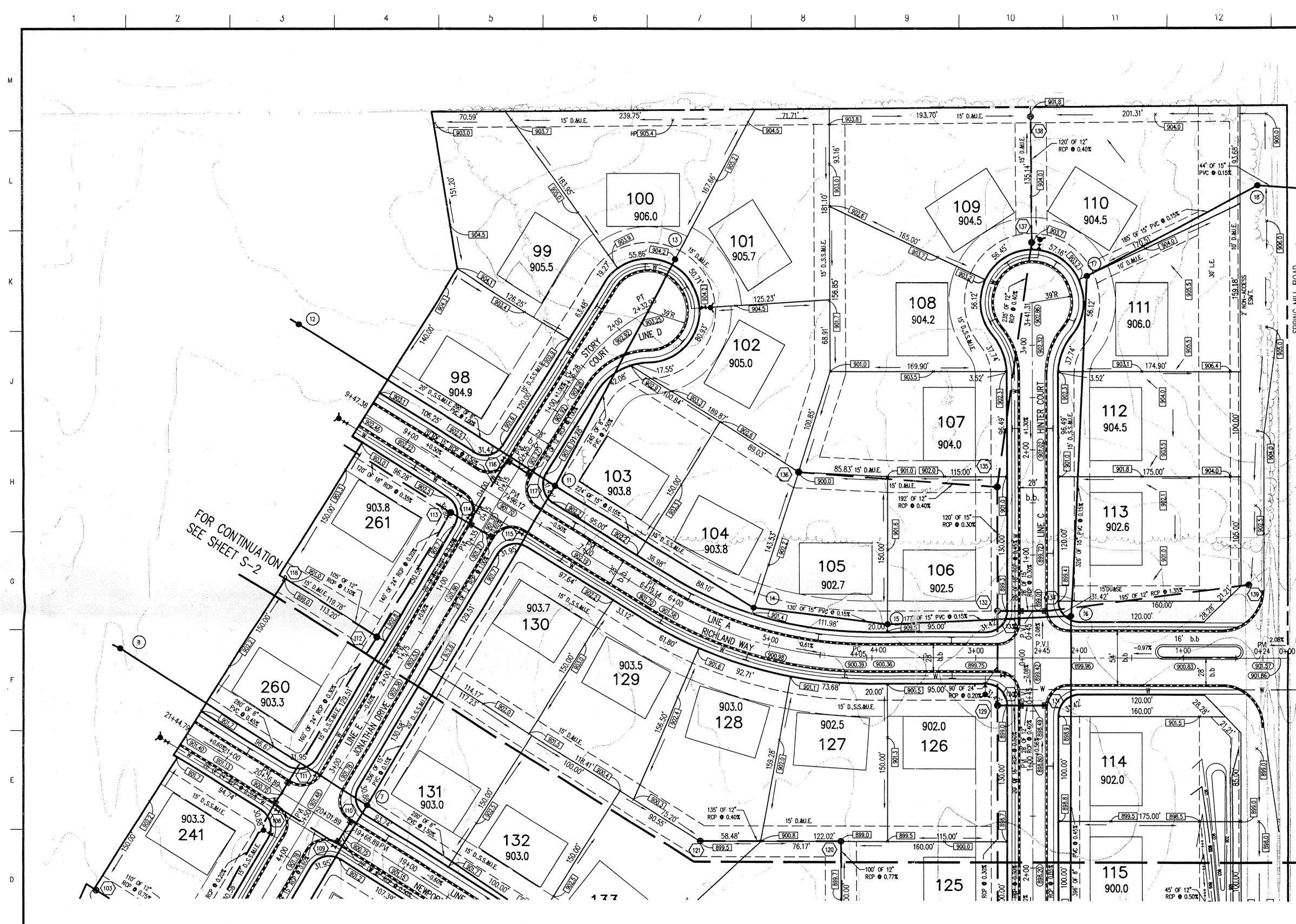
SEP | | 1996 SCHNEIDER ENGINEERING CORP.

PRINTED



(JOB No. 1045.02





## 

STR #	STA BASELINE	OFFSET LT/RT	TYPE	TC	INVERTS
142	4+04,25 "G"	96.61 RT	PAVED AREA	900.30	897.74 (E)
141	3+85.00 'G'	14.00 RT	CURB INLET	900.63	897.40 (W), 897.25 (E)
140	3+85.00 'G'	14.00 LT	CURB DILET	900.63	897.15 (E & W)
139	0+70.86 °C°	207.38 RT	BEEHIVE	901.00	898.44 (V)
138	5+17.55 °C*	124 LT	BEEHIVE	901.80	199.30 (S <sup>1</sup>
137	3+97.55 °C*	0.40 LT	MANHOLE	903.60	sources a state of the state of
136	1+78.95 °C*	225.74 LT	BEEHIVE	900. 0	897.00 (51
135	1+65.00 "C"	3425 LT	HANHELEN	90 a	892 28 ( , 897.88 (N), 896.23 (W
134	0+45.00 °C°	14.00 RT	CUENDLET	899.01	8 5. 1 (V), 895.79 (E)
133	0+45.00 °C*	14.00 LT	THE BALL	899.0	895,21 (W), 895,46 (E)
132	0+45.00 °C*	34.00 LT	MANHELE	899.50	894.87 (S), 895.12 (E), 895.62 (N
131	0+45.00 °B*	1000 LT	CURE DUTT	399,49	895.56 (W)
130	0+45.00 "B"	DOD RT		898.49	895.45 (E), 895.20 (W)
129	0+45.00 'B' '	34.00 RT	AMALE	899.00	894.69 (S & N), 895.10 (E)
128	2+55.00 'B	214.98-11	END SECTION		897.00
127	2+55.00 'B' 🏲	165 H .T	END SECTION		896.78
126	2+55.00 'B'	16278 LT	END SECTION		896.50
125	2+55.00	42.72 LT	HANHOLE	898.50	894.70 (E & SW)
124	2+75.00	14.00 LT	CURB INLET	897.75	894.55 (NE), 894.30 (W)
123 ·	2+75.00 'B'	14.00 RT	CURB INLET	897.75	894.20 (E), 894.06 (W)
122	2+75.00 <b>*B*</b>	34.00 RT	MANHOLE	898.20	894.00 (E & N), 893.75 (W)
121	1+75.00 <b>*</b> B*	320.00 RT	BEEHIVE	899.50	896.51 (E)
120	1+75.00 "B"	185.00 RT	BEEHIVE	899.00	895.97 (W & S)

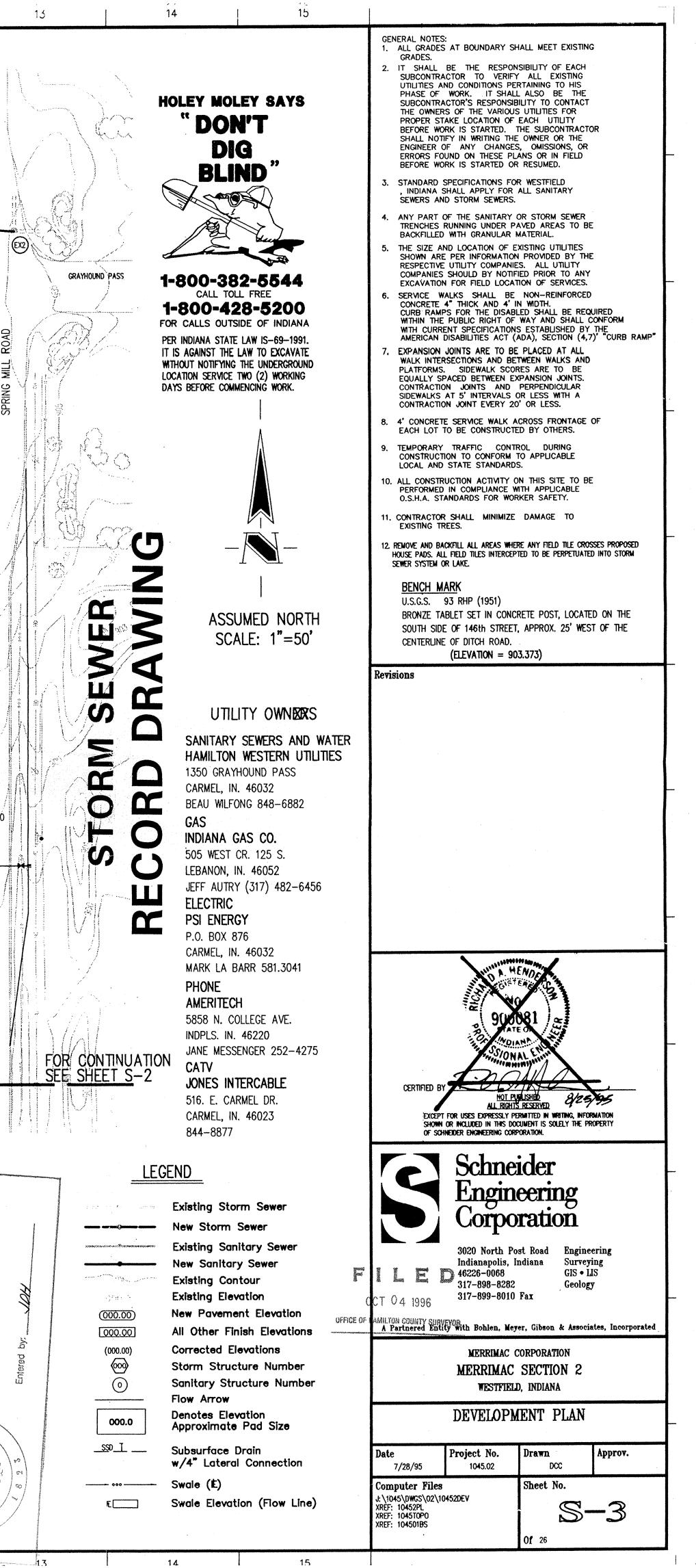
# 

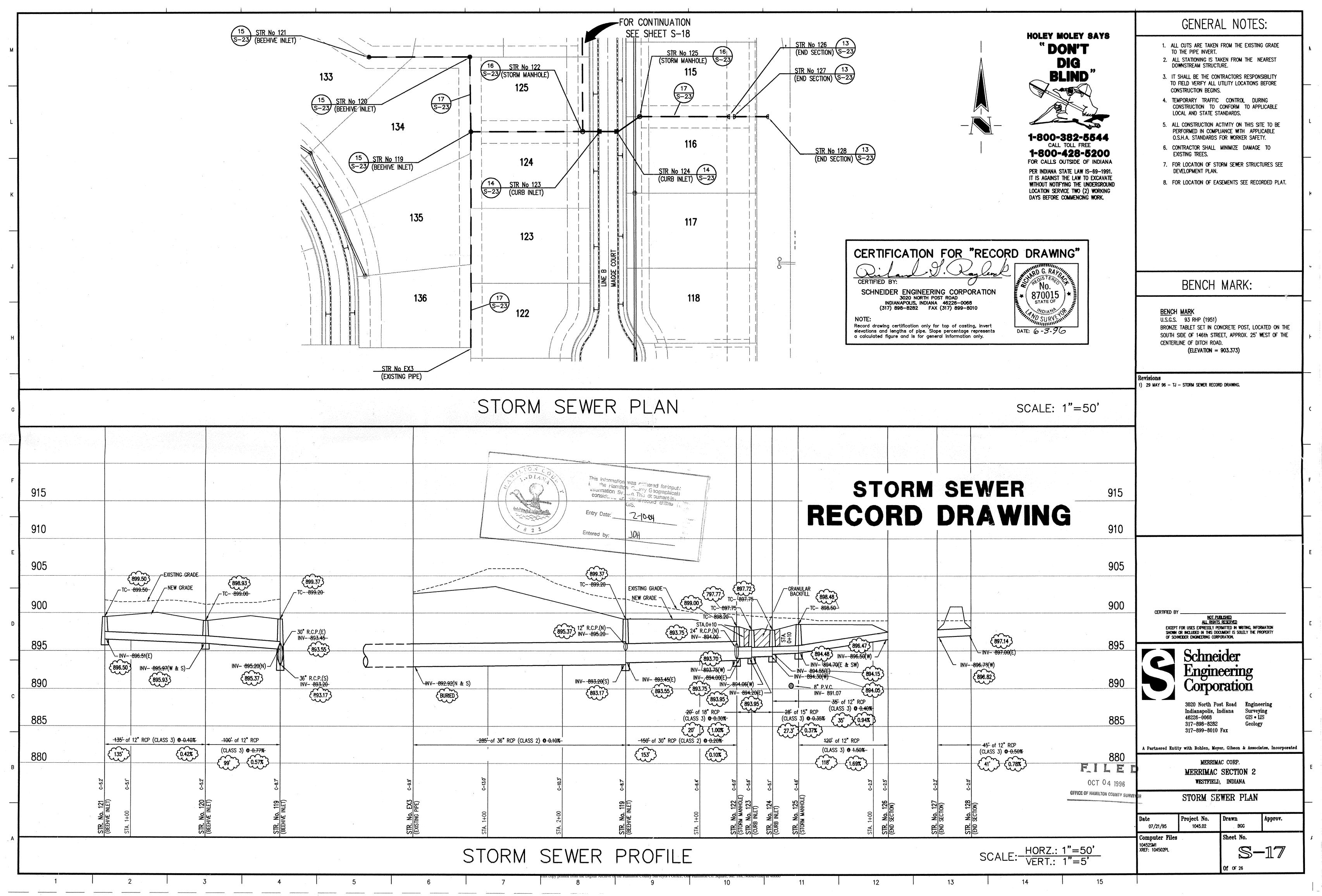
			······	·							
STR #	STA BASELINE	OFFSET LT/RT	TYPE	TC	INVERTS	STR	STA BASELINE	OFFSET LT/RT	TYPE	TC	INVERTS
18	2+75.00 'B'	185.00 RT	BEEHIVE	899.20	895.20 (N), 893.45 (E), 893.20 (S)	1			MANHOLE	899.00	885.81 (NE & S)
118	1+71.34 °E'	138.94 RT	END SECTION		899.00	2			NANHOLE	899.50	895.98 (N & SW)
117	0+35.00 'D'	14.00 RT	CURB INLET	901.27	898.55 (NW)	3	3+95.12 '6'	40.00 LT	NANHOLE	901.10	886.60 (N & S)
116	0+35.00 10	14.00 LT	CURB INLET	901.27	898.27 (SE), 898.02 (SW)	4	1+99.72 '6'	40.00 LT	NANHOLE	902.20	887.01 (NW), 886.91 (S)
115	0+35.00 °E*	14.00 LT	CURB INLET	901.27	898.20 (NV)	5	0+39.40 "H"	39.63 LT	NANHOLE	901.80	887,28 (SE), 887.38 (NE), 88.78 (NV)
114	0+35.00 'E'	14.00 RT	CURB INLET	901.27	897.67 WD) 897. 2 (SE), 897.42 (NW)	6	2+24.81 "H"	24.37 RT	NANHELE	902.40	894.18 (SE)
<u>n</u> 3	0+35.00 'E'	34.00 RT	NANHOLE	902.00	8 1, 19 5°, 097.34 (SEA 19)	7	19+62.28 'F'	33.47 RT	NANHOLE	901.80	888.15 (NW 1987 0) N & SW), 888.44 (SE)
112	1+75.00 'E'	34.00 RT	NANHOLE	902.00	8 5.81 (NE & SV) 597.8 (NE)	8	22+42.28 F	33.47 RT	NANHOLE	902.40	0.9.1 (SE 889.51 (NV)
111	20+36.89 °F°	14.00 RT	CURB INCOM	00.7	896.33 (NO. 6. 512)	9	16+80.99 "F"	35.36 RT	NANHOLE	913	85.75 (NW), 892.85 (E)
110	19+66.89 <b>*</b> F*	14.00 RT	CU. 🗈 E	9.0.75	89994 447	10	15+22.34 'F'	35.16 RT	HWHEL		895.55 (NVI
109	19+66.89 <b>*</b> F*	14.00 L.T	BURNLET	900.75	897.9 (LE), 897.65 (NW)	11	7+58.03 'A'	39.30 RT	WHAT D	02.00	BORD3 (SE), 8 0. B (NE), 888.93 (NW), 888.43 (SW)
108	20+36.89 <b>"</b> F"	is and the	CURB INLET	975	897.23 (SE), 895.98 (SW), 896.23 (NE)	12	10+48.03 'A'	39.30 RE	WWHELE	902,20	891 3 (SE), 891.93 (NW)
107	0+35.00 °G*	100 F	CURD-INL.	00	898.00 (NE)	13	2+88.20 °D*	a.d	MANHOLE		76.30 (SW)
106	0+35.00 °G*	14.00 LT	CLB IN ET	900.75	897.72(NW & SW)	14	5+25.60 'A'	30.84 RT		91.5	888.87 (E & NW)
105	0+35.00 "H"	14.00 LT	RB INLET	900.75	897.60 (NE)	15	3+85.00 'A'	32.15 RT		900.60	889.06 (E & W)
104	0+35.00 "H"	T OLDT	CURB INLET	900.75	897.32 (SW), 897.30 (SE), 896.80 (NE)	16	0+40.11 °C*		NANHOLE	899.70	
103	5+25.00 'E'		BEEHIVE	901.20	898.23 (SE)	10	3+65.73 °C*		NANHOLE	903.30	889.72 (S), 889.42 (N), 889.32 (W) 890.00 (NE), 899.90 (S)
102	5+25.00 'E'	31.07 RT	MANHOLE	902.90	897.41 (NW), 896.16 (SW), 895.66 (NE), 895.41(S)	18	4+5128 *C*	ZIETOZ RT	NANHOLE	906.00	890.28 (E & SW)
101	5+25.00 'E'	148.87 LT	BEEHIVE	901.00	895.14 (NW & SE)	19	3+55.00 'B'	35.81 LT	NANHOLE	898.70	891.60 (S), 891.50 (N)
E3					892.92	20	6+20.45 'B'	35.81 LT	NANHOLE	901.60	894.25 (N)
E2			BEEHIVE	902.00	894.91 (S & NW)	EI			MANHOLE	897.50	885.60 (N), 855.49(W), 885.99(E)
EI			BEEHIVE	899.16	894.04 (N & S), 896.18 (W)	ES			NANHOLE		
								ton County Surveyor's Office		906.00	890.35(W), 890.53(N), 890.59(E)

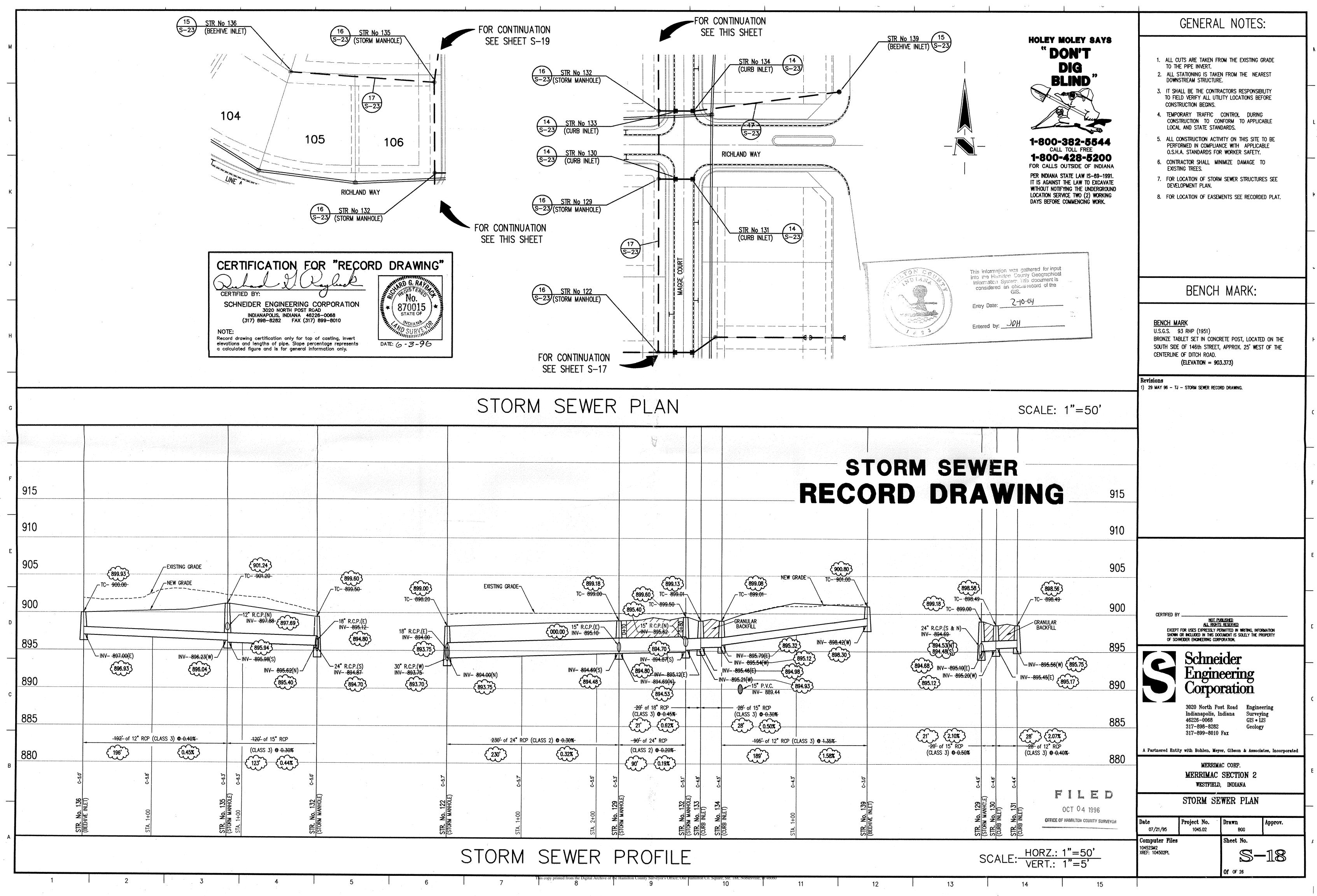


12

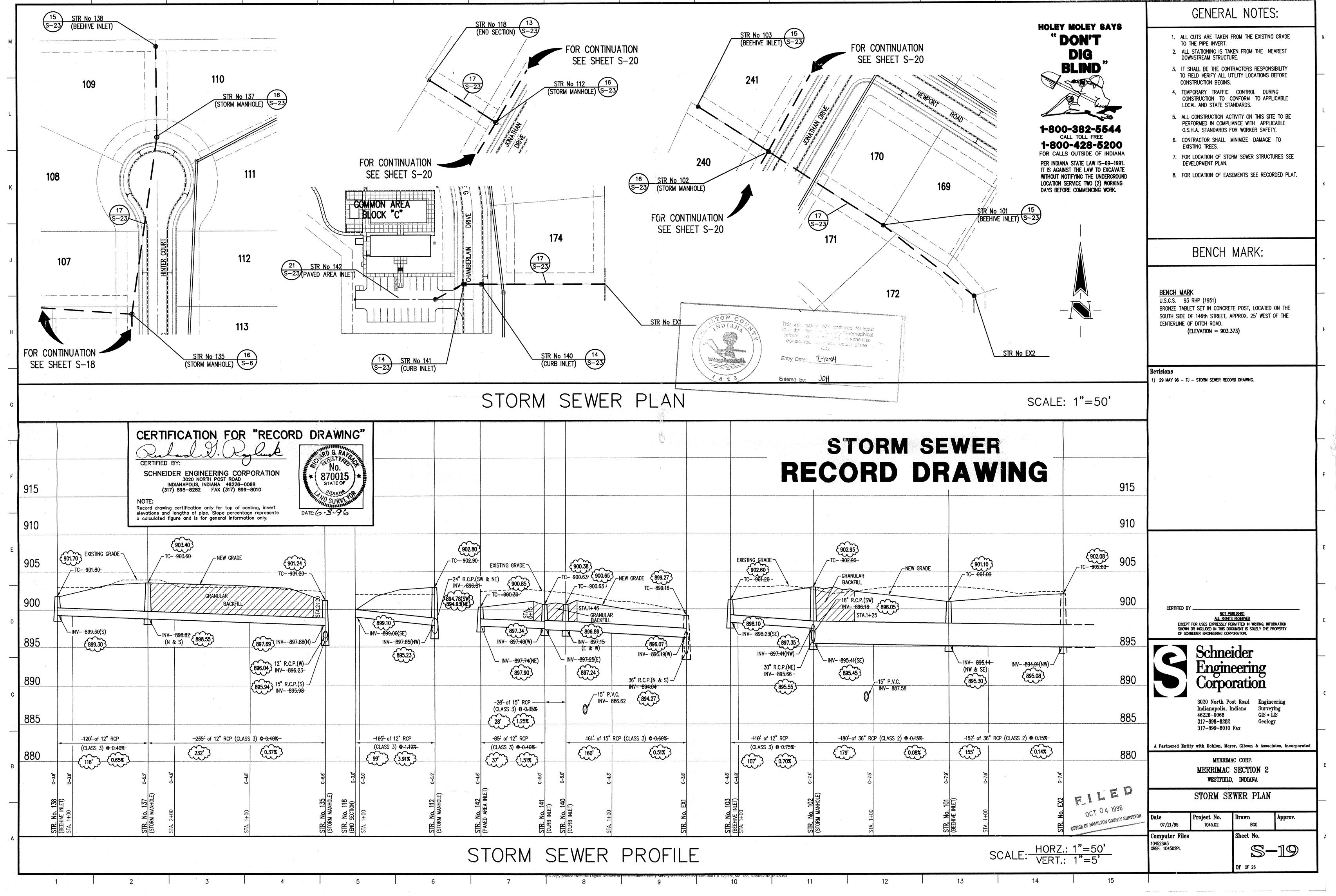
**SANITARY SEWER TABLE** 

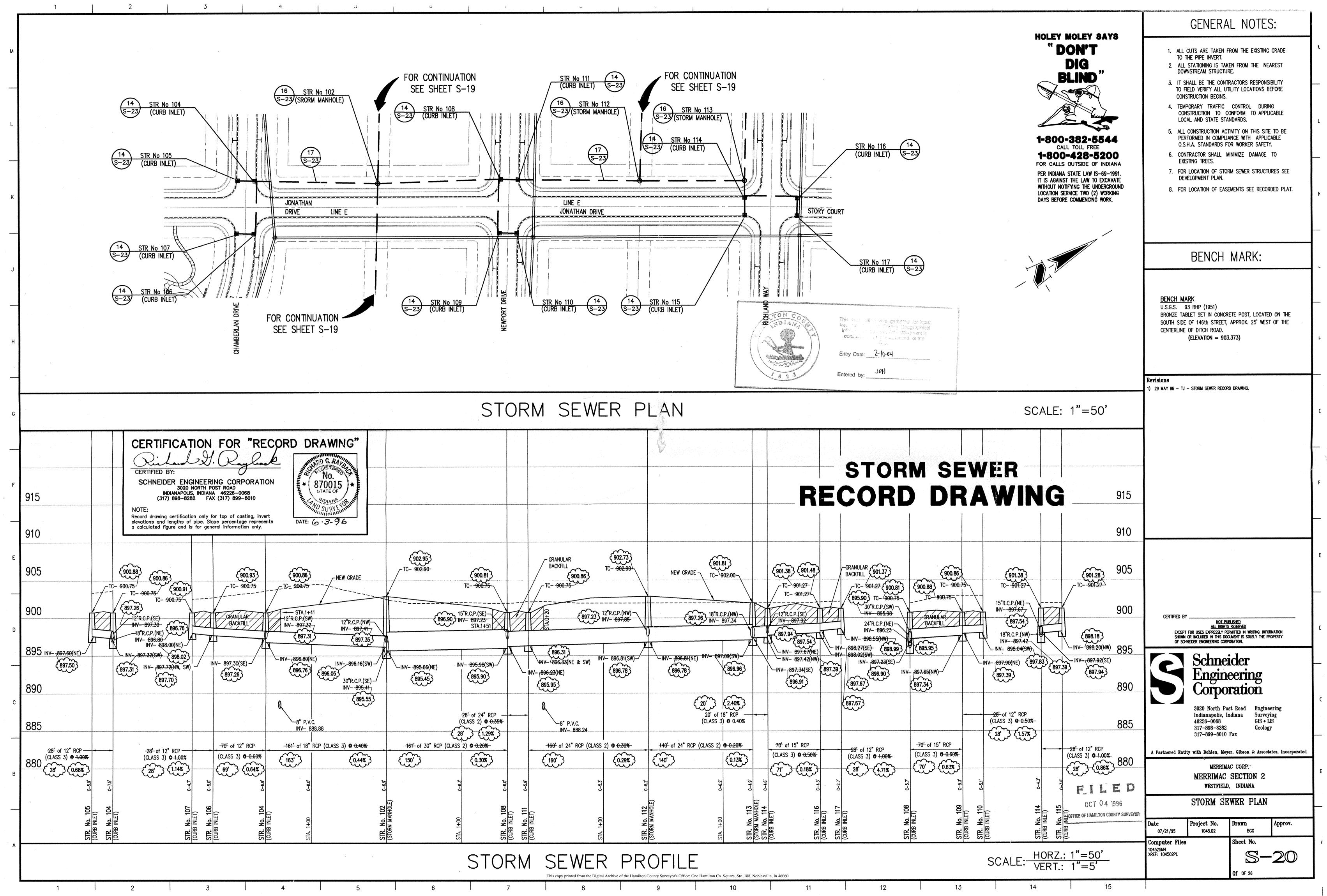






			· · · · · · · · · · · · · · · · · · ·									
		This copy printed	from the Digital Arc	hive of the Hamilton	n County Surveyor's Offi	ce; One Hamilton	Co. Square, Ste. 188, Noble	esville, in 46060				
	7		່ຂັ		Í () Í		10		44	1	10	
1	/	1	0	1	9	1	10	1	11	1	IZ	1
											-e	
							-					





4---CERTIFICATION FOR "RECORD DRAWING" HARD G. RALDING D. Kuyleast Xul CERTIFIED BY: \* 870015 STATE OF SCHNEIDER ENGINEERING CORPORATION 3020 NORTH POST ROAD INDIANAPOLIS, INDIANA 46226-0068 (317) 898-8282 FAX (317) 899-8010 NOTE: Record drawing certification for sub—surface drain lateral marker location only. DATE: 261 • (8) 260 131 241 170 240 The C 171 105 188 172 10 14 173 新の 67' COMMON AREA BLOCK "C" 174 140 (142 2 3 1 4

