

Kenton C. Ward, CFM Surveyor of Hamilton County Phone (317) 776-8495 Fax (317) 776-9628 Suite 188 One Hamilton County Square Noblesville, Indiana 46060-2230

September 6, 2017

To: Hamilton County Drainage Board

Re: Mud Creek – Sand Creek Drainage Area, Frank Keiser Arm, Cyntheanne Road Bridge 306 Project Reconstruction

Attached are petition and plans for the proposed reconstruction of the Mud Creek – Sand Creek Drainage Area, Frank Keiser Arm. This project is to be paid for by the Hamilton County Highway Department. The proposal is to reconstruct the existing tile drain currently in the Cyntheanne Road right-of-way owned by Hamilton County per the 'Replacement Plan for Small Structure No. 23034 (Bridge No. 306) Cyntheanne Road Over Frank Keiser Drain' project plans by Lochmueller Group, Project No. PB-14-0004, revision date 8/21/2017.

Per the plans, the upstream end of this reconstruction will begin at a proposed manhole (Str. 19) near the east right-of-way line of Cyntheanne Road, and replace 180' feet of tile to a proposed manhole (Str. 17) near the west right-of-way line. This is approximately equivalent to existing stations 140+24 to 142+04 on the existing drain.

This reconstruction will consist of the following:

180' of 30" RCP

The new drain involves the following structures: 17, 19

The newly installed drain will have a length of 180'.

Regarding the existing drain, this project will replace 180'of existing tile. This proposal will maintain the current footage of the drain's total length.

The project will also replace another existing tile between proposed Strs. 18 and 16. The existing tile is not maintained as part of the regulated drain. The existing tile was a previously vacated tile that continues to drain under Cyntheanne Road. The new pipe will be located approximately 12 feet from the regulated drain and will run parallel to the drain.

The project also involves installing a bridge north of the regulated drain and installing a 60" culvert. These improvements are not part of the regulated drain.

The Frank Keiser Drain was reconstructed 1949 per Viewer's Report dated August 19, 1949. The drain is currently on a maintenance program which was approved at hearing on January 15, 1979. See Minutes Book 1, Page 287. On January 7, 1980, the original tile was confirmed abandoned as recorded in Drainage Board Minutes Book 1, page 332. The Frank Keiser Drain was made an arm to the Mud Creek – Sand Creek Drainage Area on January 22, 2007 as recorded in Minutes Book 10, Pages 56 - 59.

The cost of the project is to be paid by Hamilton County Highway Department. The petitioner has not submitted surety for the proposed drain reconstruction, as this requirement has been waived for the Hamilton County Highway Department.

The new drain will be installed within existing regulated drain easement within road right-of-way. Therefore, no additional easement is required.

This project satisfies the requirements set forth in IC-36-9-27-52.5. Therefore, a hearing without public notice is required.

Sincerely

Kenton C. Ward Hamilton County Surveyor

KCW/stc



HAMILTON COUNTY

— INDIANA –

HIGHWAY DEPARTMENT

Bradley Davis, P.E. - Director Joel Thurman, P.E. - Acting County Engineer Bob Davis - Superintendent

September 5, 2017

Kenton C Ward Hamilton County Surveyor Office 1 Hamilton County Square, Suite 188 Noblesville, Indiana 46060

RE: Petition to Reconstruct Field Tile & Construct Mitigation Site Small Structure # 23034 (Bridge #306) Cyntheanne Road / Frank Keiser Drain Wayne Township Hamilton County, Indiana PB-14-0004 FILED

SEP 0 8 2017

OFFICE OF HAMILTON COUNTY SURVEYOR

Mr. Ward:

County Surveyor's Office has requested reconstruction of Frank Keiser Drain Field Tile as part of small structure # 23034 replacement project. Reconstruction of the field tile will involve replacing two 27 inch field tile with two 30-inch reinforced concrete pipe within the newly acquired county right-of-way. This will also include installing two inlet structures upstream and two inlet structures downstream on both field tiles.

County Highway will also mitigate wetland from SS # 23034 project to County owned parcel located on the Southeast corner of 106th Street and Cumberland Road intersection. Mitigation will involve constructing POD A, B, open Water (2/MD3), and plantation of various vegetation as indicated on the mitigation plan. Mitigation plan shall accommodates HCSO master site plan.

Therefore, County Highway is requesting HCSO/Drainage Board to initiate the reconstruction petition for Frank Keiser Drain and authorize County Highway to construct mitigation site on 106th Street and Cumberland road Intersection. If you have any questions regarding the above-mentioned project, please feel free to call. I look forward to working with you on this project.

Sincerely.

Bradley Davis

cc:

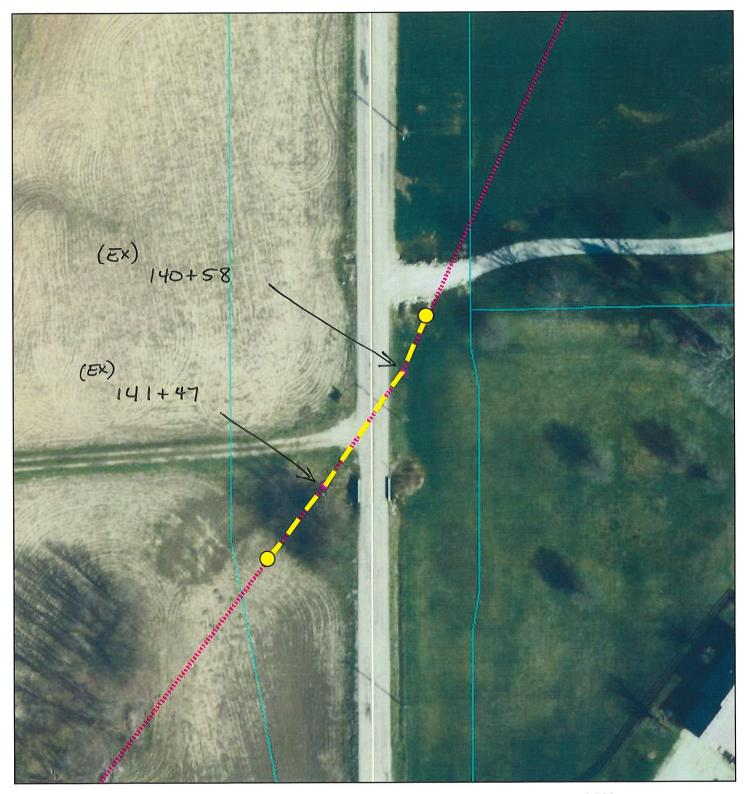
Joel Thurman Faraz Khan

FJK:fjk

G:\USERS\Small Structures\SS # 23034\PB-14-0004\HCHD\2017 -09-05 - Reconstruct HCSO Dual Field Tile.docx

1700 S. 10th St., Noblesville, IN 46060 • www.hamiltoncounty.in.gov • ph. (317) 773-7770 • fax (317) 776-9814


Frank Keiser Drain - Bridge 306 Project



September 6, 2017

- All Other Structures
- MUNICIPAL MANHOLE
 Drain Name
- ----- CLOSED DRAIN
- ---- MUNICIPAL DRAIN
- OPEN DRAIN
- SSD

- Regulated Drains Waterways
- Regulated Drains Drainage Pool
- Subdivision Drainage Structures
- ·· CLOSED DRAIN
- --- MUNICIPAL DRAIN
- OPEN DRAIN
- SSD



Basemap information here

This copy printed from Digital Archive of the Hamilton County Surveyor's Office; One Hamilton Co. Square, Ste., Noblesville, In 46060



Senton C. Wara, CFM Surveyor of Hamilton County Phone (317) 776-8495 Tax (317) 776-9628 Suite 188 One Hamilton County Square Noblesville, Indiana 46060-2230

To: Hamilton County Drainage Board

April 8, 2021

1260

Re: Mud Creek – Sand Creek D.A.: Frank Keiser Arm – Cyntheanne Rd Bridge 306 Project Recon.

Attached are as-builts and other information for Cyntheanne Rd Bridge 306 Project Recon. An inspection of the drainage facilities for this section has been made and the facilities were found to be complete and acceptable.

During construction, changes were made to the drain, which will alter the plans submitted with my report for this drain-dated September 6, 2017. The report was approved by the Board at the hearing held September 11, 2017. (See Drainage Board Minutes Book 17, Pages 471-472) The changes are as follows: the 30" RCP was shortened from 180 feet to 176 feet. The length of the drain due to the changes described above is now **176 feet**. The original 27" concrete tile was removed from Sta. 140+32 to Sta 142+02. Thus, the project added 6 feet to the overall drain length.

The work was performed within existing regulated drain easement and road right of way. The project was paid for by the Hamilton County Highway Department.

I recommend the Board approve the drain's construction as complete and acceptable.

Sincerely,

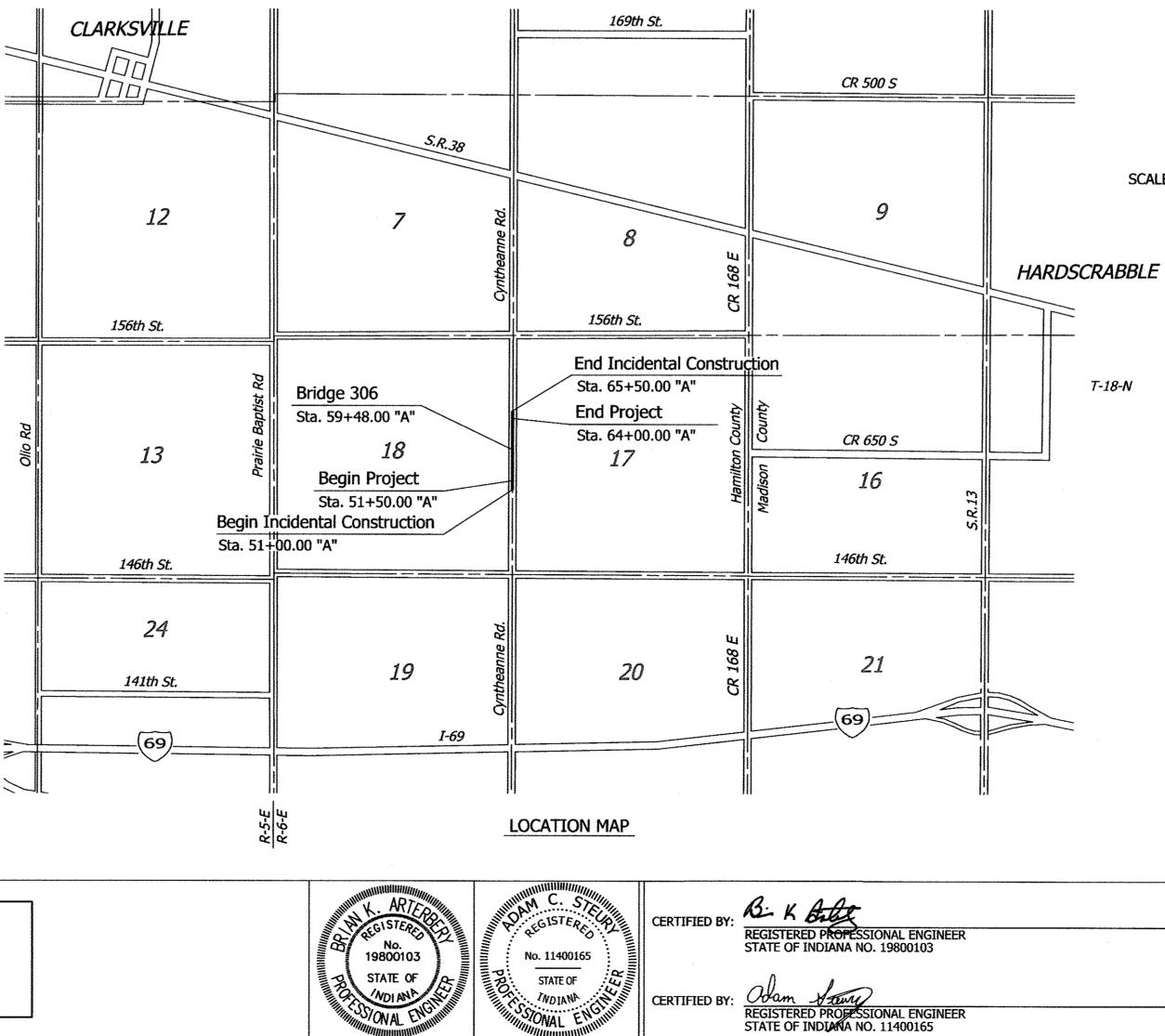
Kenton C. Ward, CFM Hamilton County Surveyor

PROJECT DESIGNATION PB-14-0004 PB-14-0004 CONTRACT BRIDGE FILE Hamilton Co. Br. 306 STRUCTURE OVER STATION TYPE SPAN AND SKEW HAMILTON CO. REINFORCED 27'-0" SPAN FRANK KEISER DRAIN 59+48.00 CONCRETE SLAB BRIDGE 25°00'00" SKEW This information was gathered for input into t County Geographic Information GIS). This document is considered a icial record of the GIS. 2021 SLM **APPROVED BY:** HAMILTON COUNTY BOARD OF COMMISSIONERS Date: May 22, 3017 President Christine Altman Vice President Steven C. Dillinger Member Robin M Mills Robin M. Mills Auditor Acting County Highway Engineer Plans Prepared By: SOIL CONSULTANTS LOCHMUELLER EARTH EXPLORATION, INC. GROUP 7770 West New York St 3502 Woodview Trace, Suite 150 Indianapolis, Indiana, 46214 Indianapolis, Indiana 46268 (317) 273-1690 Phone: 317.222.3880 Toll Free: 888.830.6977

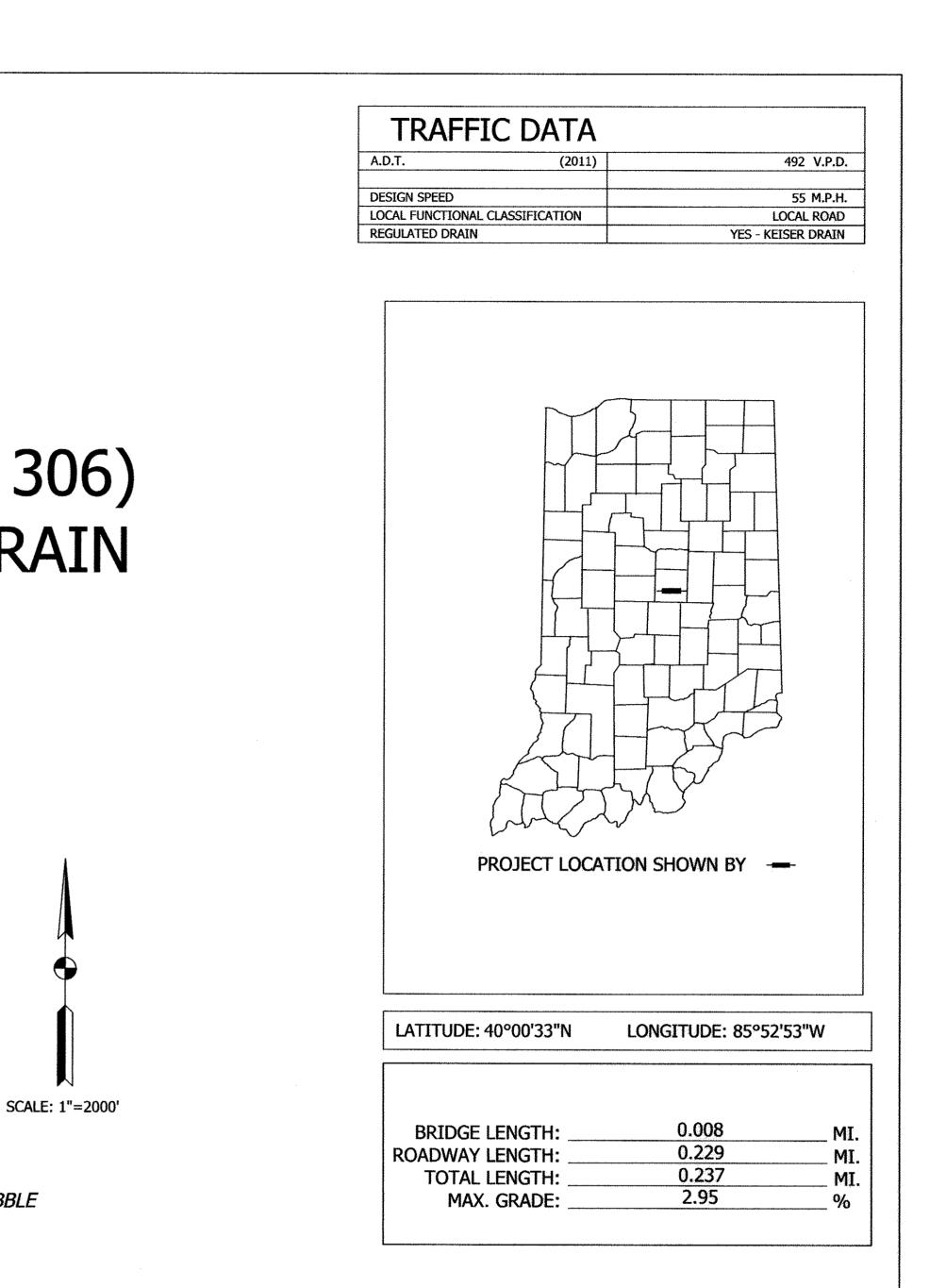
HAMILTON COUNTY HIGHWAY DEPARTMENT

REPLACEMENT PLAN FOR SMALL STRUCTURE NO. 23034 (BRIDGE NO. 306) CYNTHEANNE ROAD OVER FRANK KEISER DRAIN WAYNE TOWNSHIP PB-14-0004

REPLACEMENT OF HAMILTON COUNTY SMALL STRUCTURE NO. 23034 (BRIDGE NO. 306). CYNTHEANNE ROAD OVER FRANK KEISER DRAIN, 0.42 MILES NORTH OF 146TH STREET. LOCATED IN SECTION 17 & 18, T18N, R6E IN WAYNE TOWNSHIP, HAMILTON COUNTY, INDIANA



STONAL



GENERAL NOTES

1) Notify the Hamilton County Surveyor's Office at 317-776-8495 a minimum of 30 days prior to construction per Indiana Code. The placement of a benchmark by the Contractor will be required as a part of this project. See Section Corner Monument and Benchmark Placement Special Provision for additional information.

INDIANA DEPARTMENT OF TRANSPORTATION STANDARD SPECIFICATIONS DATED 2016 TO BE USED WITH THESE PLANS

		B	RIDGE FIL	E
May 18, 2017		HAMIL	FON CO.	BR. 306
DATE		D	ESIGNATIO	<u>ƏN</u>
		PB-14-0004		
	SURVEY BOOK	SHEETS		
May 18, 2017		1	of	39
DATE	CONTRACT	PROJECT PB-14-0004		

UTILITIES

ELECTRIC Duke Energy 100 S. Mill Creek Road Noblesville, IN 46062 Contact: Brynn Streeter (317)-703-0681 Brynn.streeter@duke-energy.com

WATER

CEG Water 2150 Dr. Martin Luther King Jr. Street Indianapolis, IN 46202 Contact: Chris Brumfield (317)-695-0978 CBrumfield@citizensenergygroup.com

COMMUNICATIONS AT&T 240 N Meridian Street Indianapolis, IN 46204 Contact: Brian Cravens (317)-796-5793 BC85@attn.com

Comcast 5330 East 65th Street Indianapolis, IN 46220 Contact: Thomas Spencer Scott Evans (317)-752-9426 6569 tspencer@telecomplacement.com sevans



REVISIONS				
SHEET NO.	DATE	REVISED		
	SHEET NO.	SHEET NO. DATE	SHEET NO. DATE REVISIONS I I REVISED I I I I I </td	

Dai

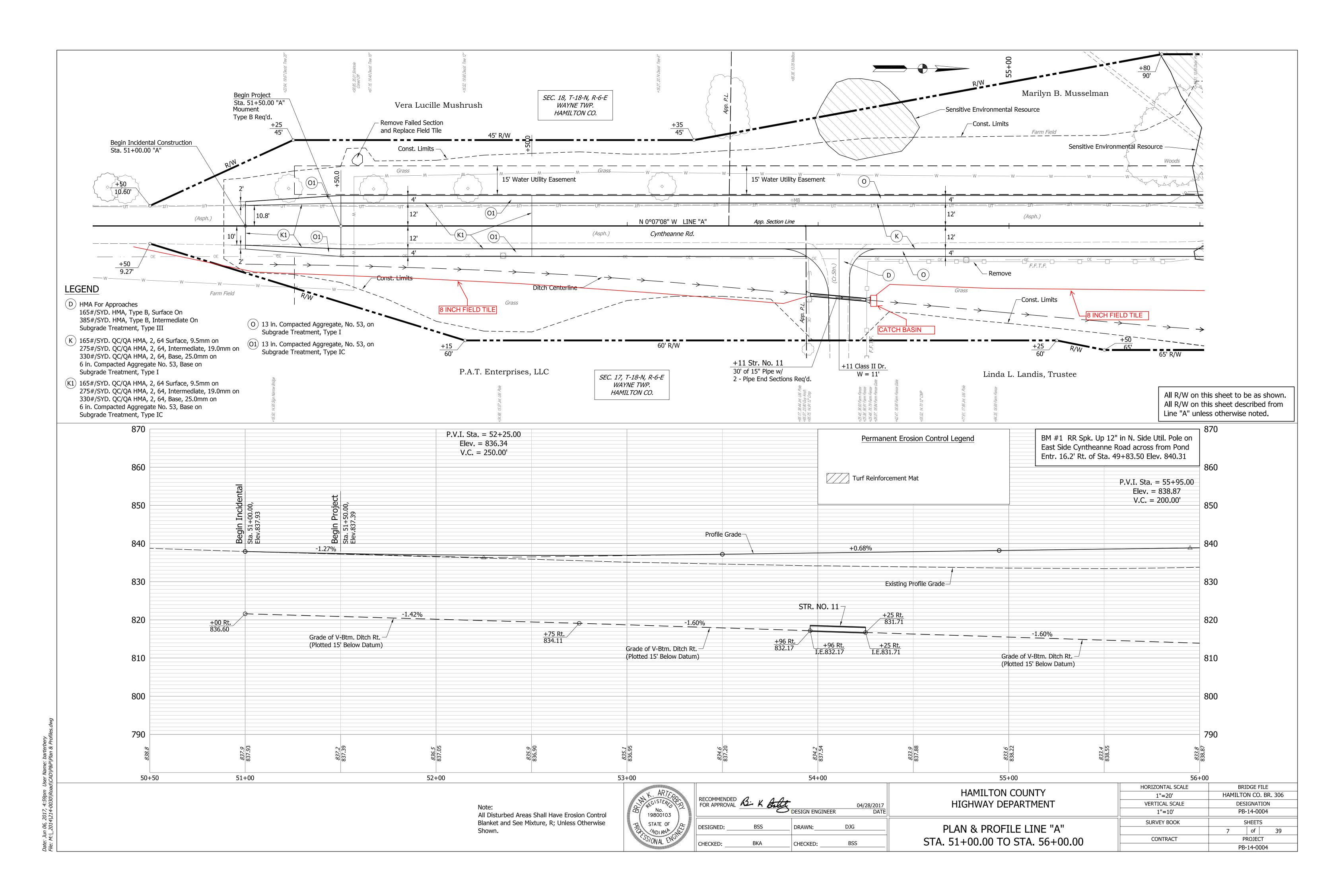
This copy printed from Digital Archive of the Hamilton County Surveyor's Office; One Hamilton Co. Square, Ste., Noblesville, In 46060



HILLING STATE OF	RECOMMENDED FOR APPROVAL	N K Bali	DESIGN ENGINEER	04/28/2017 DATE	
STATE OF	DESIGNED:	BSS	DRAWN:	DJG	
SONAL ENGLAND	CHECKED:	ВКА	CHECKED:	BSS	

SHEET NO.	DESCRIPTION
	DIVISION A - CYNTHEANNE ROAD OVER FRANK KEISER DRAI
1	TITLE SHEET
2	INDEX AND GENERAL NOTES
3	LOCATION CONTROL ROUTE SURVEY
4-5	TYPICAL CROSS SECTIONS
6	MAINTENANCE OF TRAFFIC
7-9	PLAN & PROFILE SHEETS
10-13	TEMPORARY EROSION CONTROL
14-15	PAVEMENT MARKING AND SIGNING
16	SOIL BORINGS
17-18	GENERAL PLAN
19	FOUNDATION LAYOUT
20-22	END BENT #1 & #2 CONSTRUCTION & DETAILS
23-24	SUPERSTRUCTURE DETAILS
25	SCREED DETAILS
26	R.C. BRIDGE APPROACH
27	BRIDGE SUMMARY OF QUANTITIES
28	ROAD SUMMARY
29	PAVEMENT QUANTITIES AND APPROACH TABLE
30	STRUCTURE DATA TABLE AND PIPE MATERIAL TABLE
31-39	CROSS SECTIONS
	DIVISION B - WETLAND MITIGATION
1 - 10	WETLAND MITIGATION PLANS

	HORIZONTAL SCALE	BRIDGE FILE		
HAMILTON COUNTY	N/A	HAMILTON CO. BR. 306		
HIGHWAY DEPARTMENT	VERTICAL SCALE	DESIGNATION		
	N/A	PB-14-0004		
	SURVEY BOOK	SHEETS		
INDEX AND GENERAL NOTES		2 of 39		
INDEX AND GENERAL NOTES	CONTRACT	PROJECT		
		PB-14-0004		



This copy printed from Digital Archive of the Hamilton County Surveyor's Office; One Hamilton Co. Square, Ste., Noblesville, In 46060

