Drain: MASTHEAD DRAW Drain #: 203
Improvement/Arm: MASTHEAD - SECTION IS
Operator: JOH Date: 1-364
Drain Classification: Urban/Rural Year Installed: 1987

## **GIS Drain Input Checklist**

•	Pull	Source	Documents	for	Scanning
---	------	--------	-----------	-----	----------

- Digitize & Attribute Tile Drains
- Digitize & Attribute Storm Drains
- Digitize & Attribute SSD
- Digitize & Attribute Open Ditch
- Stamp Plans
- Sum drain lengths & Validate
- Enter Improvements into Posse
- Enter Drain Age into Posse
- Sum drain length for Watershed in Posse
- Check Database entries for errors

JA Z-3

QA 2-3

GA 2-3

NA

JA 2-3

04923

JA 23

June 3-2.

JA 2-3

# Gasb 34 Footages for Historical Cost Drain Length Log

Drain-Improvement: MASTHEAO DRAIN - MASTHEAO - SECTION 15

D		Length SURVINION PROPER	Length	-ength		licable :
Orain Type:	Size:		(DB Query)	Reconcile	Price:	Cost:
550	6"	2,865'	2865	8		
SS O RCP	124	<b>2,8</b> 65' <b>8</b> 73'	873'	Ø		
	15"	90'	901	Ø		
	18"	284'	2841	Ø		
	21"	4831	483'	8		
				/		
		7.1				
				<del>                                     </del>		
				<del>                                     </del>		
						·
		15				
						<del></del>
	Sum:	4,595'	4595'	_Ø		
inal Danaut				/		
inal Report:						
Comments:						
			<u> </u>	·	· · · · · · · · · · · · · · · · · · ·	





<del>773-6110 Ext. 19</del>--776-9626

Noblesville, Ind. 46060 August 28,

108 7

TO: Hamilton County Drainage Board

RE: Masthead Drain-Section 15

FILE NOV 9 1987

Attached is a petition, non-enforcement request, plans, calculation COUNTY DRAINAGE BOARD assessment roll for the Masthead Drain-Section 15.

I have reviewed the submittals and petition and have found each to be in proper form.

I have made a personal inspection of the land described in the petition. Upon doing so, I believe that the drain is practicable; will improve the public health; benefit a public highway and be of public utility; and that the costs, damages and expenses of the proposed drain will probably be less than the benefits accuring to the owners of land likely to be benefitted. The drain will consist of the following:

6" SSD 2865ft 18" RCP 284 ft 12" RCP 496 ft 21" RCP 418 ft 15" RCP 90 ft

The total length of the drain will be 4153 feet.

I have reviewed the plans and believe the drain will benefit each lot equally. Therefore, I recommond each lot be assessed equally. I recommond a maintenance assessment of \$20.00 per lot, \$2.00 per acre for roadways, with a \$6.00 minimum. With this assessment the total annual assessment for the drain/this section will be \$915.44.

I further recommond that this drain be classified as an Urban Drain.

Stubbs into each lot are not to be part of the regulated drain. Maintenance will be done on only the main line of the subsurface drains.

I recommond a hearing be set for November 9, 1987.

KCW/no Kenton C. Ward-County Surveyor

This copy printed from the Digital Archive of the Hamilton County Surveyor's Office; One Hamilton Co. Square, Ste. 188, Noblesville, In 46060

STATE OF INDIANA	)
COUNTY OF HAMILTON	)
TO: HAMILTON COUNTY	Y DRA

O: HAMILTON COUNTY DRAINAGE BOARD

Z Hamilton County Surveyor, Courthouse, Noblesville, IN 46060

In	the	matter	of	<u>Masthead</u>		Subdivision,
Section			F	ifteen	Drain Petition.	•

Petitioner is the owner of all lots in the land affected by the proposed new regulated drain. The drainage will affect various lots in Masthead Section 15, a subdivision in Hamilton County, Indiana. The general route of such drainage shall be in existing easements and along public roads as shown in the plans on file in the Surveyor's Office.

Petitioner believes that the cost, damages and expenses of the proposed improvement will be less than the benefits which will result to the owners of the land likely to be benefited thereby. Petetioner believes the proposed improvements will:

- (a) improve public health
- (b) benefit a public street
- (c) be of public utility

Petitioner agrees to pay the cost of construction of the drainage system and requests periodic maintenance assessments by the Board thereafter.

The Petitioner also agrees to the following:

- 1. To provide the Drainage Board a Performance Bond for the portion of the drainage system which will be made a regulated drain. The bond will be in the amount of 100% of the Engineers estimate. The bond will be in effect until construction of 100% of the system is completed and so certified by the Engineer.
- 2. The Petitioner shall retain an Engineer throughout the construction phase. At completion of the project the Petitioner's Engineer shall certify that the drainage system which is to be maintained as a regulated drain has been constructed as per construction plans.

- 3. The Petitioner agrees to request in writing to the County Surveyor any changes from the approved plan and must receive written authorization from the County Surveyor prior to implementation of the change. All changes shall be documented and given to the Surveyor to be placed in the Drain File.
- 4. The Petitioner shall instruct his Engineer to provide a reproducable print on a 24" x 36" mylar of the final design of the Drainage System. This shall be submitted to the County Surveyor prior to the release of the Performance Bond.
- 5. The Petitioner shall comply with the Erosion Control Plan as as specified on the construction plans. Failure to comply with the Erosion Control Plan shall be determined by the Board as being an obstruction to the drainage system. The County Surveyor shall immediately install or repair the needed measures at Petitioners cost as per IC 36-9-27-46.

The Petitioner further requests that the Drain be classified as an Urban Drain.

Signed Secker
Signed
Date B. Luther Robert J. Becker
Printed Name President  EXEC V.P.
Junes Shathorp
Signed
Frinted Name CONTROCCER
Printed Name ConTraccen
RECORDED OWNER(S) OF LAND INVOLVED
DATE

=


BEFORE THE HAMILTON COUNTY

DRAINAGE BOARD IN THE

MATTER OF THE Masthead Drain-Sec 15DRAIN

NOTICE

TO WHOM IT MAY CONCERN AND



Notice is hereby given of the Hearing of the Hamilton County Drainage Board on the Masthead Drain-Section 15 Prain, on November 9,1987, at 9:15 A.M. in the Commissioner's Court, 3rd floor, in the Hamilton County Courthouse Noblesville, Indiana and which the Maintenance Report of the Surveyor and the Schedule of Assessments made by the Drainage Board have been filed and are available for public inspection in the office of the Hamilton County Surveyor.

HAMILTON COUNTY DRAINAGE BOARD

Nancy Elden Oldham-Secretar

ONE TIME ONLY

# BEFORE THE HAMILTON COUNTY DRAINAGE BOARD IN THE MATTER OF THE

### Masthead Drain-Section 15 DRAIN-

#### NOTICE

Notice is hereby given pursuant to Section 405 of the 1965 Indiana Drainage Code that this Board, prior to final adjournment has issued an order adopting the Schedule of Assessments, filed the same and made public announcement thereof at the hearing and ordered publication. If judicial review of the findings and order of the Board is not requested pursuant to Article Eight of this Code within twenty (20) days from the date of this publication, the order shall become conclusive.

HAMILTON COUNTY DRAINAGE BOARD

ATTES<u>T://www.lanka.w</u> Nancy Ellen Oldham-Secretary

One Time Only

# **A** Meritor

June 25, 1987

Irrevocable Letter of Credit No. 2781695685-02063 Expiration Date: June 25, 1988

Hamilton County Commissioners Hamilton County, Indiana

#### Gentlemen:

For the account of The Shorewood Corporation, we hereby authorize you to draw on us at sight to the extent of \*\*U.S. \$27,400.00\*\*.

Each of your drafts must:

- 1. Be marked "Drawn under PSFS Letter of Credit No. 2781695685-02063 dated June 25, 1987".
- Be presented, together with this original Letter of Credit at our offices at 1234 Market Street, 9th Floor, Philadelphia, Pennsylvania, 19107, no later than 3:00 p.m. Philadelpia time on June 25, 1988.
- 3. Be accompanied by the following:

Certification by Hamilton County Commissioners, Hamilton County, Indiana of non-compliance with the specifications required for Storm Sewers in the County Discount of the Manual by The Shorewood Corporation. Such certification may not antedate this Letter of Credit and;

Certification by Hamilton County Commissioners, Hamilton County, Indiana that funds drawn under this Letter of Credit will be used to bring the Storm Sewers into compliance in accordance with the specifications referenced.

4. Not exceed, in the cumulative aggregate \$27,400.00.



Kenton C. Ward, Surveyor

776-8495

Suite 146 One Hamilton County Square Noblesville, Indiana 46060–2220

TO: Hamilton County Drainage Board

RE: Masthead Drain
Masthead Sec. 15

Attached are as-builts, certificate of completion & compliance, and other information for Masthead Sec. 15. An inspection of the drainage facilities for this section has been made and the facilities were found to be complete and acceptable.

During construction, changes were made to the drain which will alter the plans submitted with my report for this drain dated August 28, 1987. The changes are as follows: STR 581 was extended to an existing manhole at the NW corner of lot 465 of Sec. 14. As a result Structure 580 was omitted and the 21" RCP was lengthened from 120' to 185' feet. STR 590 was extended to a new manhole constructed in the East Right of Way of Geist Road. The structure is directly West of the NW corner of lot 476 and the SW corner of lot 477. The new manhole was then extended to a metal end section that is located SW of the NW corner of lot 477. These extensions resulted in 377' feet of 12" RCP.

The length of the drain due to the changes described above is now 45/15 feet.

The bond or letter of credit from Meritor, number #2781695685-02063, dated June 25, 1988, in the amount of \$27,400.00, has been released.

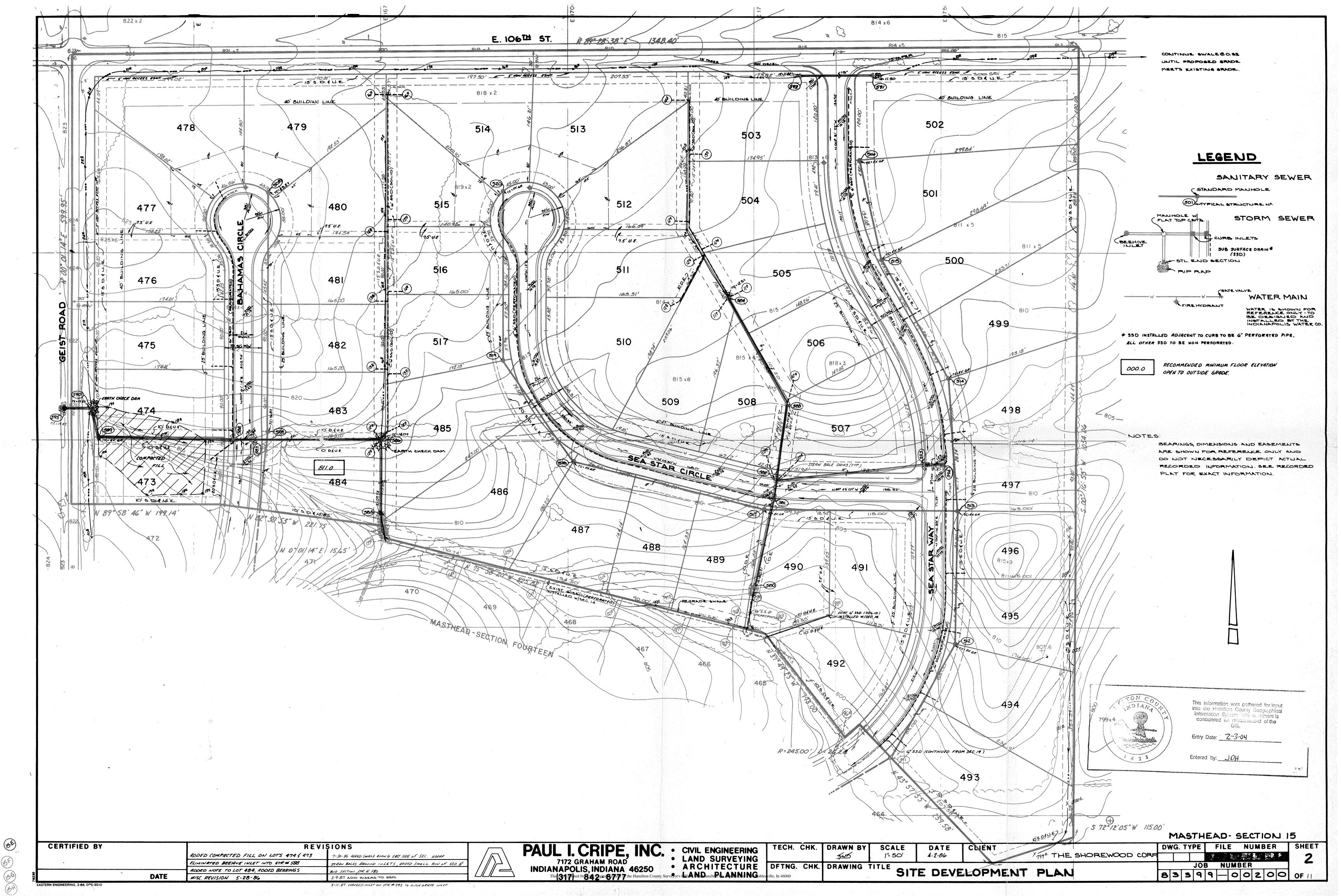
I recommend the Board approve the drains construction as complete and acceptable.

Sincerely,

Kenton C. Ward

Hamilton County Surveyor

KCW/nw





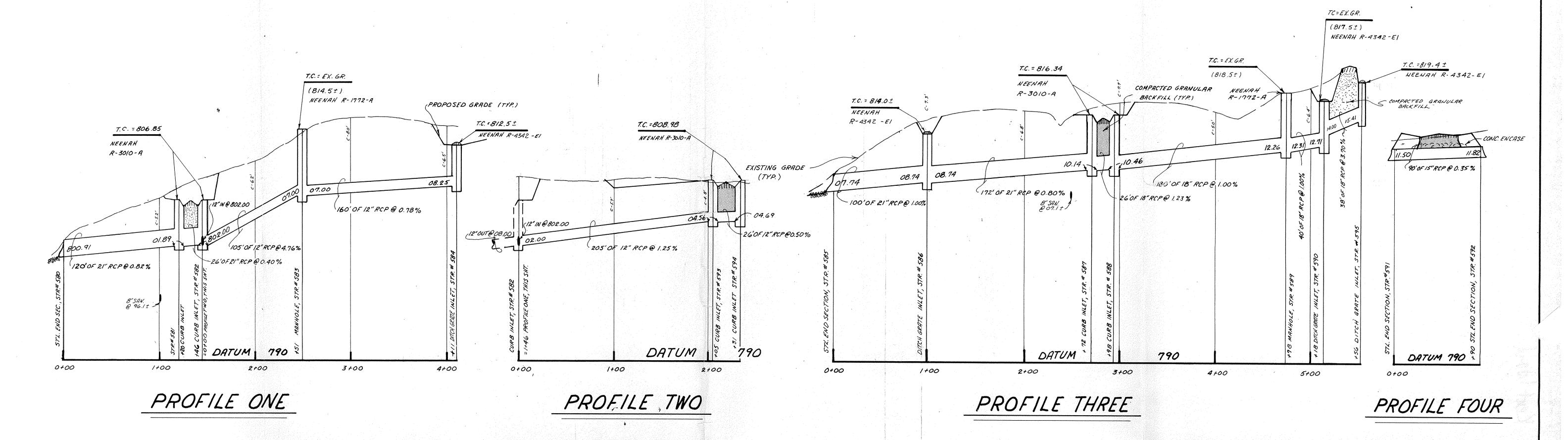
7-30-86 CHANGED CASTING TYPES ON STR. #5 584, \$86, 590

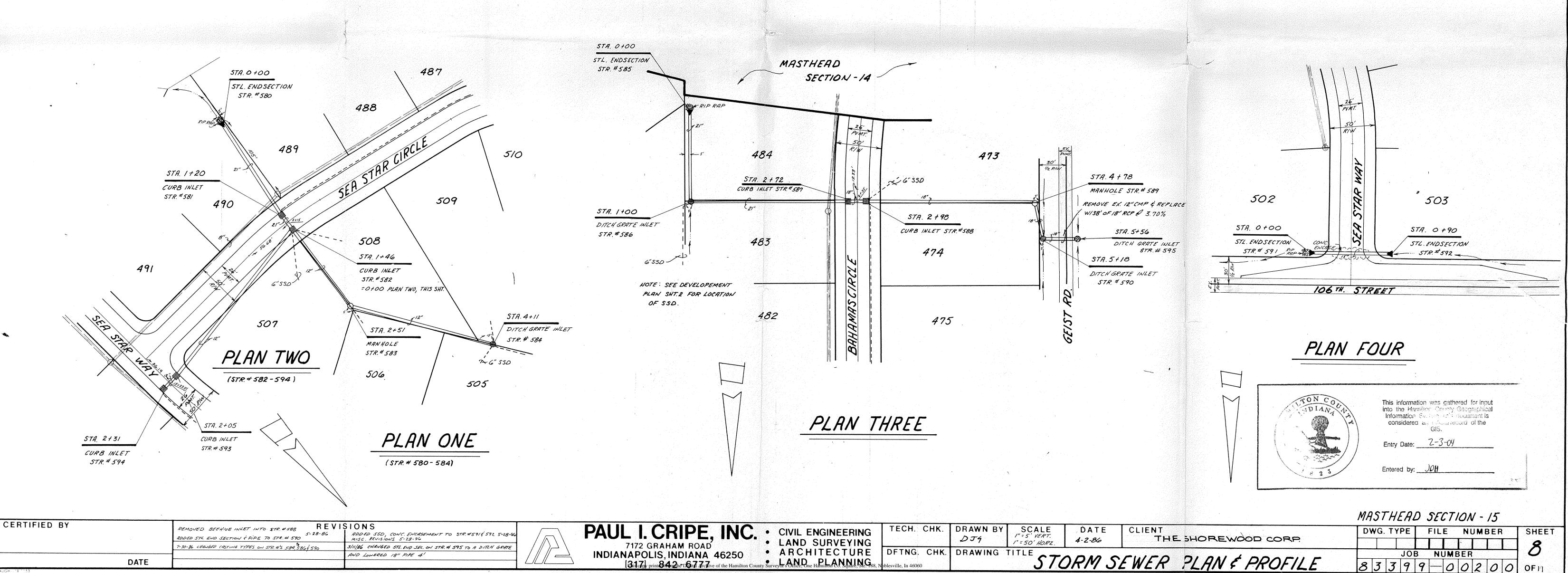
DATE

3/11/86 CHANGED STL. END SEC. ON STR. # 595 TO A DITCH GRATE

AND LOWERED 18" PIPE 4"

NOTE: CUTS SHOWN ARE APPROXIMATE, TAKEN FROM EXISTING GRADE TO INVERT OF PIPE.






DIG

THE SHOREWOOD CORP

DFTNG. CHK. DRAWING TITLE STORM SEWER PLAN & PROFILE

JOB NUMBER

83399-00200 OFM





Kenton C. Ward, CFM Surveyor of Hamilton County Phone (317) 776-8495 Fax (317) 776-9628 Suite 188 One Hamilton County Square Noblesville, Indiana 46060-2230

# Map Correction-Field Verification

Drain: # 203 Masthead Drain

Drain Length: 4445

Arm: Masthead Section 15

Change + / -: 22

**Date:** 05-26-2023

New Length: 4467

Verified By: Steve Fesmire

Notes & Sketch: See attached.

Lot 490 of this section had a pipe installed on it after the as-builts and final report were verified. Steve Fesmire of the Surveyor's survey crew provided field information and the survey location of this particular pipe addition.

Suzanne L. Mills GIS Specialist

### Masthead Section 15 Lot 490

1709005.459	246266.999	806.015	inlt
1708823.824	246256.131	801.652	mh-strm
1708830.033	246232.758	797.4	rcp_24in
1708823.185	246254.156	797.098	rcp_24in
1708824.922	246255.979	797.11	rcp_18in
1708822.234	246257.014	797.052	rcp_30in
1708822.991	246255.945	797.079	str_inv
	1708823.824 1708830.033 1708823.185 1708824.922 1708822.234	1708823.824246256.1311708830.033246232.7581708823.185246254.1561708824.922246255.9791708822.234246257.014	1708823.824       246256.131       801.652         1708830.033       246232.758       797.4         1708823.185       246254.156       797.098         1708824.922       246255.979       797.11         1708822.234       246257.014       797.052

Length of 24 in rcp is 22ft

John V. Schneider, P.E., L.S. President

Stephen M. Cooper, L.S. - Vice-President of Operations

Nancy Rumschlag Controller - Treasurer

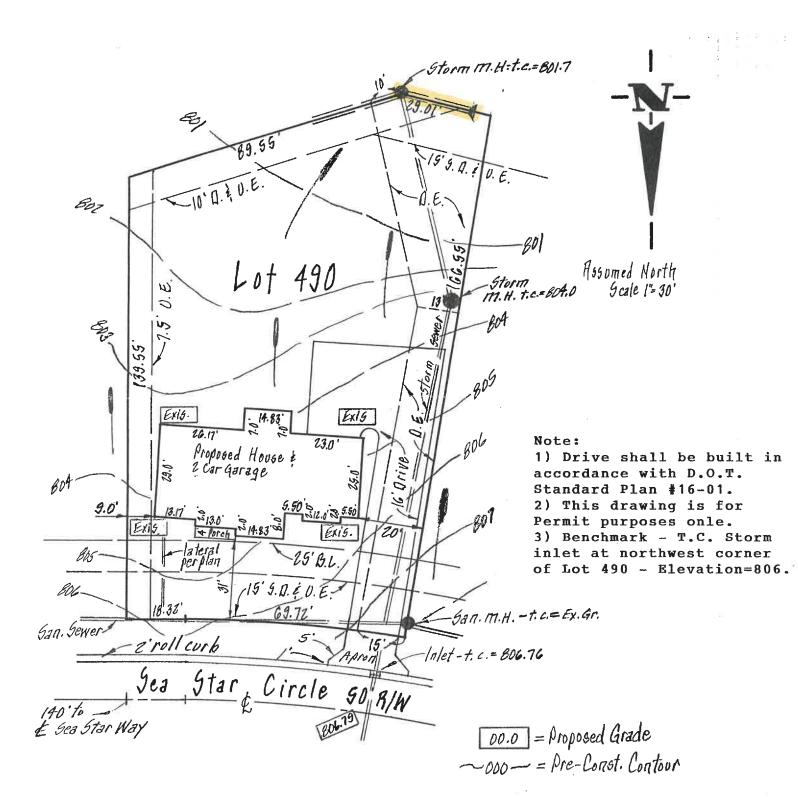
Vincent J. Schneider, P.E., L.S. 1917-1990

S

Gary R. Kent, L.S. Edward D. Giacoletti, L.S. James M. Mulryan, L.S. Richard G. Rayback, L.S. Wesley L. Day, L.S.

### SCHNEIDER ENGINEERING CORPORATION

Civil Engineers • Land Surveyors • Land Planners



Plot Plan - Lot 490 Maethead Section 15 Plat Book 14, Pages 65-68 11777 Sea Star Circle

> Job# January 10, 1992 J9A K-Ref.# 14-91-505 \$#00-91-