Drain: LYNNWOOD HILLS ORAIN	Drain #1 157
improvement/Arm: LYNN Wood Hal	S-SECTANIA
Operator:	Date: 4-15-14
Drain Classification: Urban/Rural	Year Installed: 1983

GIS Drain Input Checklist

- Pull Source Documents for Scanning
- Digitize & Attribute Tile Drains
- Digitize & Attribute Storm Drains
- Digitize & Attribute SSD
- Digitize & Attribute Open Ditch
- Stamp Plans

٩.

- Sum drain lengths & Validate
- Enter Improvements into Posse
- Enter Drain Age into Posse
- Sum drain length for Watershed in Posse
- Check Database entries for errors

<u>9845</u> NIA 972 4-19 972 4-19 970 4-19 22 4-19 J# 4-19 JA 419 4-19

Gasb 34 Footages for Historical Cost Drain Length Log

			·		If App	licable
Drain Type:	Size:	Length support	Length (DB Query)	Length Reconcile	Price:	Cost:
SSD	6"	18,270'	19,677'	+1,407'		
RCP	124	403'	383'	-20'		
	15"	1,903'	1903'	ø		
	18"	859'	867'	+8'		
	214	190'	196'	ø		
	244	41'	41'	ø		
	274	794'	794'	ø		
	304	545'	561'	+16'		
CONC FIRLO TILK	154	1,060'	ø	-1,000'		
CMP	8"	60'	ø	-60'		
	304	45'	ß	-45'		
OKISINE OPEN DITCH		651'	626'	-25'		
	Sum	24.761	25042'	+281		


Drain-Improvement: LYNNWOOD HUS ORAM-LYNNWOOD HUS-SECTION A.

Final Report: 2550/ *

Comments:

SRAND AR OSAGREL ON 6"SSD. 8"MO 30" COMP LENGTHS

* SP AND AD DESGRAGE ON 15" CONCRETE TILE LENGTHS * Replaced with Conner Praritic Recon.



To: Hamilton County Drainage Board

Re: Lynnwood Hills Drain Project

Attached you will find a set of plans and specifications for the Lynnwood Hills Drain Project. Also included in this report is a schedule of assessments for the project.

Upon review of the plans I have suggested several changes which I feel should be made. The following list contains these changes.

The joints of the Class IV concrete pipe (RCP) should not be sealed.

^{ν}The insurance coverage for property damage on page J-2 be increased to \$300,000.00.

On page L-3 under 2.6.08, line b should have the word "written" inserted between Contractor's and estimate. Also line C, numbers 1 through 4 should be eliminated.

Page L-2 under 2.6.04, should be changed to: A claim shall be submitted to the Auditor within thirty days after receipt of a request for payment from the Contractor. Upon such request the owner shall:

*On page L-1, section 2.6.02, the retainer shall be increased from 10% to 15% to be retained 60 days after final acceptance by the owner. Also item 4 under this section should be eliminated. Details are needed for the 3 Beehive inlets for lots 166, 1 and 44. A mistake appears on page 10 on the bottom profile. The 4" pipe should be changed to 6" pipe. Also it should be emphasized that the 6" pipe is the flexible perforated plastic type.

Changes needed on the Bid Form are as follows:

"Page C-3, line C, Item 3 - change from 27" end section to 30". Item 8 on same page and line change quanity of manholes complete from 1 to 2. Page C-4, Underdrain, change length from 30,157 L.F. to 28,897 L.F. Also add 3-20' lengths of 8" CMP with animal guards and end sections.

Add to this the work needed for Conner Prairie which includes 50 square foot of riprap, 45' of 30" CMP, 2-30" end sections, 651 feet of open ditch regrade and alignment and work necessary for the 15" tile at both inlet and outlet.

Also needed is a Supplemental Bid Form for per foot prices on various pipe sizes for plastic, concrete field tile, CMP and RCP along with various appendages for these pipes; various machines, crane, dozer, etc., which may be needed with operators per hour; and pumps, saws, etc. per hour, labor per hour; concrete per yard and gravel, dirt and sand fill per cubic yard.

Twenty foot lengths of 8" CMP with metal end sections and animal guards shall be placed at the outlets of the 6" SSD on lots 157-158 and 27. These should be noted on pages 7, 13 and 14 of the plans. These pipes are to be slipped over approximately 5 feet of the 6" pipe.

Eliminate the 6" SSD along Allisonville Road on lots 165, 166 and 167; along the south side of 132nd Street on lots 157 and 143; along the south side of Roses Road on lots 150, 151, 100, 101, 102, 74 and 75; along the south side of Los Robles Road in front of lot 61, stubbing drain about 20' on lot 60; and on the east side of Chevy Chase Drive on lot 131 and 134, stubbing drain on lot 134 from manhole and stubbing about 20 feet on lot 132. These changes need to be made on the area map and on the individual profile sheets. This will eliminate approximately 2070 feet of 6" SSD and still provide each lot with a subsurface drain on at least two sides.

Animal guards should be a flap type so as to allow any debris in the tile to exit.

Details are needed for riprap and outlets on lots 167, 157 and 158 and the northern discharge. Also it should be specified that the depth of the riprap shall be 1.5 feet. Riprap to be 7 or 9 inch graded limestone. More explanation and detail is needed on sheet 19 which covers work needed on the Conner Prairie Farm. This includes cross sections and profile of the open ditch work on the north and south discharges. The south discharge plan should also show the riprap plan for the corner south of the lane, new pipe under the lane and straightening curve in ditch north of the lane. A note should be placed on the plans stating the Contractor is to locate existing 12" tile so that new 15" can be

placed parallel to it on approximately the same grade. Upon completion of these changes I believe the plans and specifications will be complete. Also needed to be brought out is the fact that the project must be approved by myself before payments are made and final acceptance by the Board. Therefore, I will work closely with Mr. Frazell of Triad Associates, Inc. throughout the length of the project.

I would like to recommend to the Board that although the entire project will be constructed through the Drainage Board, not all of the project be accepted as a legal drain. I have marked in red on page 2 of the attached plans the portion of the drain which I believe should be included in the legal drain system. This amounts to the entire storm sewer system and the subsurface drainage within the road right-of-way. The short stretch of subsurface drain between lots 165, 166, 167 and lots 44 and 45 including the surface inlet \checkmark should also be part of the legal drain. Also included on the legal drain system would be the drains shown on page 19 on Conner Prairie Farm. By including the drains along the roads as a legal drain, all lots then will have access to a County Drain.

(______)

The balance of the subsurface drains which are in rear and side yards will then become private drains. Because of future maintenance problems caused by fences, outbuildings, playground equiptment, etc., I believe that this would be the best situation for future Drainage Boards, Surveyors, Drainage Board Contractors and Home Owners. Also the Board should note that there are no easements provided for drainage in most side and rear yards.

The proposed legal drain would include the following:

399	sq ft	Riprap 1-18" metal end section
×.		2-30" metal end sections
545	ft	30 inch RCP
√ 794 √ 41	ft	27 inch RCP
		24 inch RCP
⊻ 190	ft	21 inch RCP
🗸 859	ft:/	18 inch RCP
¥ 1903	ft 😥	15 inch RCP
403	ft	12 inch RCP
11		Manholes
25		Inlets
s 10		Manholes with inlets
- 1000		15" Concrete field tile
√ 18270		06" Subsurface drain
√ 60	ft 🛀	08" CMP
✓ 3		08" Animal guards and end sections
	ft	Open ditch regrading and realignment
✓ 45	ft	30" CMP
$\checkmark 2$		30" Metal end sections

This copy printed from the Digital Archive of the Hamilton County Surveyor's Office; One Hamilton Co. Square, Ste. 188, Noblesville, In 46060

4

The approximate total length of the new legal drain would be 24,761 feet. The cost estimate for the project is as follows:

Line A	\$ 21,561.50
Line B	12,140.00
Line C	43,128.00
Line D	14,137.50
Line E	22,622.50
Line F	10,328.00
Subsurface drains	130,036.50
Conner Prairie Farm	20,058.00
Sub Total	\$274,012.00
10% Engineering	27,401.20
Total	\$301,413.20

I believe that Conner Prairie should pay a portion of the work proposed on their property. This has been discussed with representatives from Conner Prairie and an amount of \$7,352.00 has been established for their share. The Hamilton County Highway Department has accepted the roads in the older portion of the subdivision which amounts to approximately 29.82 acres. I believe the County's share of the construction cost should be \$7,000.00.

Because the County has not accepted the roads in the latter portion of the development, Mr. Robert Sowerwine, the Developer, still has responsibility for these roads. These roads represent approximately 15.15 acres. I believe that his portion of the construction cost should be \$5,000.00.

This then leaves \$282,061.20 to be borne by the lot owners within the subdivision. There are 165 lots in the development which are assessed. This figures out to be an assessment of \$1709.46 per lot for the construction of the new drain.

The maintenance cost should be \$2.00 an acre and \$20.00 per lot annually. This will generate a yearly total of \$3467.94.

The Board must consider the sell of bonds for this particular project. There is presently not enough money in the General Drain Improvement Fund to finance such a project. Furthermore, I cannot forsee a time in the near future when the General Drain Improvement Fund could have the money needed for a project this size. Until recently the Board has been limited to an interest rate of 12%. As of September 1, this limitation has been eliminated. However, the rate must still be attractive enough to the individuals who will be paying for the project for them to agree to the project. At this time the City of Carmel could not sell bonds to finance a sanitary sewer at a rate of 13% and are trying again at a rate of 15.5%. The landowners should be told of this and possibly have a limit on the rate of the bonds set at possibly 16% to 17% for at least a 5 year period.

Also the Board has two options on the method of arriving at the amount of the Bond. The Board could set the amount of the bond at the Engineers estimate given in the report or could take bids on the project with the understanding that project construction would not begin until Bonds were sold. Using the latter method a 10% contingency should be added in case extra work would be needed. This should be considered before the public hearing.

The hearing for this drain should be set for December 7, 1981. The construction on the drain could begin in the Spring of 1982 barring any serious complications.

Kenton C. Ward, Surveyor

KCW/jg

HAMILTON COUNTY DRAINAGE BOARD NOBLESVILLE, INDIANA

IN RE: 131st & Allisonville Road Intersection Improve'ts Hamilton County, Indiana

PETITION FOR RELOCATION AND RECONSTRUCTION

	Lynnwood Hills	(hereinafter Petitioner"),				
hereby	petitions the Hamilton County Drainage Board for author	rity to relocate and improve a				
section	of the Lynnwood Hills	Drain, and in support of				
said pe	ition advises the Board that:					
1.	Petitioner owns real estate through which a portion of the	eLynnwood Hills				
	Drain runs.					
2.	2. Petitioner plans to develop its real estate with roads, buildings, utilities, storm drains,					
	sanitary sewers and other structures.					
3.	Petitioner's proposed development of its real estate will require relocation and					
	reconstruction of a portion of the Lynnwood	Hills Drain, as				
	specifically shown on engineering plans and specifications filed with the Hamilton					
	County Surveyor.					
4.	The work necessary for the proposed relocation and reconstruction will be undertaken at					
	the sole expense of the Petitioner and such work will result in substantial improvement to					
	the Lynnwood Hills Drain, without cost to other property owners					
	on the watershed of the Lynnwood Hills	Drain.				
v	/HEREFORE, Petitioner requests that an Order issued fro	om the Hamilton County				
Draina	ge Board authorizing relocation and reconstruction of the	Lynnwood Hills				
	in conformance with applicable law and plans and specifi					
County	Surveyor.					

Tamid. Huston Signed Tami K. Houston

Printed

Adobe PDF Fillable Form

FILED

APR 1 6 2018

OFFICE OF HAMILTON COUNTY SURVEYOR

BEFORE THE HAMILTON COUNTY DRAINAGE BOARD

IN THE MATTER OF THE LYNNWOOD HILLS DRAIN

NOTICE

To whom it may concern and

Notice is hereby given of the hearing of the Hamilton County Drainage Board on the Lynnwood Hills Drain on December 7, 1981, at 1:30 P.M. in Commissioners Court in the Hamilton County Court House, Noblesville, Indiana, and which construction and maintenance reports of the Surveyor and the Schedule of Assessments made by the Drainage Board have been filed and are available for public inspection in the office of the Hamilton County Surveyor.

HAMILTON COUNTY DRAINAGE BOARD

ATTEST etarv

BEFORE THE HAMILTON COUNTY DRAINAGE BOARD


IN THE MATTER OF THE ESTABLISHMENT OF THE LYNNWOOD HILLS DRAIN

NOTICE:

You are hereby notified that a Petition has been filed to Establish a new legal drain to be known as the Lynnwood Hills Drain. The Petition is pending before this Board which has set a hearing date of June 9, 1980 at 1:30 p.m. on the Petition. The general route of the proposed drain is shown on a plat of the subdivision which is on file in the office of the Drainage Board. You have been named as the owner of real estate which would be affected by the proposed drainage system.

Remonstrances against the construction of the proposed drain must be filed in writing not less than five (5) days before the date of the hearing. Objections to any member of the Board acting in the improvement proceedings by reason of interest in any of the lands described in the petition must be filed in writing at or before the said hearing. The Surveyor's report will be on file available for inspection in the office of the Hamilton County Drainage Board, Courthouse, Noblesville, Indiana.

Robert A. Holat



Noblesville. Ind. 46060_December 7_____ 198_1___

TO: Hamilton County Drainage Board

RE: Lynnwood Hills

Because of the County Health and State Health Department ordinances regarding the separation distances between drain tiles and septic absorption fields I ould recommend to the Drainage Board that all rear lot subsurface tiles be omitted from the proposed drain plan. This pertains to those drains refered to in my report of September 18.1981, page 4, paragraph two. Because of this the following changes should be made to the plans and specifications.

> Swale in rear lot lines as shown with red arrows on plan \bigcirc Place 6" SSD between Lots 81 & 82, Lots 106 & 107 and lots \bigcirc 6 with inlet at back of lots Place inlets at Southeast corner of Lot 61,Northwest corner of LOT 143, Southwest corner of Lot 145 and the Southwest corner of Lot 128 \lor

At this time I believe that he cost estimate remain at its current amount. Also a mistake has been made on addendum #1, page C-7 line 2. It should read 1000 LF of 15" Concrete pipe, not 100 LF.

Kenton C. Ward-County Surveyor

KCW/no

GUARD CASUALTY & SURETY INSURANCE COMPANY


	OTATIO MOUNT
	STATUS INQUIRY
Hamilton County Drainage Board Owner, Obligee or Originating Co.	February 8 83
Address	Our Bond NoSP 2198
Noblesville, IN 46060	
Contractor: Eastern Indiana Asphalt,	Inc.
Address: P.O. Box 296, Winchester,	, IN 47394
Description of Contract:	truction, Noblesville, IN. Dwner's Contract Number)
Owner: Hamilton County Drainage E	3oard
Contract Price \$Bond(s) \$181,8	396.48Effective Date 5-17-82
	der our bond(s) described above, we would appreciate such
of the following monitation as is now available.	Very truly yours
· · · · · · · · · · · · · · · · · · ·	Received
	By Steve Kuykendall, Bond Department
	000
B. Do you know of any unpaid bills for labor or material (C	and the second
A. Remarks: (If any) WILL FINISH THIS	SPRING
Date 2-9 19 83	Signature Kenton C. wat
PLEASE RETURN ORIGINAL OF THIS INQUIRY TO	Title SURVERDEZ
	ADDRESS COURT HOUSE, NOBLESUN
CCCT # 104	ATTENTION
GCSI # 106	

The Guard Corporation 129 East Market Street, Suite 400 Indianapolis, Indiana 46204

This copy p

тн

ARD



Noblesville, Ind. 46060 July 5 - 1983

TO: Hamilton County Drainage Board

RE: Lynnwood Hills Drain

On June 14, 1983 I made the final inspection on the Lynnwood Hills Drain. At that time I found the project to be complete and acceptable. A claim for the final retainage for \$1,999.99 has been submitted for payment and should be approved. The final cost of the project is as follows:

Contract Pric	e	\$181,896.48
Extra Work		\$ 14,074.98
Engineering		\$ 19,597.15
	TOTAL	\$215,568.61

This is below the estimated cost of \$301,413.20,

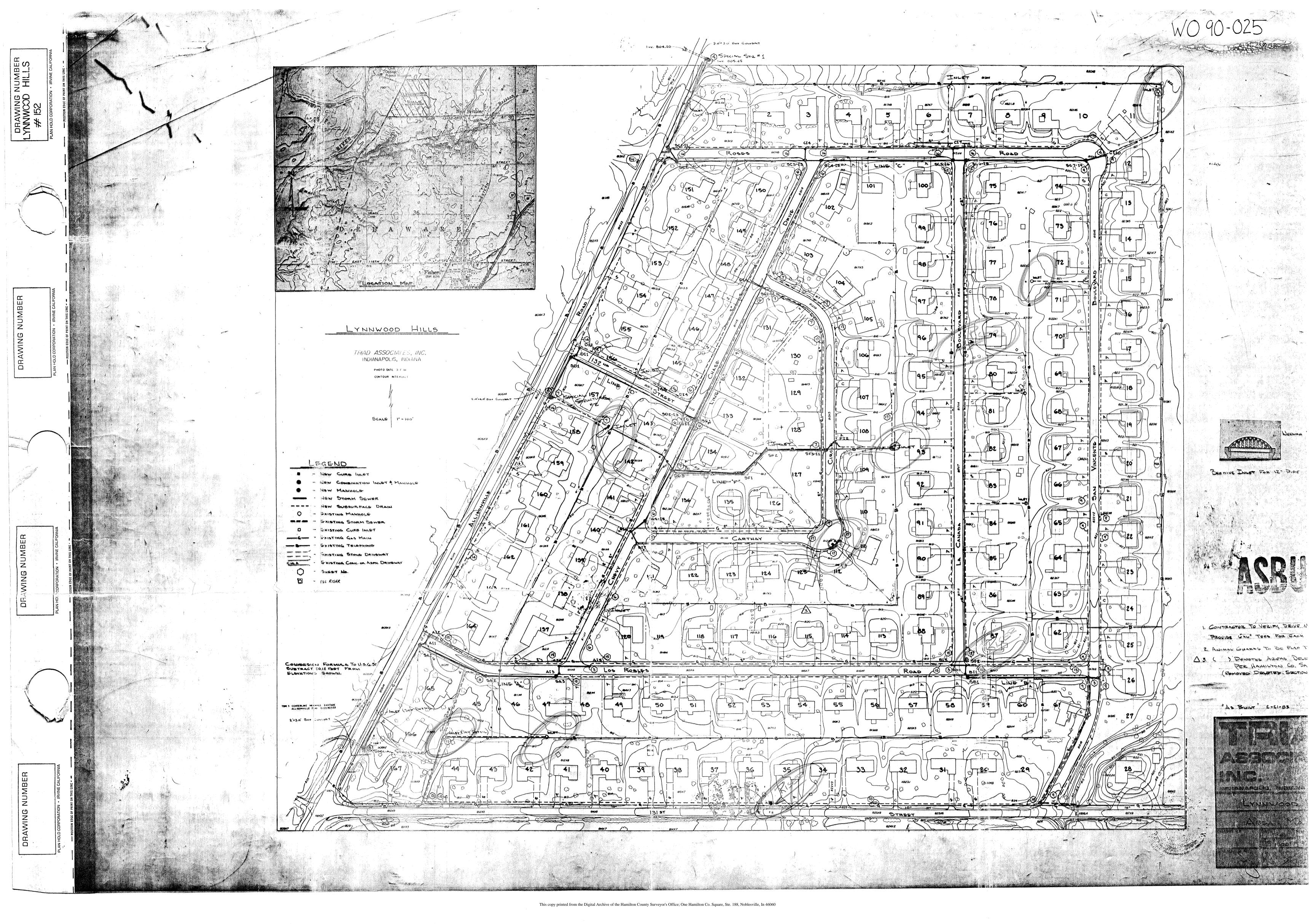
The lenght of the drain was increased from the proposed 24761 feet to 25501feet.

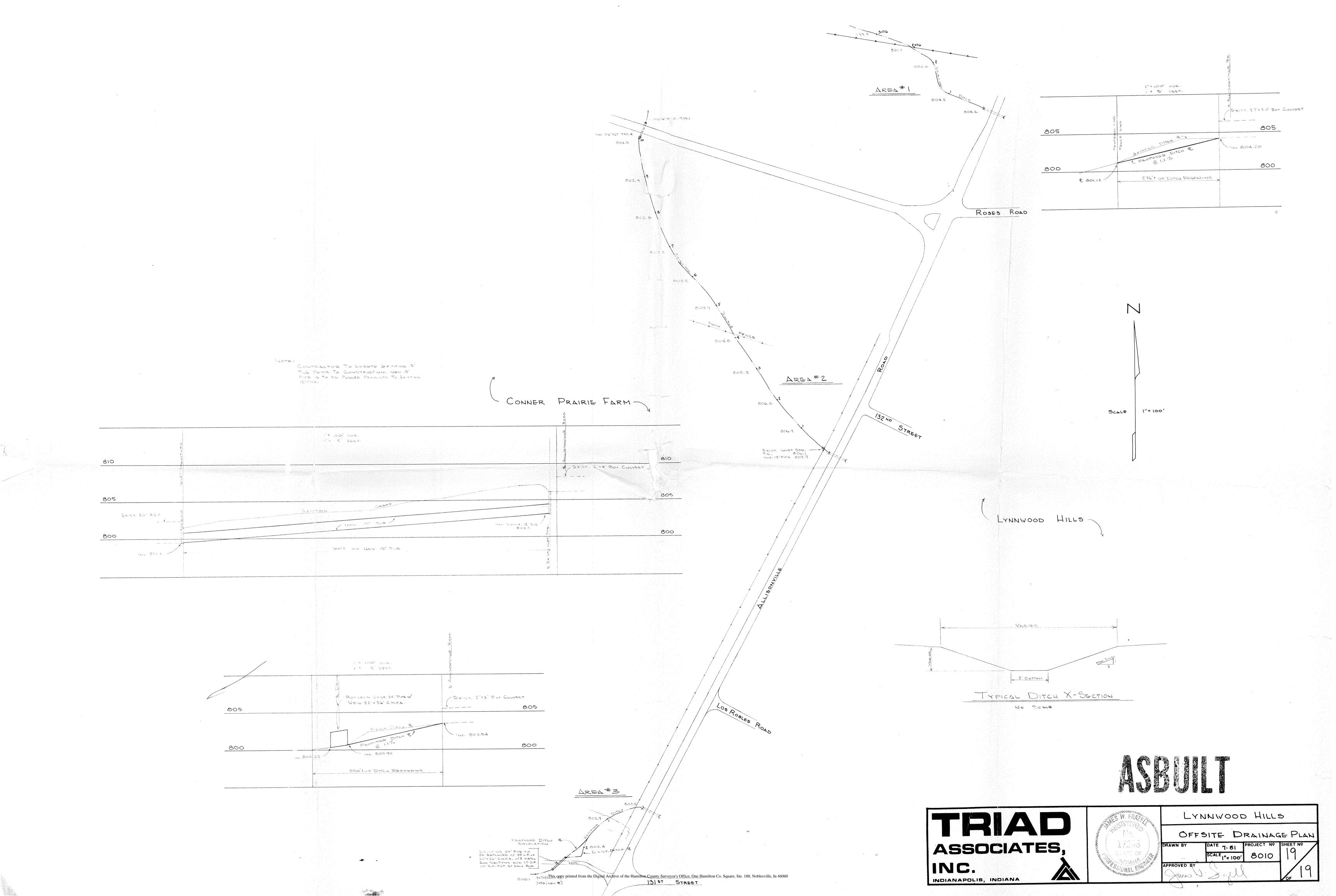
The contractor has submitted a statement indicating all expenses have been paid.

The Board needs to release the Contractors Bond at this time.

Kenton C. Ward-County Surveyor

KCW/no







Kenton C. Ward, CEM Surveyor of Hamilton County Phone (317) 776-8495 Fax (317) 776-9628 Suite 188 One Hamilton County Square Noblesville, Indiana 46060-2230

Map Correction-Field Verification

Drain Number: #152 Lynnwood Hills

Drain Length: 25,067

Change + / - : -202

New Length: 24,865

Drain Name: Lynwood Hills Sec. 1

Date: 08-29-2007 (Revised 07-27-2022)

Verified By: SLM, SAB

Notes & Sketch:

The 6" SSD was located that runs along the north lot line of lot 81. The inlet was located at the rear of the yard and a riser at the east right-of-way of Lacanada Blvd. The overall 6" SSD length for the subdivision should be reduced by 202 feet.

Suzanne L. Mills GIS Specialist

Gasb 34 Footages for Historical Cost Drain Length Log

Drain Type:	Size:	Length sudware	Length (DB Query)	Length Reconcile	Price:	Cost:
550	64	18,274'	19,677'	+1.407'		
RUP	124	403'	383	-20'		
	154	1.903'	1903'	ø		
	18"	859'	867'	+8'	сь.	
	214	190'	196'	1		
	244	4/1	41	ø		
	274	794'	794'	ø		
	304	545	561	+16'		
CONC FUL OTILE	15"	1,060	*	-1,000'		
CMP	8.	60'	ø	-60'		
	304	45'	ø	-45'		
Orrand Offen DITCH		651'	625	-25+		
÷	Sum:	24,761'	250421	+281		
inal Report: <u>2550</u>	1*	8	25,067 25,067 SIM 7	-27-207	22	
Comments: I ANO AR CONCESS	ON 6" 50 8 1			•		
AND AD DISAGE	ON IS" CONCE	ETE THE LENGTE	* Replaced	with Con	unes Azria	ic Reo
		and the second				-

Drain-Improvement: LYNN Wang HILLS BEAM - LYNN WOOD HILLS - SECTION A.



Kenton C. Ward, CFM Surveyor of Hamilton County Phone (317) 776-8495 Fax (317) 776-9628 Suite 188 One Hamilton County Square Noblesville, Indiana 46060-2230

Map Correction-Field Verification

Drain Number: #152 Lynnwood Hills

Drain Length: 24,302

Drain Name: Lynwood Hills Sec. 1

Change + / - : 165 **New Length:** 24,467

Date: 07-27-2022

Verified By: SLM, JLL

Notes & Sketch: WO-2022-00056

The 6" SSD was located that runs along the north lot line of lot 84. The inlet was located at the rear of the yard and a riser at the east right-of-way of Lacanada Blvd.

Suzanne L. Mills GIS Specialist

