



Kenton C. Ward, Surveyor Phone (317) 776-8495 Tax (317) 776-9628

Suite 188 One Hamilton County Square Noblesville, Indiana 46060-2230

January 13, 2005

TO: Hamilton County Drainage Board

RE: Long Branch Drain, The Townes At Weston Pointe Arm

Attached is a petition filed by Portrait Homes, LLC along with a non-enforcement request, plans, calculations, quantity summary and assessment roll for the Weston Point Arm, Long Branch Drain to be located in Clay Township. I have reviewed the submittals and petition and have found each to be in proper form.

The Weston Pointe Arm to Long Branch is being created because with Indiana Department of Transportation Phase 2 upgrade U.S. 421 (Michigan Road), it is anticipated that the outlet from this site will be captured in the roadway drainage system and run north to Long Branch Drain.

I have made a personal inspection of the land described in the petition. Upon doing so, I believe that the drain is practicable, will improve the public health, benefit a public highway, and be of public utility and that the costs, damages and expenses of the proposed drain will probably be less than the benefits accruing to the owners of land likely to be benefited. The drain will consist of the following:

6" SSD	2,034 ft.	18" RCP	35 ft.	36" RCP	140 ft.
12" RCP	369 ft.	21" RCP	212 ft.	11"x18" RCP	48 ft.
15" RCP	90 ft.	30" RCP	382 ft.		

The total length of the drain will be 3,310 feet.

The retention pond (lake) located in Block E is not to be considered part of the regulated drain. Only the inlet and outlet will be maintained as part of the regulated drain. The maintenance of the pond (lake) will be the responsibility of the Homeowners Association. The Board will however retain jurisdiction for ensuring the storage volume for which the lake was designed will be retained. Thereby, allowing no fill or easement encroachments.

The subsurface drains (SSD) to be part of the regulated drain are those located under the curbs. Only the main SSD lines which are located within the right of way are to be maintained as regulated drain. Laterals for individual lots will not be considered part of the regulated drain.

I have reviewed the plans and believe the drain will benefit each lot equally. Therefore, I recommend each lot be assessed equally. I also believe that no damages will result to landowners by the construction of this drain. I recommend a maintenance assessment of \$10.00 per acre for common areas and platted lots, \$10.00 per acre for roadways, with a \$65.00 minimum. With this assessment the total annual assessment for this section will be \$455.00.

The petitioner has submitted surety for the proposed drain at this time. Surety shall be submitted prior to the approval of the Hamilton County Board of Commissioners/commencement of construction. The sureties which are in the form of a Letter of Credit are as follows:

Agent: Washington Mutual Agent: Washington Mutual

Date: May 28, 2004

Number: STB-2499

For: Storm Sewer

Amount: \$227,334.13

Date: May 28, 2004

Number: STB-2497

For: Erosion Control

Amount: \$23,967.48

I believe this proposed drain meets the requirements for Urban Drain Classification as set out in IC 36-9-27-67 to 69. Therefore, this drain shall be designated as an Urban Drain.

I recommend that upon approval of the above proposed drain that the Board also approve the attached non-enforcement request. The request is for the reduction of the regulated drain easement to those easement widths as shown of the secondary plat for The Townes at Weston Pointe, Section 1 as recorded in the office of the Hamilton County Recorder.

I recommend the Board set a hearing for this proposed drain for February 28, 2005.

Kenton C. Ward

Hamilton County Surveyor

KCW/pll

Towns at Weston Pointe GASB 34 Calculation

Long Branch Drain – Towns at Weston Pointe: 3310 ft Crooked Creek Drain – Towns at Weston Pointe: 5785 ft

Total Footage = 9095 ft **Bond Amount** = \$257,301.61

Long Branch-Towns at Weston Pointe: .36(\$257,301.61) = \$92,628.58 Crooked Creek – Towns at Weston Pointe: .64(\$257,301.61) = \$164,673.03

FINDINGS AND ORDER

CONCERNING THE MAINTENANCE OF THE

Long Branch Drain, Townes At Weston Pointe Arm

On this **28th day of February 2005**, the Hamilton County Drainage Board has held a hearing on the Maintenance Report and Schedule of Assessments of the **Long Branch Drain**, **Townes At Weston Pointe Arm**.

Evidence has been heard. Objections were presented and considered. The Board then adopted the original/amended Schedule of Assessments. The Board now finds that the annual maintenance assessment will be less than the benefits to the landowners and issues this order declaring that this Maintenance Fund be established.

HAMILTON COUNTY DRAINAGE BOARD

President

Member

Member





Kenton C. Ward, CFM Surveyor of Hamilton County Phone (317) 776-8495

Suite 188
One Hamilton County Square
Noblesville, Indiana 46060-2230

To: Hamilton County Drainage Board

June 30, 2009

Re: Long Branch Drain: Townes at Weston Pointe Arm

Attached are as-builts, certificate of completion & compliance, and other information for Townes at Weston Pointe. An inspection of the drainage facilities for this section has been made and the facilities were found to be complete and acceptable.

During construction, changes were made to the drain, which will alter the plans submitted with my report for this drain-dated January 13, 2005. The report was approved by the Board at the hearing held February 28, 2009. (See Drainage Board Minutes Book 8, Pages 205-206) The changes are as follows:

Structure:	Length:	Size	Material:	Up Invert:	Dn_Invert	Grade:	Changes:
605-603	48	18X11	RCAP	897.97	897.52	0.94	
604-603	272	12	RCP	898.27	897.52	0.28	2
617-616	98	12	RCP	900.44	899.45	1.01	-1
616-615a	90	15	RCP	899.45	899	0.5	
615a-615	35	18	RCP	898.9	898.29	0.29	
615-614	68	21	RCP	898.9	898.29	0.9	-3
611-610	26	36	RCP	898.94	898.65	1.12	-4
610-609	48	36	RCP	898.65	898.42	0.48	
609-608	53	36	RCP	898.42	898.28	0.26	-9
606-606a	250	18	RCP	899.4	898.8	0.24	-4
606a-606c	18	18	RCP	898.8	898.57	1.28	
606c-606d	48	30	RCP	898.57	898.4	0.35	
606d-606b	53	30	RCP	898.4	898.28	0.23	-9
603-602	48	21	RCP	897.52	897.3	0.45	12

RCP & RCAP Pipe Totals:

 G 110711	po . o.	aio.
	12	370
	15	90
	18	303
	18X11	48
	21	116
	30	101

6" SSD Totals:

Weston Pt. Drive	
	2234
Total	2234

	36	127
Total:	•	1155

The length of the drain due to the changes described above is now 3389 feet.

The non-enforcement was approved by the Board at its meeting on February 28, 2009 and recorded under instrument # 200500013398.

The following sureties were guaranteed by Washington Mutual and expired on May 28, 2005.

Bond-LC No: STB-2499 Insured For: Storm Sewers Amount: \$227,334.13

Issue Date: May 28, 2004

Bond-LC No: STB-2497

Insured For: Erosion Control

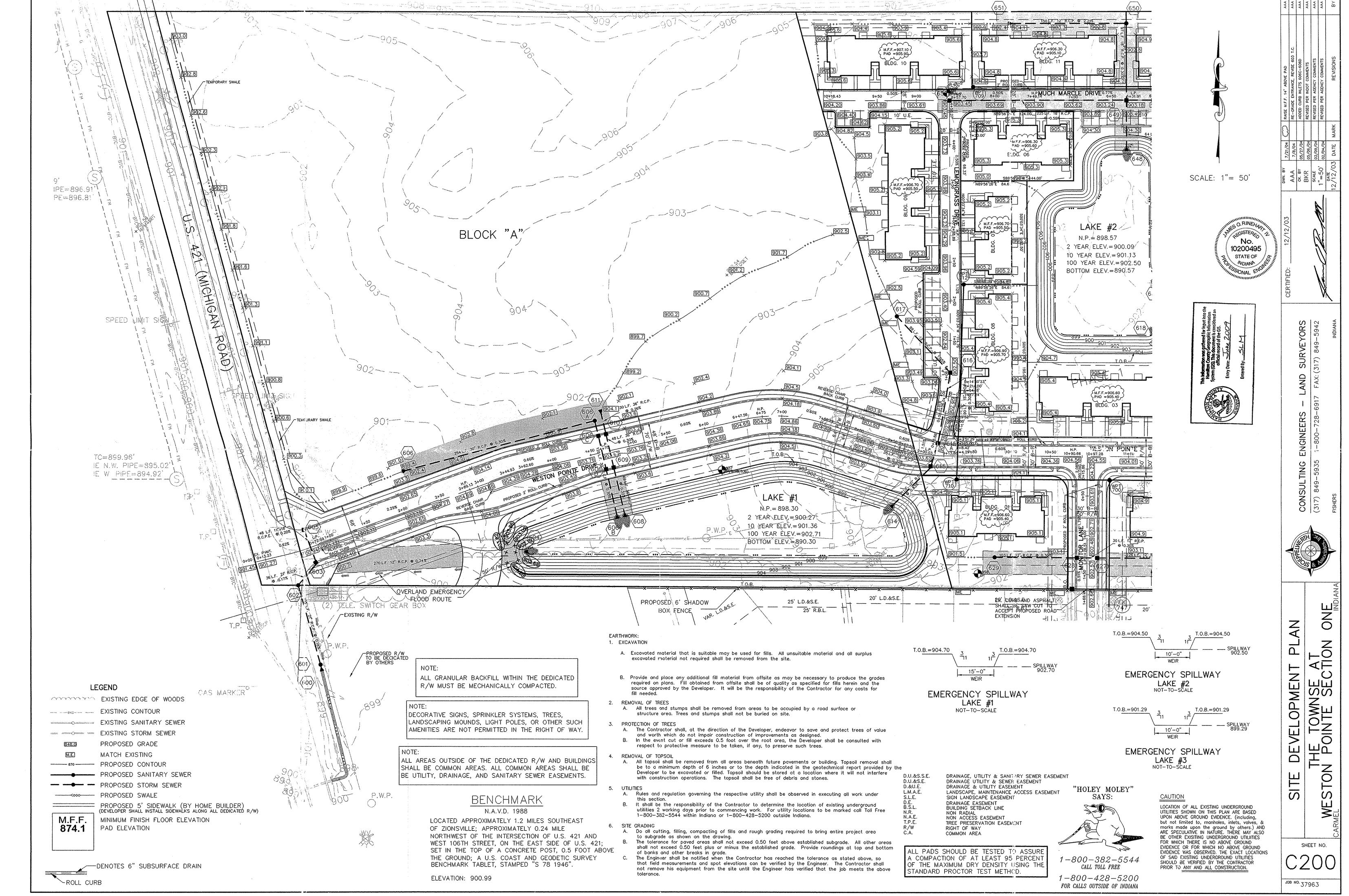
Amount: \$23,967.48 **Issue Date:** May 28, 2004

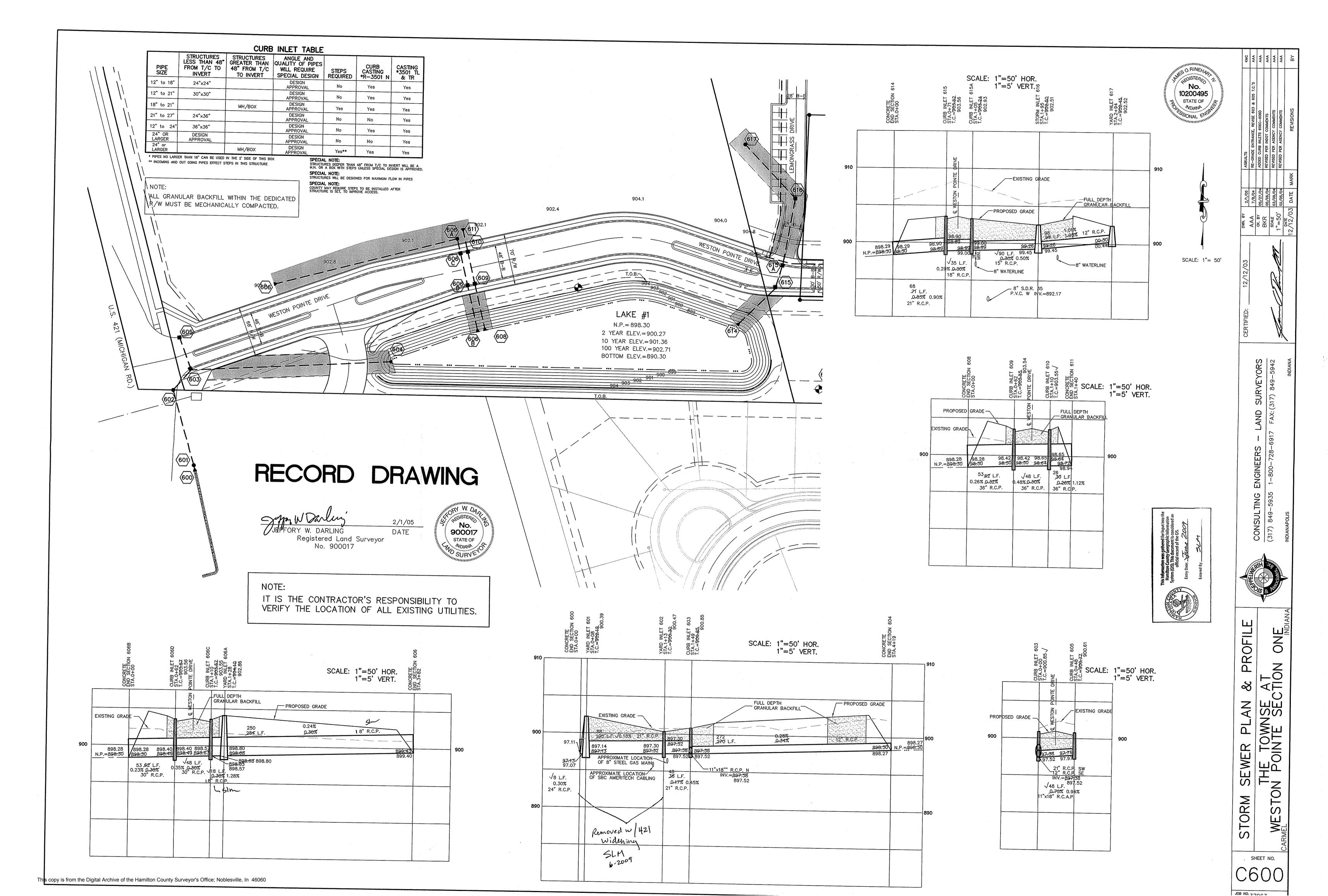
I recommend the Board approve the drain's construction as complete and acceptable.

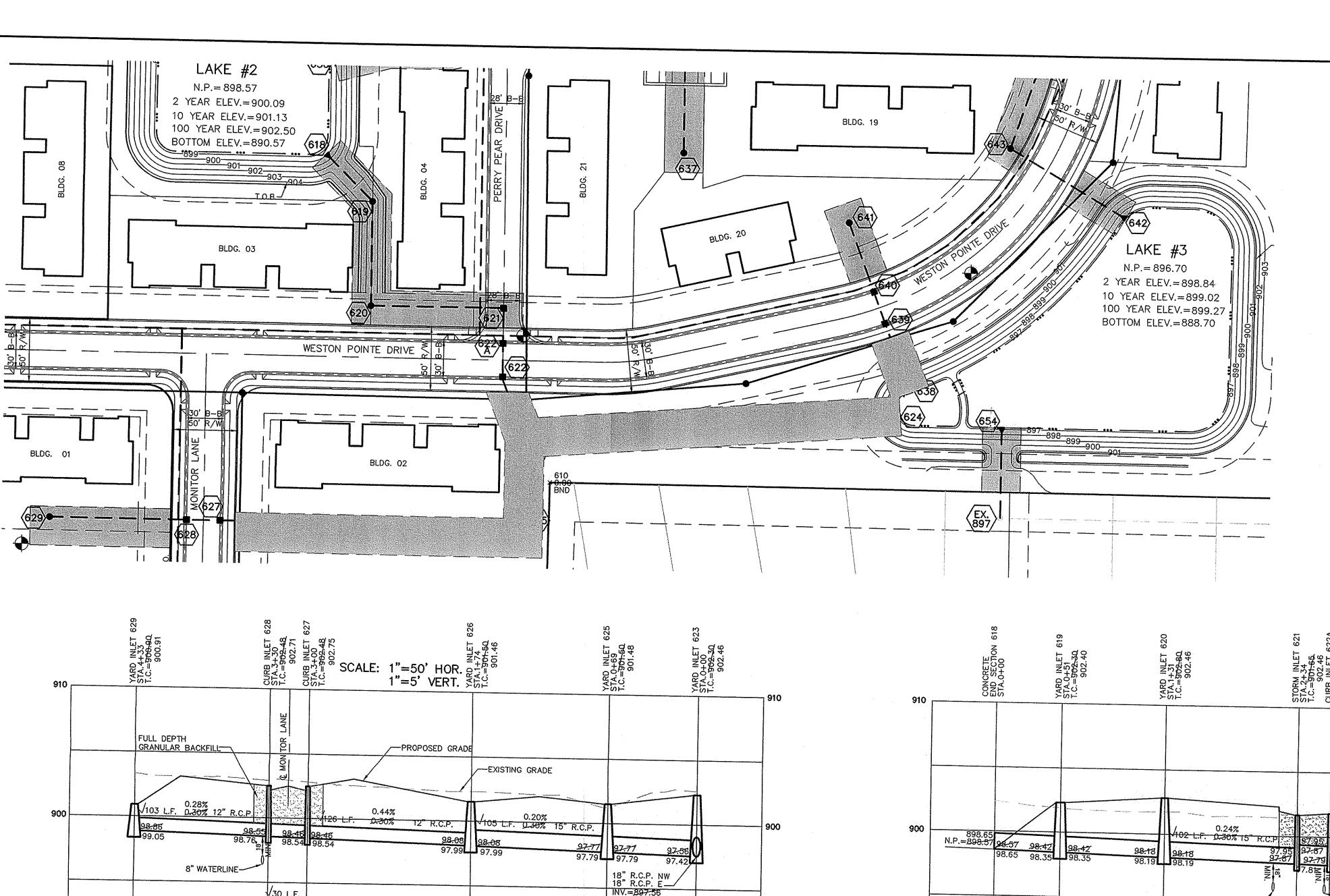
Sincerely,

Kenton C. Ward, CFM Hamilton County Surveyor

KCW/slm



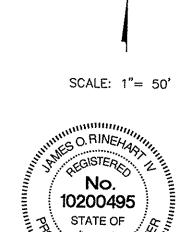




RECORD DRAWING

2/1/05 DATE Registered Land Surveyor No. 900017

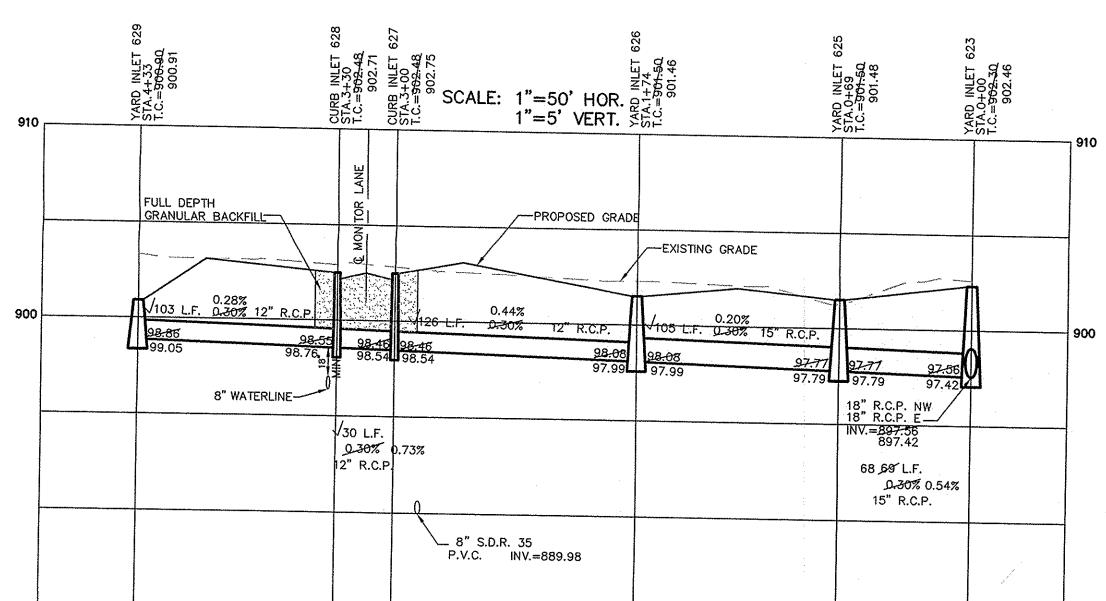


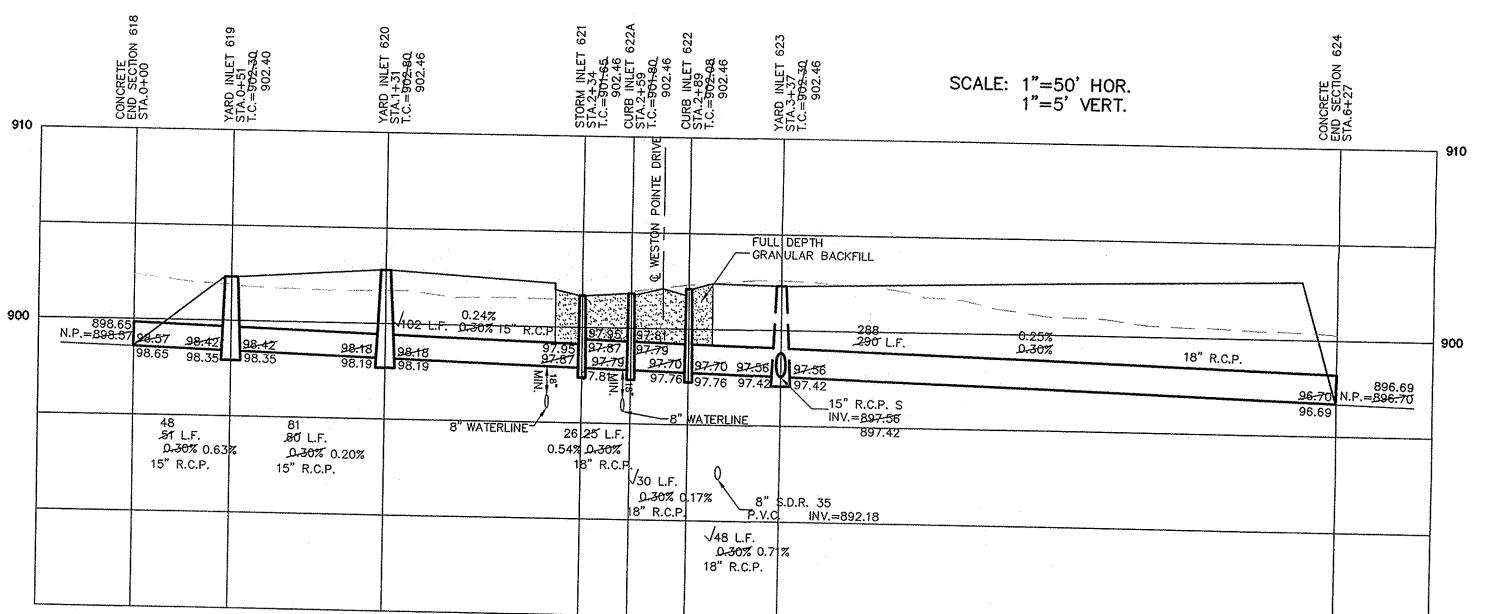


IT IS THE CONTRACTOR'S RESPONSIBILITY TO VERIFY THE LOCATION OF ALL EXISTING UTILITIES.

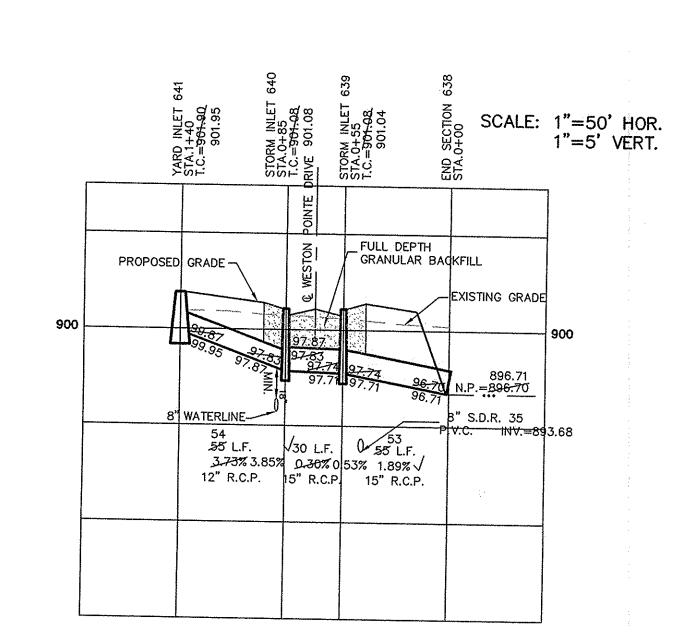
NOTE:

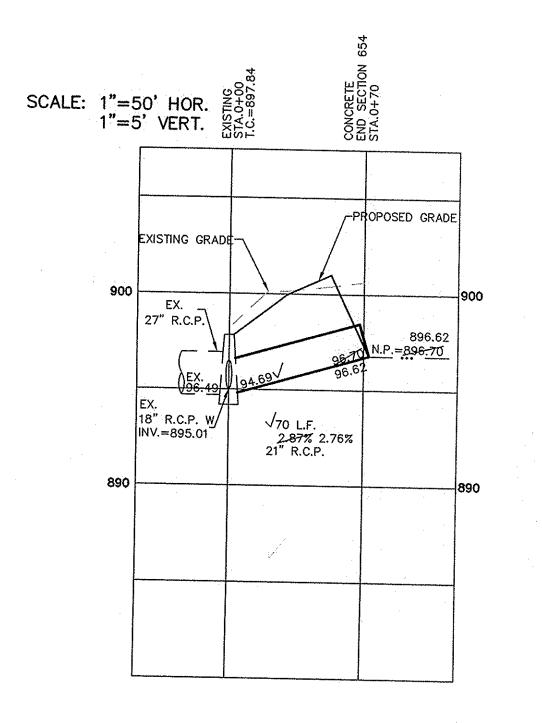
ALL GRANULAR BACKFILL WITHIN THE DEDICATED R/W MUST BE MECHANICALLY COMPACTED.





NOTE:








PIPE SIZE	STRUCTURES LESS THAN 48" FROM T/C TO INVERT	STRUCTURES GREATER THAN 48" FROM T/C TO INVERT	ANGLE AND QUALITY OF PIPES WILL REQUIRE SPECIAL DESIGN	STEPS REQUIRED	CURB CASTING *R-3501 N	CASTING *3501 TL & TR
12" to 18"	24"×24"		DESIGN APPROVAL	No	Yes	Yes
12" to 21"	30"x30"		DESIGN APPROVAL	No	Yes	Yes
18" to 21"		мн/вох	DESIGN APPROVAL	Yes	Yes	Yes
21" to 27"	24"x36"		DESIGN APPROVAL	No	No	Yes
12" to 24"	36"×36"		DESIGN APPROVAL	No	Yes	Yes
24" OR LARGER	DESIGN APPROVAL		DESIGN APPROVAL	No	No	Yes
24" or LARGER • PIPES NO LARGI		мн/вох	DESIGN APPROVAL	Yes**	Yes	Yes

** INCOMING AND OUT GOING PIPES EFFECT STEPS IN THIS STRUCTURE

SPECIAL NOTE:
STRUCTURES DEEPER THAN 48" FROM T/C TO INVERT WILL BE A M.H. OR A BOX WITH STEPS UNLESS SPECIAL DESIGN IS APPROVED. SPECIAL NOTE:
STRUCTURES WILL BE DESIGNED FOR MAXIMUM FLOW IN PIPES SPECIAL NOTE:
COUNTY MAY REQUIRE STEPS TO BE INSTALLED AFTER
STRUCTURE IS SET, TO IMPROVE ACCESS.



HE TOWNSE / POINTE SECT SEWER STON STORM

PROFILE

ON PE

LAND SURVEYORS
7 FAX: (317) 849-5942

ERS 728-6

ENGINER 1-800-

CONSULTING (317) 849-5935

SHEET NO. C601

