Source Document Log Source Document Discrepancy Log (Over)

Drain: LOMA INPUSEIAL PARK IL ORAIN

#	Main/Arm Name	Document Name	Document	Info From
$\overline{1}$	LOMA INGERSTRUCKL PARK IF -SECTION 1.		ID	Document
Ż	MRK H- DECIRNIL	SR SR	11-16-00	
	·	· · · · · · · · · · · · · · · · · · ·	1-14-93	
3		PLANS	11-12-85 7-14-93 96-0858	
├				
{	<u> </u>			
Ţ				
I				

This copy printed from the Digital Archive of the Hamilton County Surveyor's Office; One Hamilton Co. Square, Ste. 188, Noblesville, In 46060

f page of the second second

#	# With	
(Side 1) Discrepancy	Discrepancy Description
2	3	SRAND PLANE PISAGREE ON CENETILS
· · · · ·		

This copy printed from the Digital Archive of the Hamilton County Surveyor's Office; One Hamilton Co. Square, Ste. 188, Noblesville, In 46060

.

.

Drain: LOMA INDUSTRIAL PARK	<u> </u>
Improvement/Arm: Lond 1	NOUSTRIAL PARK TT - SECTOR A
Operator: J0H	Date: <u>4-13-04</u>
Drain Classification: Urb	an/Rurai Year Installed: 1987 *

GIS Drain Input Checklist

- Pull Source Documents for Scanning
- Digitize & Attribute Tile Drains
- Digitize & Attribute Storm Drains
- Digitize & Attribute SSD
- Digitize & Attribute Open Ditch
- Stamp Plans
- Sum drain lengths & Validate
- Enter Improvements into Posse
- Enter Drain Age into Posse
- Sum drain length for Watershed in Posse
- Check Database entries for errors

* Asbuilt date


JA. 4-13. N|A Jt. 470 Jt. 470 J# 4-20 7244-20 94420 077 4-20 4-20

<u>Gasb 34 Footages for Historical Cost</u> <u>Drain Length Log</u>

Drain-Improvement: LOMA INOUSTRIAL PARK TE ORMIN

		Length	Length	L on with		PREDD 6
Drain Type:	Size:		(DB Query)	Length Reconcile	Price:	Cost:
SSO	6"	850'	8501	ø	\$2.00	\$7,700.00
CMP	6"	. 401	40	ø	11.00	440.00
	12"	2.15	215'	6	14,00	3,010,00
	Z4"	30'	96'	+ 66'	50,00	4800,00
OPEN DITCH		1,530'	177/	+241'	19.55	34/623.05
CMPA	72"×44"	58'	59'	+ '	37.24	2,197,16
	72"×42"	ø	66'	+66'	37.24	2,457,84
	72×48"	ø	32'	+32'	37.24	1.191.68
						1,1 11.00
<u> </u>			·			
	Sum:	2,723	3/29'	+406'		\$50,419.73
inal Report:						
comments:						
	WORKON LENG	STAS		× sick T	"x 52" c	APALLERA
<u>PK AND AB DISAC</u>	TO FIGUR					IN ISKO

This copy printed from the Digital Archive of the Hamilton County Surveyor's Office; One Hamilton Co. Square, Ste. 188, Noblesville, In 46060



TO: Hamilton County Drainage Board

RE: Loma Industrial Park II Drain

Attached are as-builts, and other information for Loma Industrial Park II Drain. An inspection of the drainage facilities for this section has been made and the facilities were found to be complete and acceptable.

During construction, changes were made to the drain which will alter the plans submitted with my report for this drain dated November 12, 1985. The changes are as follows:

- >145 feet of six (6") inch CMP not used-this was replaced by twelve (12") inch CMP under Loma Court.
- Use Length of six (6") inch tile was increased from 650 feet to 850 feet

Revised lengths are as follows: 6 - 6" CMP 40 feet (Metal tile outlets at end of 6" tile runs) 1 N. 6" Tile 850 feet (along front of Lots 508 and from retention pond to Lots 10 & 11) 72" X 44" CMPA 58 feet (under Loma Court) 1.1 U_{0} 24" CMP 30 feet (as outlet of retention pond) 12" CMP 215 feet (under Loma Court between Lots 2 & 15, 335 -Lots 4 & 14 and Lots 1 & 16 along East R/W of Hague Road) 1530 - Open Ditch 1530 feet (includes swale from Loma Court to open ditch along West and South sides of Lot 1)


The original length of open ditch also included the detention area. The original detention area was altered to the

This copy printed from the Digital Archive of the Hamilton County Surveyor's Office; One Hamilton Co. Square, Ste. 188, Noblesville, In 46060

configuration shown on the As-Built and on the Certificate of Revision, dated October 26, 1987. Because the open ditch included the detention facility, I assume that the maintenance of this facility is included with the drain. I do not find documentation to show otherwise.

I recommend the Board approve the drains construction as complete and acceptable.

Kenton/C. Ward Hamilton County Surveyor



Noblesville, Ind. 46060 November 12, 1085

TO: Hamilton County Drainage Board

RE: Loma Industrial Park II Drain

Attached is a petition, non-enforcement request, plans, calculations, cost estimate and assessment roll, for the LOMA INDUSTRIAL PARK II DRAIN.

I have reviewed the submittals and petition and have found each to be in proper form.

I have made a personal inspection of the land described in the petition. Upon doing so, I believe that the drain is practicable; will improve the public health; benefit a public highway and be of public utility; and that the costs, damages and expenses of the proposed drain will probably be less than the benefits accuruing to the owners of land likely to be benefitted. The drain will consist of the following:

145	feet	6" CMP
650	feet	6" Tile
58	feet	72" x 44" CMPA
30	feet	24" CMP
1150	feet	Open Ditch

The total length of the drain will be 2033 feet.

I have reviewed the plans and believe the drain will benefit each lot equally. Therefore, I recommend each lot be assessed equally. I recommend a maintenance assessment of \$40.00 per lot, \$2.00 per acre for roadways. With this assessment the total annual assessment for the draining section will be \$696.50.

I recommend a hearing be set for January 13, 1986.

This copy printed from the Digital Archive of the Hamilton County Surveyor's Office, One Hamilton Co. Square, St. 188, Noblesville, In 46060 Konton C. Ward KCW/no Hamilton County Surveyor STATE OF INDIANA)) SS: COUNTY OF HAMILTON)

TO: Hamilton County Drainage Board, Noblesville, Indiana % County Surveyor, Courthouse, Noblesville, Indiana

In the matter of Loma Industra Subdivision, Drain Petition. Section

Petitioner is the owner of all lots in the land affected by the proposed new regulated drain. The drainage will affect various lots in <u>Loma</u> <u>INDUSTRIAL PARIX II</u>, a subdivision in Hamilton County, Indiana. The general route of such drainage shall be in existing easements and along public roads as shown in the plans on file in the Surveyor's Office.

Petitioner believes that the cost, damages and expenses of the proposed improvement will be less than the benefits which will result to the owners of the land likely to be benefited thereby. Petitioner believes the proposed improvement will: .

- (a) improve public health
- (b) benefit a public street
- (c) be of public utility

Petitioner agrees to pay the cost of construction of the drainage system and requests periodic maintenance assessments by the Board thereafter. The Petitioner also agrees to the following:

 To provide the Drainage Board a Performance Bond for the portion of the drainage system which will be made a regulated drain. The bond will be in the amount of 100% of the Engineers estimate. The bond will be in effect until construction of 100% of the system is completed and so certified by the Engineer.

- 2. The Petitioner shall retain the Engineer throughout the construction phase. At completion of the project the Petitioners Engineer shall certify that the drainage system which is to be maintained as a regulated drain has been constructed as per construction plans.
- 3. The Petitioner shall request all changes from the approved plan prior to implementation of the change. All changes shall be documented and given to the Surveyor to be placed in the Drain file.
- 4. The Petitioner shall instruct his Engineer to provide a a reproducable print on a 24" x 36" mylar of the final design of the Drainage System. This shall be submitted prior to the release of the Performance Bond.
- 5. The Petitioner shall comply with the Erosion Control Plan as specified on the construction plans. Failure to comply with the Erosion Control Plan shall be determined by the Board as being an obstruction to the drainage system. The Surveyor shall immediately install or repair the needed measures as per IC 36-9-27-46.

The Petitioner further requests that the Drain be classified as an Urban Drain.

PRINTED

SIGNED

	PRI	INTE	D NA	AME			
 RECORDED	OWNER	(S)	OF	LAND	INVO	LVED	
DATE				· .	-	_,19_	

BEFORE THE HAMILTON COUNTY DRAINAGE BOARD IN THE MATTER OF THE

Loma Industrial Park II DRAIN

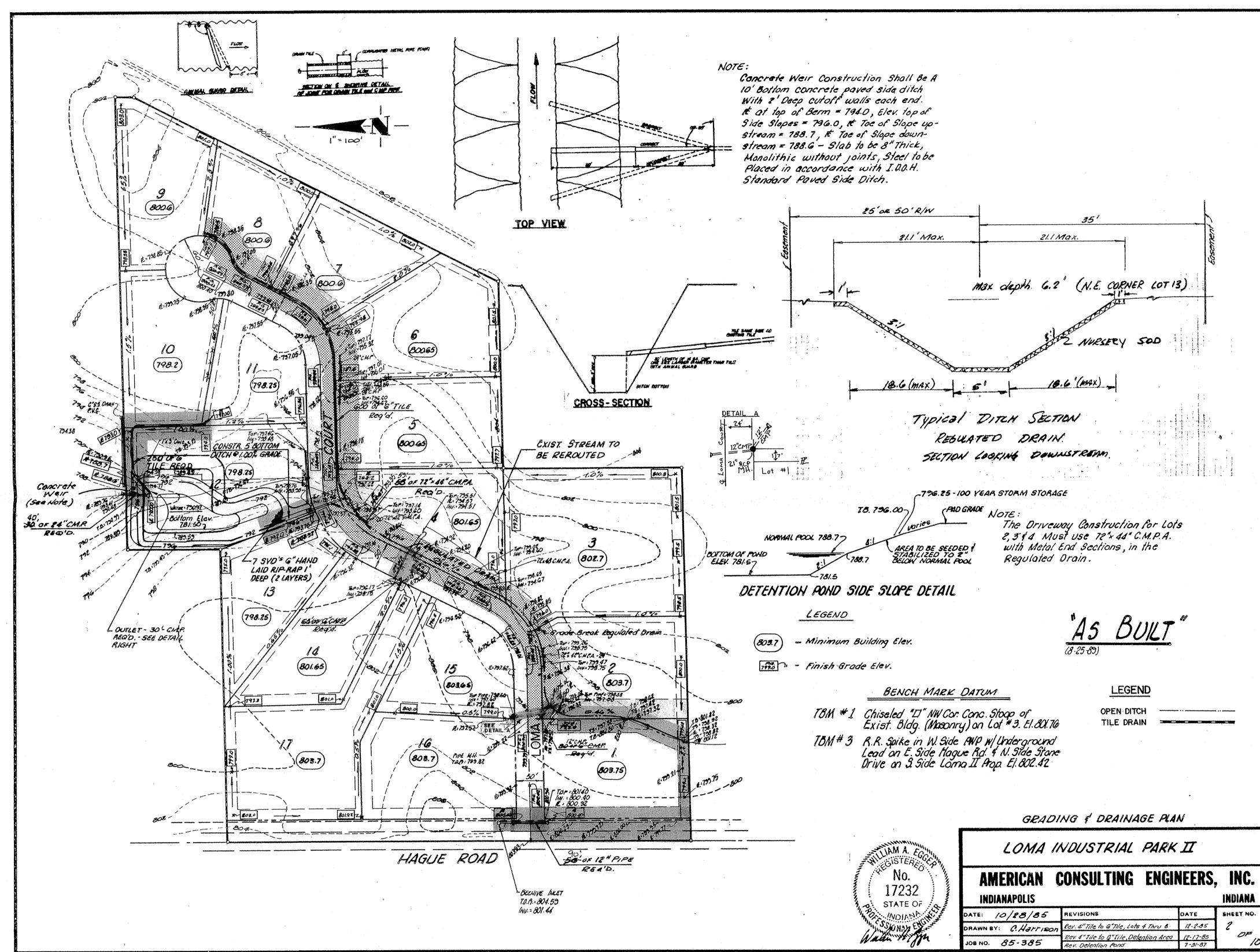
NOTICE

Notice is hereby given pursuant to Section 405 of the 1965 Indiana Drainage Code that this Board, prior to final adjournment has issued an order adopting the Schedule of Assessments, filed the same and made public announcement thereof at the hearing and ordered publication. If judicial review of the findings and order of the Board is not requested pursuant to Article Eight of this Code within twenty (20) days from the date of this publication, the order shall become conclusive.

HAMILTON COUNTY DRAINAGE BOARD

MU ATTES<u>T</u> : Nancy Ellen Ofdham-Secretary

One Time Only



This copy printed from the Digital Archive of the Hamilton County Surveyor's Office; One Hamilton Co. Square, Ste. 188, Noblesville, In 46060

TELEDYNE POST

- 1997 -

Rev. G"55D(Tile), Detention Area f Detention Area Easement, Add Debils 10-26-87

INDIANA

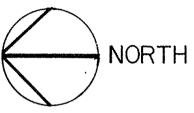
SHEET NO.

OP

10

See.



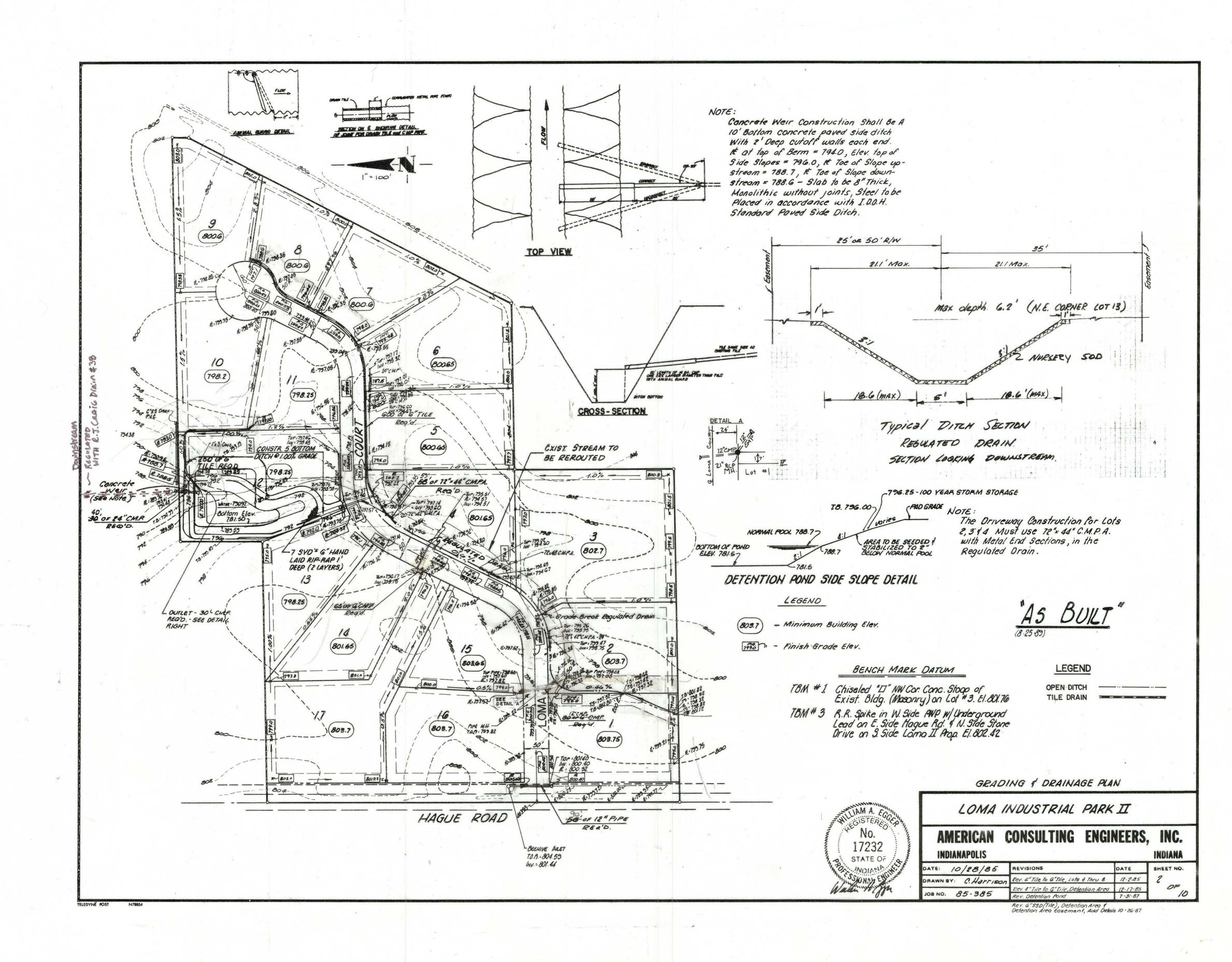


SCALE $|^{11} = 100^{11}$

DETAILED BY; ANNE DOSS BRANT KERCHEVAL 5/28/92 APPROVED BY: the C. Wr.

HAMILTON COUNTY SURVEYOR

This information was gathered for input into the Harrilton County Geographical Information System. This document is considered an official record of the GIS. Entry Date: 4-20-04 8 2 3 Entered by: JDH



This copy printed from Digital Archive of the Hamilton County Surveyor's Office; One Hamilton Co. Square, Ste., Noblesville, In 46060

LOMA INDUSTRIAL PARK II DRAIN



SCALE |" = 100"

DETAILED BY; ANNE DOSS BRANT KERCHEVAL 5/28/92 APPROVED BY: <u>Jut C.M.</u> HAMILTON COUNTY SURVEYOR