

Kenton C. Ward, CFM Surveyor of Hamilton County Phone (317) 776-8495 Fax (317) 776-9628 Suite 188 One Hamilton County Square Noblesville, Indiana 46060-2230

April 7, 2015

To: Hamilton County Drainage Board

Re: Clara Knotts Regulated Drain Delaware Street/Washington Blvd Arm

Attached are the petition, plans, drainage shed map and schedule of assessments for the construction of the Delaware Street/Washington Blvd Arm to the Clara Knotts Regulated Drain. This drain was petitioned for by the Hamilton County Commissioners. The petition was referred to the Surveyor for report by the Drainage Board September 12, 2011 (Hamilton County Drainage Board Minutes Book 13, Page 554). I have reviewed the petition and found it to be in proper form.

I have made a personal inspection of the land described in the petition. Upon doing so, I believe that the drain is practicable, will improve the public health, benefit a public highway and be of public utility; and that the costs, damages and expenses of the proposed drain will probably be less than the benefits accruing to the owners of land likely to be benefited.

Plans being used are Sheets 1, 8, 9, 12 & 16 of the plans by Weihe Engineering dated December 10, 1987. These are part of Phase II of the Clara Knotts Reconstruction, which was dismissed at hearing on June 5, 1989.

The project will provide drainage for the north end of Delaware Street and all of Washington Blvd. This project will be installed within the existing rights-of-way of Delaware Street, Washington Blvd and drainage easements purchased from homeowners for the express purpose of installing this drainage system.

 Station 9+56 At Station 9+56 a manhole structure with beehive inlet will be placed in the centerline of the west sideditch of Delaware Street. The project will proceed to the east with 30 feet of 30 inch RCP placed in the platted right-of-way of Delaware Street. A manhole structure with beehive inlet will be installed to the centerline of the east sideditch of Delaware Street at Station 9+86. Station 9+86 The project will continue east being placed in easements purchased from homeowners. 218 feet of 30 inch RCP will be installed to a manhole structure with beehive inlet that will be located in the centerline of the west sideditch of Washington Blvd at Station 12+04. Station 12+04 The project will proceed north along the centerline of the west sideditch and within the existing platted right-of-way of Washington Blvd with 450 feet of 24 inch RCP to a point where a manhole structure with beehive inlet will be installed at Station 16+54. Station 16+54 The project will continue north along the west right-of-way of Washington Blvd with 423 feet of 24 inch RCP to a point where a manhole structure with bechive inlet will be installed in the centerline of the west sideditch of Washington Blvd at Station 20+77. Station 20+77 The project will then proceed west, being placed in easements purchased from homeowners, with 253 feet of 15 inch RCP to the east right-of-way of Delaware Street where a manhole structure with bechive inlet will be installed in the centerline of the east sideditch of Delaware Street at Station 23+30. Station 16+54 At the beehive structure located at Station 16+54, 35 feet of 11 lich RCP to the west side of Delaware Street where a manhole structure with a beehive inlet will be installed in the centerline of the east side ditch at Station 23+50. Station 20+77 At the beehive structure located at Station 20+77, 35 feet of 21 linch RCP will be installed to the east side of Washington Blvd to a point where a manhole structure with a beehive inl	Station 6+42. (Approximate)	The project will begin on the east side of Pennsylvania Street at an existing 30 inch RCP installed by Carmel's upgrade of Pennsylvania Street. This 30 inch RCP was stubbed out of manhole #55 to allow for this project to be completed. 314 feet of 30 inch RCP will be connected and extended east to manhole #56 at Station 9+56. The project will proceed to the east and be placed in easements purchased from homeowners to the platted right-of-way of Delaware Street.
 Structure 57 homeowners. 218 feet of 30 inch RCP will be installed to a manhole structure with beehive inlet that will be located in the centerline of the west sideditch of Washington Blvd at Station 12+04. Station 12+04 The project will proceed north along the centerline of the west sideditch and within the existing platted right-of-way of Washington Blvd with 450 feet of 24 inch RCP to a point where a manhole structure with beehive inlet will be installed at Station 16+54. Station 16+54 The project will continue north along the west right-of-way of Washington Blvd with 423 feet of 24 inch RCP to a point where a manhole structure with beehive inlet will be installed in the centerline of the west sideditch of Washington Blvd at Station 20+77. Station 20+77 The project will then proceed west, being placed in easements purchased from homeowners, with 253 feet of 15 inch RCP to the east right-of-way of Delaware Structure 51 Station 23+30 The project will proceed west with 35 feet of 12 inch RCP to the west side of Delaware where a manhole structure with a beehive inlet will be installed in the centerline of the west side of Mashington Blvd at Station 23+30. Station 16+54 At the beehive structure located at Station 16+54, 35 feet of 18 inch RCP will be installed to the east side of Washington Blvd to a point where a manhole structure with a beehive inlet will be installed in the centerline of the west side of Washington Blvd to a point where a manhole structure with a beehive inlet will be installed to the east side of Washington Blvd to a point where a manhole structure with a beehive inlet will be installed in the centerline of the east side of Washington Blvd to a point where a manhole structure with a beehive inlet will be installed in the centerline of the east side of Washington Blvd to a point where a manhole structure with a beehive inlet will be installed in the centerline of the east side of Washington Blvd to a point where a manhole structure with a b		centerline of the west sideditch of Delaware Street. The project will proceed to the east with 30 feet of 30 inch RCP placed in the platted right-of-way of Delaware Street. A manhole structure with beehive inlet will be installed to the
 Structure 78 within the existing platted right-of-way of Washington Blvd with 450 feet of 24 inch RCP to a point where a manhole structure with beehive inlet will be installed at Station 16+54. Station 16+54 The project will continue north along the west right-of-way of Washington Blvd with 423 feet of 24 inch RCP to a point where a manhole structure with beehive inlet will be installed in the centerline of the west sideditch of Washington Blvd at Station 20+77 Station 20+77 The project will then proceed west, being placed in easements purchased from homeowners, with 253 feet of 15 inch RCP to the east right-of-way of Delaware Street where a manhole structure with beehive inlet will be installed in the centerline of the east sideditch of Delaware Street at Station 23+30. Station 23+30 The project will proceed west with 35 feet of 12 inch RCP to the west side of Delaware where a manhole structure with a beehive inlet will be installed in the centerline of the west side ditch at Station 23+65 (Structure 54). Station 16+54 At the beehive structure located at Station 16+54, 35 feet of 18 inch RCP will be installed to the east side of Washington Blvd to a point where a manhole structure with a beehive inlet will be installed to the east side of Washington Blvd to a point where a manhole structure with a beehive inlet will be installed to the east side of Washington Blvd to a point where a manhole structure with a beehive inlet will be installed to the east side of Washington Blvd to a point where a manhole structure with a beehive inlet will be installed to the east side of Washington Blvd to a point where a manhole structure with a beehive inlet will be installed in the centerline of the east side of Washington Blvd to a point where a manhole structure with a beehive inlet will be installed in the centerline of the east side of Washington Blvd to a point where a manhole structure with a beehive inlet will be installed in the centerline of the east side of Washington Blvd		homeowners. 218 feet of 30 inch RCP will be installed to a manhole structure with beehive inlet that will be located in the centerline of the west sideditch of
 Structure 49 with 423 feet of 24 inch RCP to a point where a manhole structure with beehive inlet will be installed in the centerline of the west sideditch of Washington Blvd at Station 20+77. Station 20+77 The project will then proceed west, being placed in easements purchased from homeowners, with 253 feet of 15 inch RCP to the east right-of-way of Delaware Street where a manhole structure with beehive inlet will be installed in the centerline of the east sideditch of Delaware Street at Station 23+30. Station 23+30 The project will proceed west with 35 feet of 12 inch RCP to the west side of Delaware where a manhole structure with a beehive inlet will be installed in the centerline of the west side ditch at Station 23+65 (Structure 54). Station 16+54 At the beehive structure located at Station 16+54, 35 feet of 18 inch RCP will be installed to the east side of Washington Blvd to a point where a manhole structure with a beehive inlet will be installed in the centerline of the east side of Washington Blvd to a point where a manhole structure with a beehive inlet will be installed in the centerline of the east side of Washington Blvd to a point where a manhole structure with a beehive inlet will be installed in the centerline of the east side of Washington Blvd to a point where a manhole structure with a beehive inlet will be installed in the centerline of the east side of Washington Blvd to a point where a manhole structure with a beehive inlet will be installed in the centerline of the east side of Washington Blvd to a point where a manhole structure with a beehive inlet will be installed in the centerline of the east side of Washington Blvd to a point where a manhole structure with a beehive inlet will be installed in the centerline of the east side of Washington Blvd to a point where a manhole structure with a beehive inlet will be installed in the centerline of the east side 		within the existing platted right-of-way of Washington Blvd with 450 feet of 24 inch RCP to a point where a manhole structure with beehive inlet will be
 Structure 51 homeowners, with 253 feet of 15 inch RCP to the east right-of-way of Delaware Street where a manhole structure with bechive inlet will be installed in the centerline of the east sideditch of Delaware Street at Station 23+30. Station 23+30 The project will proceed west with 35 feet of 12 inch RCP to the west side of Delaware where a manhole structure with a beehive inlet will be installed in the centerline of the west side ditch at Station 23+65 (Structure 54). Station 16+54 At the beehive structure located at Station 16+54, 35 feet of 18 inch RCP will be installed to the east side of Washington Blvd to a point where a manhole structure with a beehive inlet will be installed in the centerline of the east side of Washington Blvd to a point where a manhole structure 52 installed to the east side of Washington Blvd to a point where a manhole structure with a beehive inlet will be installed in the centerline of the east side of Washington Blvd to a point where a manhole structure with a beehive inlet will be installed in the centerline of the east side of Washington Blvd to a point where a manhole structure with a beehive inlet will be installed in the centerline of the east side of Washington Blvd to a point where a manhole structure with a beehive inlet will be installed in the centerline of the east side of Washington Blvd to a point where a manhole structure with a beehive inlet will be installed in the centerline of the east side 		with 423 feet of 24 inch RCP to a point where a manhole structure with beehive inlet will be installed in the centerline of the west sideditch of Washington Blvd
 Structure 53 Delaware where a manhole structure with a beehive inlet will be installed in the centerline of the west side ditch at Station 23+65 (Structure 54). Station 16+54 At the beehive structure located at Station 16+54, 35 feet of 18 inch RCP will be installed to the east side of Washington Blvd to a point where a manhole structure with a beehive inlet will be installed in the centerline of the east side ditch. Station 20+77 At the beehive structure located at Station 20+77, 35 feet of 21 inch RCP will be installed to the east side of Washington Blvd to a point where a manhole structure 52 		homeowners, with 253 feet of 15 inch RCP to the east right-of-way of Delaware Street where a manhole structure with beehive inlet will be installed in the
 Structure 50 installed to the east side of Washington Blvd to a point where a manhole structure with a beehive inlet will be installed in the centerline of the east side ditch. Station 20+77 At the beehive structure located at Station 20+77, 35 feet of 21 inch RCP will be installed to the east side of Washington Blvd to a point where a manhole structure with a beehive inlet will be installed in the centerline of the east side 	PERCENT AND	Delaware where a manhole structure with a beehive inlet will be installed in the
Structure 52 installed to the east side of Washington Blvd to a point where a manhole structure with a beehive inlet will be installed in the centerline of the east side		installed to the east side of Washington Blvd to a point where a manhole structure with a beehive inlet will be installed in the centerline of the east side
		installed to the east side of Washington Blvd to a point where a manhole structure with a beehive inlet will be installed in the centerline of the east side

2

The roadside ditches along Delaware Street and Washington Blvd. where the new storm sewer will be installed will be re-graded and new drive culverts installed. The remaining sections of roadside ditch will not be re-graded with this project. The proposed inlets will provide an outlet for future re-grading of these ditches by the Hamilton County Highway Department at a later date.

According to FEMA Flood Insurance Rate Map Number 18057C0209F dated November 19, 2014, this area is not within floodplain.

This proposed extension will affect the tracts listed on the attached drainage shed & assessment roll.

The driveways of the following homeowners will be affected by the construction:

James & Linda Bushre: Arthur Lee & Colleen Brannon: Thomas L. Caldwell: Robert D. Marshall: Kathleen A. Trittipo: Mary Ellen Garber: PNC Bank: Eric D. Lee: Marla Steed: 10335 Delaware Street N 10500 Washington Blvd 10510 Washington Blvd 10520 Washington Blvd 10530 Washington Blvd 10540 Washington Blvd 10550 Washington Blvd 10560 Washington Blvd 10570 Washington Blvd

The storm sewer is to be constructed in easements obtained by the City of Carmel (1) and the Hamilton County Drainage Board (9) and by platted easement (1) through the following parcels:

30 feet off the north end of Parcel Number 16-13-11-02-15-001.000, owned by Schneider Management Corp, Easement Instrument Number 2008013664; (Easement obtained by City of Carmel.)

25 feet off the north side of Parcel Number 17-13-11-02-15-002.000, owned by Gabriel D. Focke, Easement Instrument Number 2011044201 (Now owned by Nicholas Carter); 5 feet off the south side of Parcel Number 17-13-11-02-01-016.000, owned by Scott C. & Kristina A. Brannan, Easement Instrument Number 2011047867;

15 feet off the south side of Parcel Number 17-13-11-02-02-014.000, owned by Ryan A. & Heather D. Micheel, Easement Instrument Number 2014030303;

15 feet off the north side of Parcel Number 17-13-11-02-15-003.000, owned by James N. & Linda N. Bushre, Easement Instrument Number 2014033098;

15 feet off the south side of Parcel Number 17-13-11-02-02-013.000, owned by Arthur Lee III & Colleen Brannon, Easement Instrument Number 2014033097;

30 feet through the middle of Parcel Number 17-13-11-02-02-005.000, owned by Paul J. Fessel, Easement Number 2014040959; (15 feet off the south side of Lot Number 4 & 15 feet off the north side of Lot Number 5 in Washington Boulevard Meadows)

15 feet off the north side of Parcel Number 17-13-11-02-02-021.000, owned by George & Alvina M. Dellinger, Easement Instrument Number 2013059659.

15 feet off the south side of Parcel Number 17-13-11-02-02-022.000, owned by Brenda Marshall, Easement Instrument Number 2013059658.

An existing platted drainage easement on Parcel Number 17-13-11-02-17-006.000, owned by Bradley D. & Julie R. Carnes, and recorded as a drainage easement 20 feet in width off the north side of Lot 6 in Foxwood Section One. Foxwood Section One Plat - Instrument Number 1993009843.

The associated costs in acquiring these easements are as follows:

Appraisal Fees

Item

		Juday Appraisal Services			\$ 2,550.00
		Burrell Appraisal Service			\$ 1,200.00
		2 m · · · · · · · · · · · · · · · · · ·			\$ 3,750.00
Amount	paid for ease	ements			
		Brannan, Scott & Kristina			\$ 2,500.00
		Brannon, Arthur & Colleer	1 2	6	\$ 5,400.00
		Bushre, James & Linda			\$ 3,100.00
		Dellinger, George & Alvin	a		\$ 8,800.00
		Fessel, Paul			\$ 8,500.00
		Focke, Gabriel			\$ 17,555.00
		Marshall, Brenda			\$ 11,600.00
		Micheel, Ryan & Heather			\$ 3,100.00
		un de la constantinación			\$ 60,555.00
Total cos	t to acquire e	easements	2		\$ 64,3 <mark>0</mark> 5.00
The drain	n will consist	of:	×		
3	0" RCP	562 ft.	24" RCP	873 ft.	
. 2	1" RCP	35 ft.	18" RCP	35 ft.	
1	5" RCP	253 ft.	12" RCP	35 ft.	
9	Manhole St	ructures			
The tota	l length of ne	ew drain will be 1,793.00 fee	it.		
The cost	estimate for	this work is as follows:			
		Quantity	Unit Price		Total Cost
CP		562 LF	\$ 65.00 LF		\$ 36,530.00

30" RCP	562 LF	\$ 65.00 LF	\$
24" RCP	873 LF	\$ 47.50 LF	\$
21" RCP	35 LF	\$ 44.00 LF	\$

4

41,467.50

1,540.00

18" RCP	35 LF	\$ 38.00 LF	\$ 1,330.00
15" RCP	253 LF	\$ 33.00 LF	\$ 8,349.00
12" RCP	35 LF	\$ 30.50 LF	\$ 1,067.50
C4 Manhole Structures	9 EA	\$ 5,000.00 EA	\$ 45,000.00
Nenah 4342 w/ring or equal	9 EA	\$ 395.00 EA	\$ 3,555.00
Clearing	1 LS	\$15,140.49 LS	\$ 15,140.49
Stone Backfill	1,250 TONS	\$ 22.00 TON	\$ 27,500.00
Driveway Cuts including CMP	8 EA	\$ 2,500.00 EA	\$ 20,000.00
Roadway Cuts	4 EA	\$ 5,000.00 EA	\$ 20,000.00
Erosion Protection	1 LS	\$10,000.00 LS	\$ 10,000.00
Construction Staking	1 LS	\$12,500.00 LS	\$ 12,500.00
Grading & Seeding	1 LS	\$ 6,850.00 LS	\$ 6,850.00
Mailbox Replacement	9 EA	\$ 500.00 EA	\$ 4,500.00
Removal & Replacement			
of Bike Path on Pennsylvania	1 LS	\$ 2,500.00 LS	\$ 2,500.00
	CONST	RUCTION COSTS	\$257,829.49
	itingency	38,674.42	

15% Contingency	38,674.42
Construction Subtotal	\$296,503.91
EASEMENT ACQUISITION	\$ 64,305.00
TOTAL	\$360,808.91

In an effort to offset the cost to the homeowners the Surveyor's Office has applied for and received a Community Development Block Grant from HUD. The grant is for \$204,481.

Results of applying for said grant have been an increase in the cost of the construction of \$64,305.00 and not being able to assess the benefited owners in the watershed.

In my opinion, the maintenance fund balance for the Clara Knotts Drain (#210) is in excess of the amount reasonably needed in that fund for maintenance work in the foreseeable future; therefore, I recommend that 75% of this balance be transferred to this reconstruction fund. The maintenance fund transfer is as outlined in I.C. 36-9-27-45.5. The current maintenance fund balance for Clara Knotts is \$109,180.54 and \$81,885.41 will be transferred for this project.

Per IC 36-9-27-71, the costs for the sections of drain crossing under Washington Blvd. and Delaware Street shall be billed to the Hamilton County Highway. Those costs are as follows:

Item	Quantity	Uni	it Price	То	tal Cost
30" RCP	30 LF	\$	65.00 LF	\$	1,950.00
21" RCP	35 LF	\$	44.00 LF	\$	1,540.00
18" RCP	35 LF	\$	38.00 LF	\$	1,330.00

5

12" RCP C4 Manhole Structures Nenah 4342 w/ring or equal Roadway Cuts	35 LF 9 EA 9 EA 4 EA	\$	30.50 LF 5,000.00 EA 395.00 EA 5,000.00 EA	\$ 1,067.50 \$ 45,000.00 \$ 3,555.00 \$ 20,000.00
Highway Constructions Costs				\$ 74,442.50
The costs for this project will b	be covered as	follows		
Maintenance Fund Transfer				\$ 81,885.41
Community Development Bloe Hamilton County Highway	ck Grant		Total	\$204,481.00 <u>\$74,442.50</u> \$360,808.91

I have reviewed the drainage shed for the Clara Knotts Drain and upon considering each parcel individually; I believe that each parcel within the sub-area of the drainage shed will have equal benefits, by land use, as provided by the drain. I believe that no damages will result to landowners by the construction of this drain.

I believe this proposed drain meets the requirements for Urban Drain classification as set out in IC 36-9-27-67 to 69. Therefore this drain shall be designated as an Urban Drain.

I recommend the Board set a hearing for this proposed drain for May 26, 2015.

Sincerely

Kenton C / Ward, CFM Hamilton County Surveyor

KCW/pll

6

STATE OF INDIANA)) SS: COUNTY OF HAMILTON) IN THE MATTER OF THE EXTENSION OF AN ARM

OF THE CLARA KNOTTS DRAIN



SEP 1 2 2011

PETITON TO THE HAMILTON COUNTY DRAINGE BOARD

The undersigned, Board of Commissioners of Hamilton County ("the Petitioner"), petitions the Hamilton County Drainage Board ("the Board") for an extension of the Clara Knotts Drain ("the Drain") and in support of that Petition would show the Board as follows:

- 1. The Board of Commissioners of Hamilton County is the executive branch and legislative branch of Hamilton County, Indiana.
- The Petitioner is responsible for the maintenance of Washington Boulevard and Delaware Street, between 106th Street and 103rd Street in Clay Township, Hamilton County, Indiana ("the Streets").
- 3. There are substantial drainage problems within the area to be served by the extension of the Drain, including standing water in the Streets and in the yards of residents who are anticipated to be benefited by the extension of the Drain.
- 4. The route of the extension of the Drain is shown on Exhibit A.
- 5. A list of the parcels of land which the County believes will be affected by the construction of the extension of the Drain including the name and address of the owners of the parcels is attached as Exhibit B.
- 6. All of the parcels of real estate affected by the project are already assessed for maintenance as part of the Clara Knotts watershed.
- 7. The purpose of this Petition is:

a. To approve the route of the proposed extension of the Drain to enhance drainage serving the parcels which are listed on Exhibit B.

b. To accept as part of the Drain, the Drainage Easements dedicated, or to be dedicated, which are necessary to construct the extension of the Drain.

c. To consider and evaluate the report of the Hamilton County Surveyor ("the Report") to be prepared and submitted to the Board concerning the reconstruction of the Drain, including such alternatives and schedule of assessments as may reasonably benefit the roads and parcels of land to be benefitted.

- 8. In the opinion of the Petitioner, the cost, damages, and expenses of the proposed extension and reconstruction of the Drain will be substantially less than the benefits accruing to the owners of land likely to be benefited by the extension of the Drain.
- 9. The Petitioner believes that the extension and reconstruction of the Drain will improve public health by reducing the amount of standing water in the Streets and residential lots benefited by the extension of the Drain.
- 10. The Petitioner believes the extension of the Drain will benefit the Streets and be of public utility.
- The attorney representing the Petitioner in this Drainage Petition will be Michael
 A. Howard, the County Attorney.
- 12. The Petitioner agrees to pay the cost of the notices and any legal costs, if this Petition is dismissed.

WHEREFORE, the Petitioner requests that this Petition be filed with the Hamilton County Surveyor; that the Hamilton County Surveyor examine the Petition and mark it as filed and that the Hamilton County Drainage Board order the Surveyor to file a preliminary report with the Drainage Board pursuant to Indiana Code 36-9-27-55.

This Petition is approved this 12th day of September, 2011.

BOARD OF COMMISSIONERS OF HAMILTON.COUN

Christine Altman

Steven A. Hol

ATTEST:

Steven C. Dillinger

ale Dawn Coverdale, Auditor

STATE OF INDIANA

) ss: COUNTY OF HAMILTON) BEFORE THE HAMILTON COUNTY DRAINAGE BOARD NOBLESVILLE, INDIANA

IN THE MATTER OF THE RECONSTRUCTION OF THE Clara Knotts Regulated Drain, Delaware Street/Washington Boulevard Arm

FINDINGS AND ORDER FOR RECONSTRUCTION

The matter of the proposed Reconstruction of the Clara Knotts Regulated Drain, Delaware Street/Washington Boulevard Arm came before the Hamilton County Drainage Board for hearing on May 26, 2015, on the Reconstruction Report consisting of the report and the Schedule of Damages and Assessments. The Board also received and considered the written objection of an owner of certain lands affected by the proposed Reconstruction, said owner being:

Evidence was heard on the Reconstruction Report and on the aforementioned objections.

The Board, having considered the evidence and objections, and, upon motion duly made, seconded and unanimously carried, did find and determine that the costs, damages and expenses of the proposed Reconstruction will be less than the benefits accruing to the owners of all land benefited by the Reconstruction.

The Board having considered the evidence and objections, upon motion duly made, seconded and unanimously carried, did adopt the Schedule of Assessments as proposed, subject to amendment after inspection of the subject drain as it relates to the lands of any owners which may have been erroneously included or omitted from the Schedule of Assessments.

The Board further finds that it has jurisdiction of these proceedings and that all required notices have been duly given or published as required by law.

Wherefore, it is ORDERED, that the proposed Reconstruction of the Clara Knotts Regulated Drain, Delaware Street/Washington Boulevard Arm be and is hereby declared established.

Thereafter, the Board made inspection for the purpose of determining whether or not the lands of any owners had been erroneously included or excluded from the Schedule of Assessments. The Board finds on the basis of the reports and findings at this hearing as follows:

DRAINAGE BOARD PRESTI

ATTEST Secretary

OFFICE OF HAMILTON COUNTY DRAINAGE BOARD April 24, 2015

Notice of Hearing on Reconstruction & Schedule of Assessments and Damages on the Clara Knotts Drain, Delaware Street / Washington Blvd Arm.

Lee, Eric D 10560 WASHINGTON BLVD Indianapolis, IN 46280

Under the Indiana Drainage Code, all land which drains directly, or indirectly, may be assessed for either maintenance cost or reconstruction cost within the drain. In making the calculation for each parcel, the Drainage Board must calculate the percentage of the cost attributable to each parcel of land benefitted. The Drainage Board has received a reconstruction report and schedule of assessments which affects your land. The purpose of the reconstruction project is to perform work which will substantially improve the drainage for the entire watershed served by the drain.

You are hereby notified that the reconstruction report of the County Surveyor and the schedule of assessments made by the Drainage Board have been filed and are available for public inspection in the office of the County Surveyor. The chart below contains your proposed assessment and your percentage of the total reconstruction assessment.

The reconstruction report of the Surveyor and schedule of damages and benefits as determined by the Drainage Board for the proposed improvement known as the **Clara Knotts Drain, Delaware Street / Washington Blvd Arm** have been filed and are available for inspection in the office of the County Surveyor. The schedule of assessments shows the following lands in your name are affected as follows. This assessment is not a charge for services associated with regulating the quality of storm water within your city or town.

Description of Land	Acres	Damages	Reconst.	% of	Maint.
17-13-11-02-02-007.000	Benefited		Assmt.	Total	Assmt.
S11 T17 R3 Wash Blvd Meadows Lot 7	One Lot	Zero	*	*	*
*To be paid with Grant Funds, Drain Mainten	nance Funds & a	ssessment to	County Hig	ghway.	
*No change in current maintenance assessme	nt rate.				

The hearing on the Surveyor's reconstruction report and on the schedules of damages and assessments are set for hearing at 9:05 A.M. on May 26, 2015, in the Commissioner's Court. The law provides that objections must be written and filed not less than 5 days before the date of the hearing. Objections may be for causes as specified by law and which are available at the Surveyor's Office. Written evidence in support of objections may be filed. The failure to file objections constitutes a waiver of your right to thereafter object, either before the Board or in court on such causes, to any final action of the Board. On or before the day of the hearing before the Board, the Surveyor shall and any owner of affected lands may cause written evidence to be filed in support of or in rebuttal to any filed objections.

HAMILTON COUNTY DRAINAGE BOARD One Hamilton County Square, Ste. 188 Noblesville, IN 46060-2230

For a copy of the Surveyor's Report to the Drainage Board and a copy of the map, if applicable, please go to <u>www.hamiltoncounty.in.gov/drainageboardnotices</u>.

BEFORE THE HAMILTON COUNTY DRAINAGE BOARD IN THE MATTER OF

Clara Knotts Drain, Delaware Street / Washington Boulevard Arm

NOTICE

To Whom It May Concern and: Lee, Eric D.

Notice is hereby given of the hearing of the Hamilton County Drainage Board concerning the reconstruction of the Clara Knotts Drain, Delaware Street / Washington Boulevard Arm on May 26, 2015 at 9:05 A.M. in Commissioners Court, Hamilton County Judicial Center, One Hamilton County Square, Noblesville, Indiana. Construction and maintenance reports of the Surveyor and the Schedule of Assessments proposed by the Drainage Board have been filed and are available for public inspection in the office of the Hamilton County Surveyor.

Hamilton County Drainage Board

Attest:Lynette Mosbaugh

ONE TIME ONLY

This copy printed from Digital Archive of the Hamilton County Surveyor's Office; One Hamilton Co. Square, Ste., Noblesville, In 46060

STATE OF	INDIANA)		
)	SS	BEFORE THE HAMILTON
)		
COUNTY OF	F HAMILTON)		DRAINAGE BOARD

IN THE MATTER OF Clara Knotts Drain, Delaware Street / Washington Boulevard Arm

NOTICE

Notice is hereby given that the Hamilton County Drainage Board at its regular meeting May 26, 2015 adopted the reconstruction report of the Surveyor and the Amended Schedule of damages and assessments including annual assessment for periodic maintenance, finding that the costs, damages and expense of the proposed improvement would be less than the benefits which will result to the owner of lands benefited thereby.

The Board issued an order declaring the proposed improvement established. Such findings and order were marked filed and are available for inspection in the Office of the Hamilton County Surveyor.

If judicial review of the findings and order of the Board is not requested pursuant to Article VIII of the 1965 Indiana Drainage Code as amended within twenty (20) days from the date of publication of this notice, the findings and order shall become conclusive.

HAMILTON COUNTY DRAINAGE BOARD

BY: Steven C. Dillinger PRESIDENT

ATTEST: Lynette Mosbaugh SECRETARY



Kenton C. Ward, CFM Surveyor of Hamilton County Phone (317) 776-8495 Fax (317) 776-9628 Suite 188 One Hamilton County Square Noblesville, Indiana 46060-2230

October 25, 2016

To: Hamilton County Drainage Board

Re: Delaware & Washington Arm Clara Knots Reconstruction Project Final Inspection Report

FINAL REPORT

This letter is the inspector's final report on the Delaware Street & Washington Blvd. Arm to the Clara Knotts Drain Reconstruction, located in Sections 11, Township 17 North, Range 3 East, in Clay Township, Hamilton County, Indiana.

The Surveyor's Report for the Delaware Street & Washington Blvd. Arm to the Clara Knotts Regulated Drain dated April 7, 2015 was approved by the Board at hearing on May 26, 2015 (Hamilton County Drainage Board Minute Book 16, Page 198 - 204.) The Engineer's Estimate for the construction was \$360,808.91.

Bids were opened at the October 26, 2015 meeting, (Drainage Board Record Book 16, Page 331). The Hamilton County Drainage Board awarded the contract for the Delaware Street & Washington Blvd Arm to the Clara Knotts Regulated Drain to Morphey Construction at the November 9, 2016 Drainage Board meeting, for the amount of \$249,960.00. (Book 16, Page 345)

There was one change order made to the plan quantities for field revisions as allowed under IC 36-9-27-80.5.

Change Order #1 was required due to changes in side ditch and driveway elevations. To provide proper drainage of the side ditch along the west side of Washington Blvd. the driveway culverts were deleted from the project and area inlets were added between driveways. There was no change in cost for Change Order #1.

The final construction costs for the Reconstruction are as follows:

Morphey's Bid	\$249,960.00
Change Order #1	\$00.00
Total Reconstruction Costs	\$249,960.00
Engineer's Estimate	\$360,808.91
Reconstruction Costs	\$249,960.00
Difference	\$110,848.91
Community Block Grant Hamilton County Highway Assessment	\$204,481.00 \$45,479.00 \$249,960.00

Partial Pay Request	Amount	Retainage Withheld	Date & Amount Paid
#1	\$ 35,000.00	\$ 5,250.00	3/29/16 \$ 29,750.00
#2	\$202,535.00	\$30,380.25	7/12/16 \$172,154.75
#3 Final	\$ 12,425.00	\$ 1,863.75	8/9/16 \$ 1,863.75
Totals	\$249,960.00	\$37,494.00	\$212,466.00

Total Costs Incurred

Morphey's Bid	\$249,960.00
	\$ 64,305.00
-	\$304,265.00

Easement Acquisition was paid for by the Clara Knotts Drain Fund. Reconstruction Costs were paid for by a HUD Community Development Block Grant & the Hamilton County Highway Department.

Form E-1 stating that all expenses for labor & materials has been paid as required by IC 36-9-27-82(b) has been received and retainage withheld was released September 27, 2016.


The construction staking and asbuilt (record) drawings were prepared by the Hamilton County Surveyor's Office.

I recommend the Board approve the drain's reconstruction as complete and acceptable.


Respectfully

Lithe M. Cline

Luther M. Cline Inspector Hamilton County Surveyor's Office



This copy printed from Digital Archive of the Hamilton County Surveyor's Office; One Hamilton Co. Square, Ste., Noblesville, In 46060



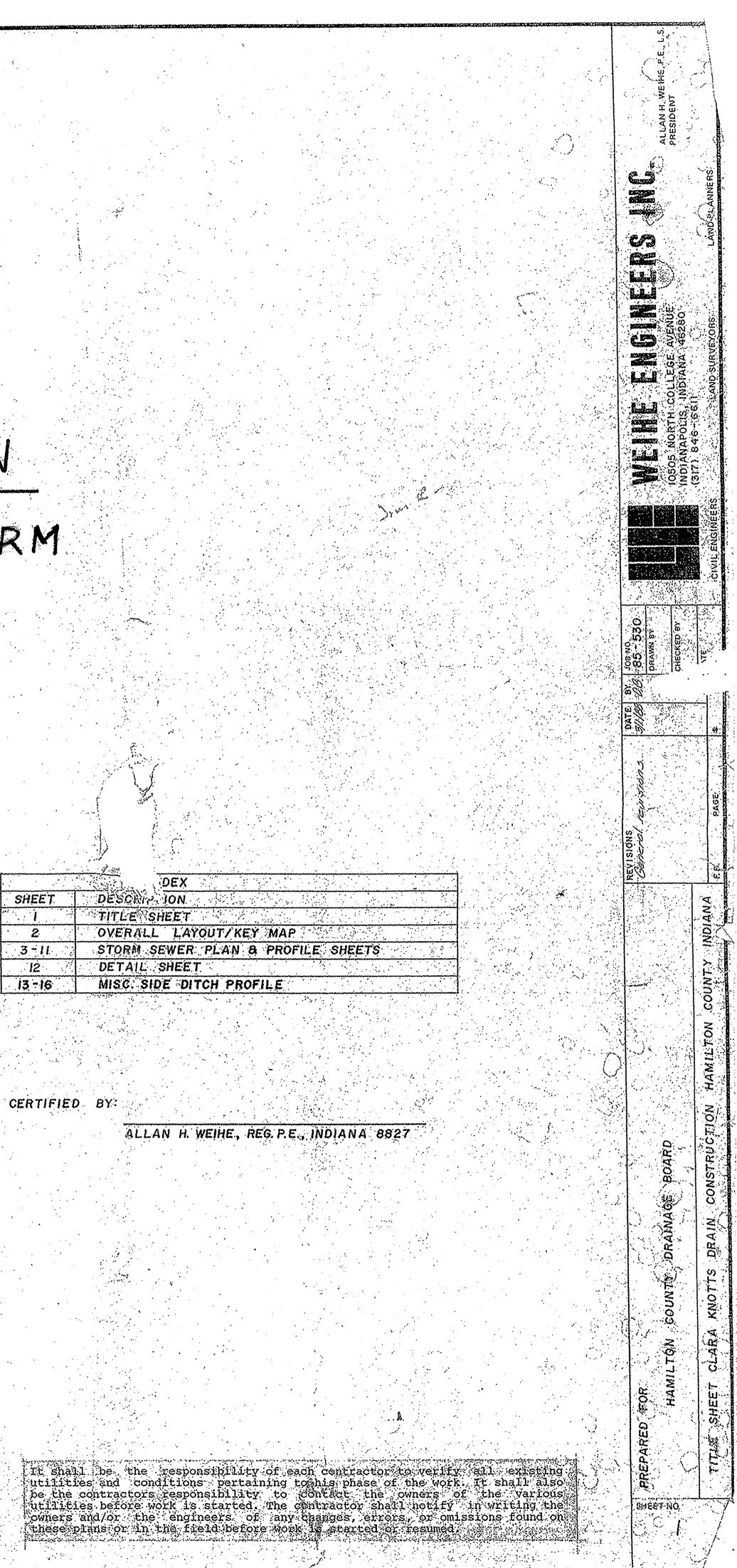
PHASE TWO-

CLARA KNOTTS DRAIN CONSTRUCTION

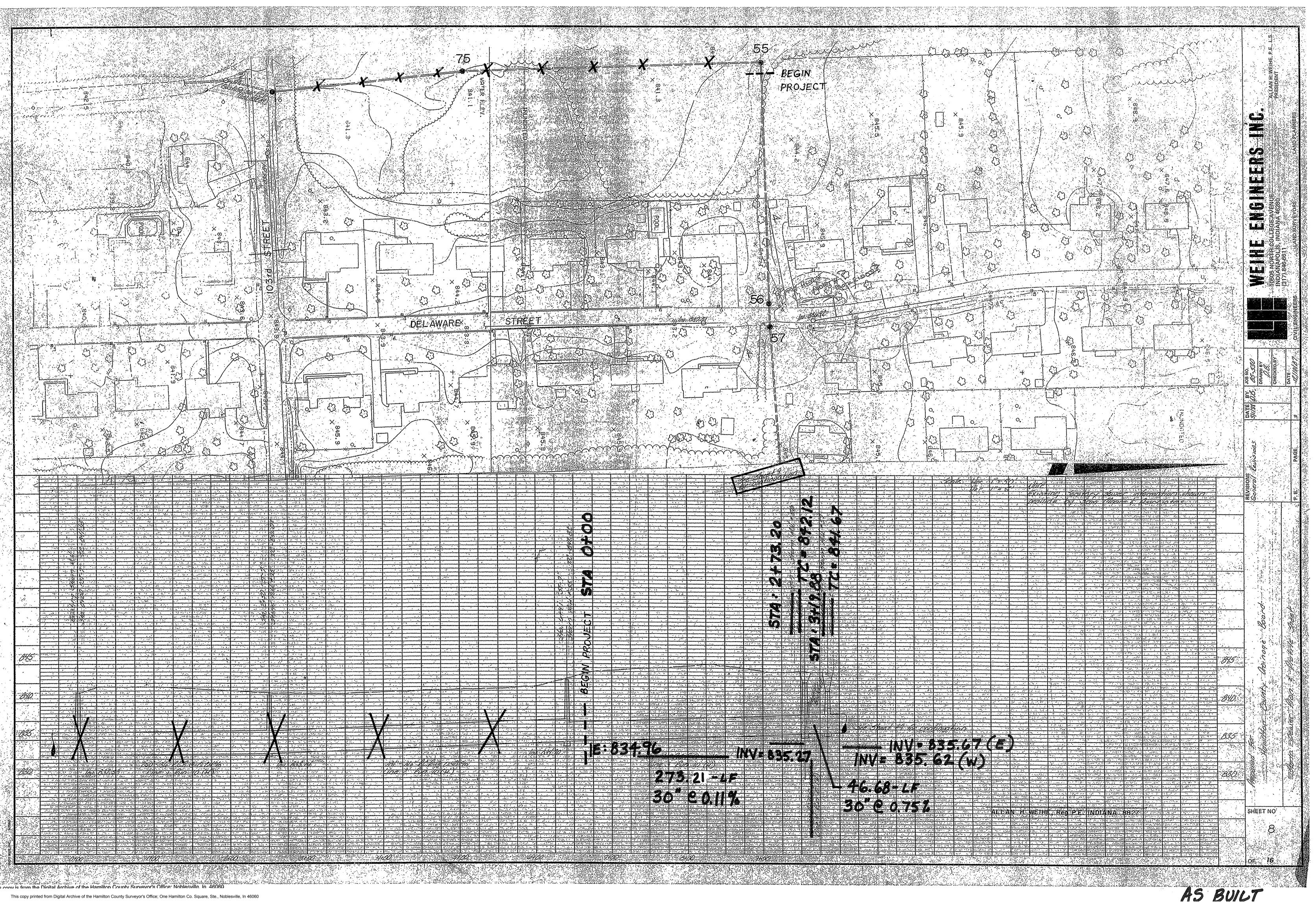
DELAWARE STREET / WASHINGTON BOULEVARD ARM STATE OF INDIANA COUNTY OF HAMILTON

 Image: contract of the contract

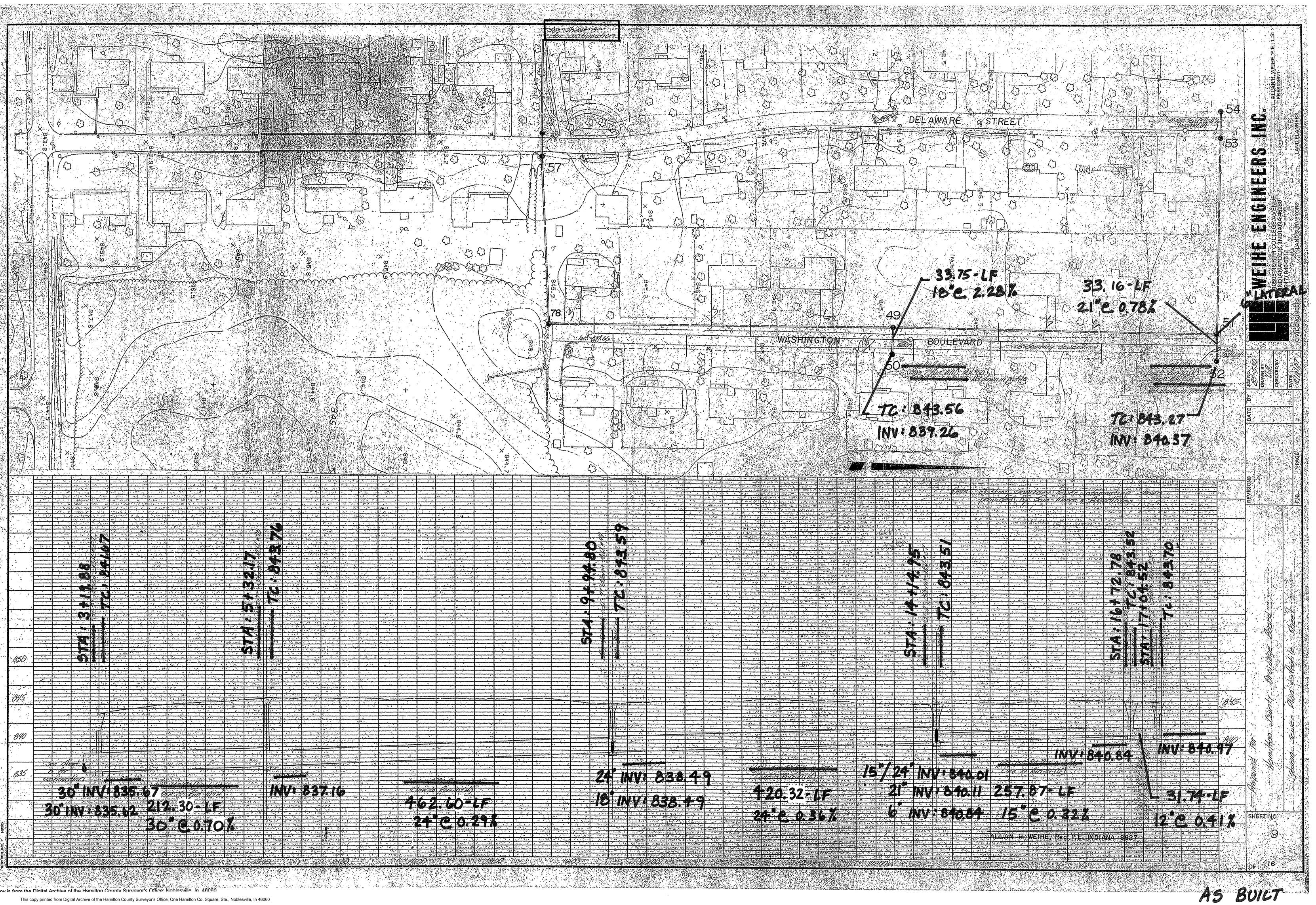
AREA MAP



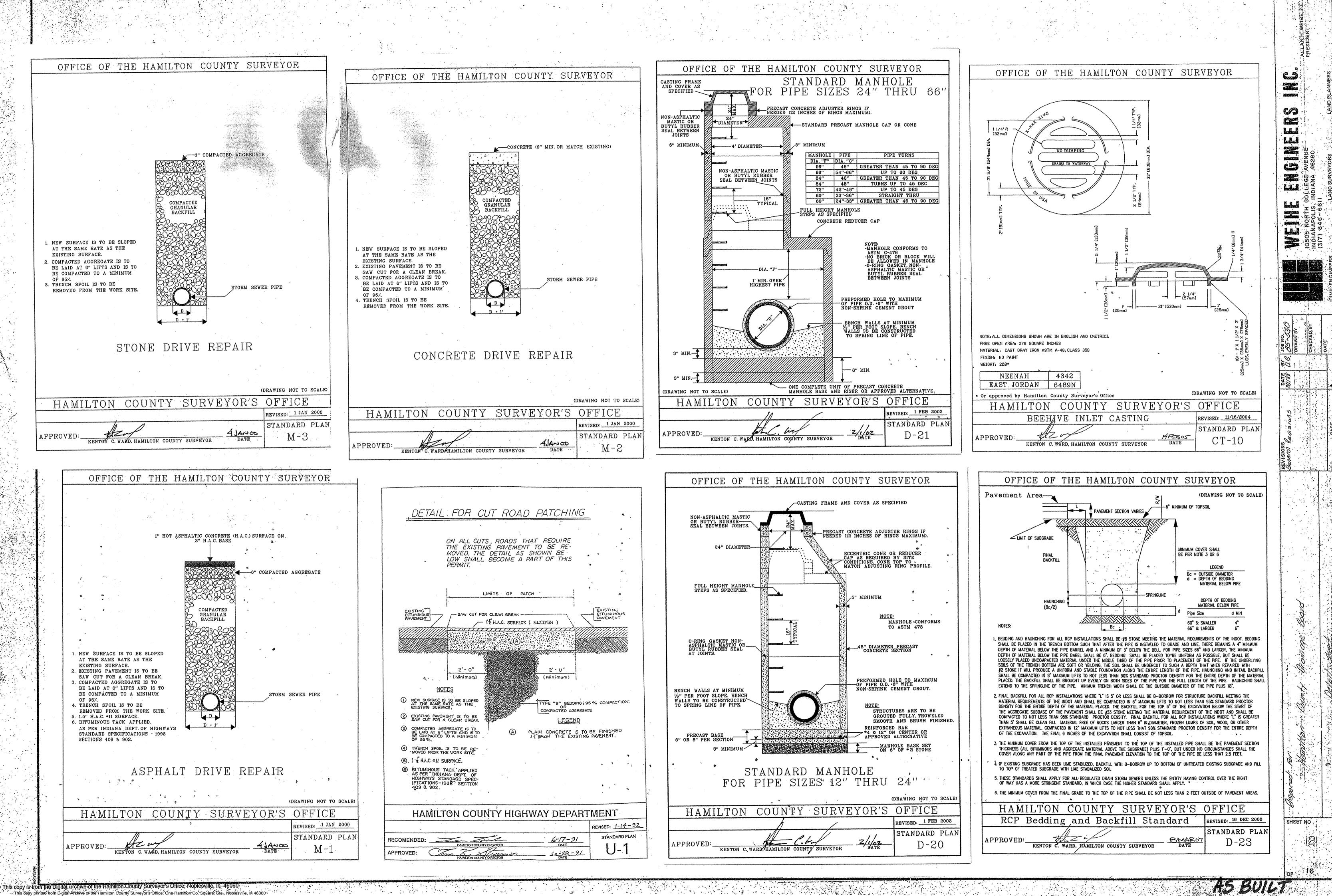
AS BUILT

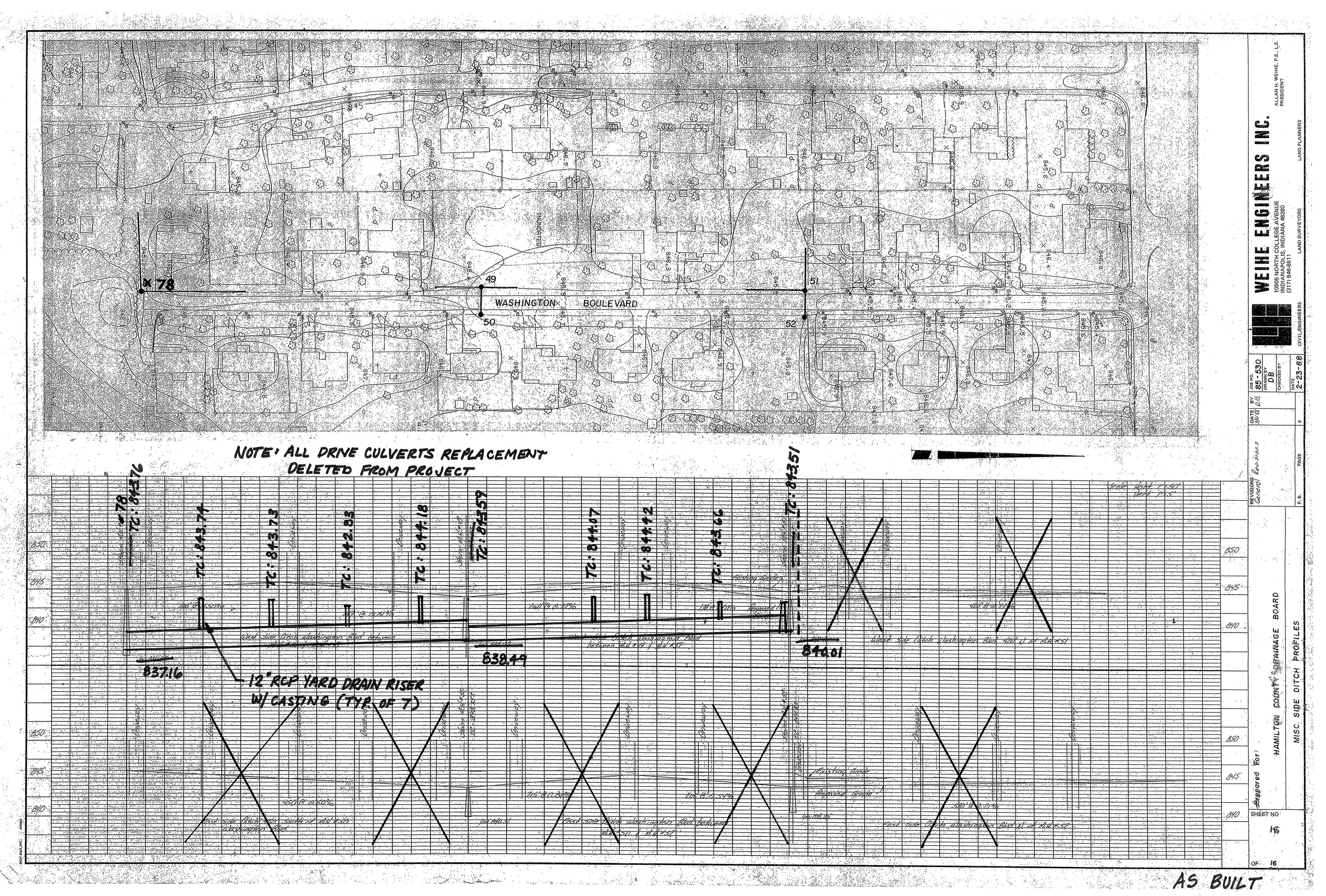


This copy printed from Digital Archive of the Hamilton County Surveyor's Office; One Hamilton Co. Square, Ste., Noblesville, In 46060



Digital Archive of the Hamilton County Surveyor's Office: One Hamilton Co. Square.





This copy printed from Digital Archive of the Hamilton County Surveyor's Office; One Hamilton Co. Square, Ste., Noblesville, In 46060