Drain: <u>Crooked Creek araw</u>	Drain #:_ 2 5 0
Improvement/Arm: SPRING ARSIN -	SECTION 2
Operator: <u>J0H</u>	Date: //-26-03
Drain Classification: <u>Urban/Ru</u>	ral Year Installed: /994

GIS Drain Input Checklist

•	Pull	Source	Documents	for	Scanning
---	------	--------	-----------	-----	----------

• Digitize & Attribute Tile Drains

• Digitize & Attribute Storm Drains

Digitize & Attribute SSD

Digitize & Attribute Open Ditch

Stamp Plans

Sum drain lengths & Validate

Enter Improvements into Posse

Enter Drain Age into Posse

Sum drain length for Watershed in Posse

Check Database entries for errors

gs. 11-26

NA

gra 11-26

GA. HU

7

0---

CERTIC

~211-2C

Gasb 34 Footages for Historical Cost Drain Length Log

Drain-Improvement: CROOKED CREEK ORAW - SPRING MACK - SECTION Z

Drain Type:	Size:	Length /	Length (DB Query)	Length Reconcile		
550	6"	3000	3000	Ø	Price:	Cost:
RCP	124	1891	1891	ø		
	15"	2201	220'	8		
EP	68" 13"	60'	60'	6		
OPEN DITCH		% 00'	800'	ø		
	Sum:	4,269'	4269'			
inal Report:						
comments:						
					· · · · · · · · · · · · · · · · · · ·	·
						





Kenton C. Ward, Surveyor

Suite 146

776-8495

One Hamilton County Square Noblesville, Indiana 46060–2230

September 1, 1993

To: Hamilton County Drainage Board

Re: Crooked Creek Drain
Spring Arbor Section 2 Arm

Attached is a petition, non-enforcement request, plans, calculations, quantity summary and assessment roll for the Spring Arbor Section 2 Arm to Crooked Creek Drain. have reviewed the submittals and petition and have found each to be in proper form.

I have made a personal inspection of the land described in the petition. Upon doing so, I believe that the drain is practicable; will improve the public health; benefit a public highway and be of public utility; and that the costs, damages and expenses of the proposed drain will probably be less than the benefits accruing to the owners of land likely to be benefited. The drain will consist of the following:

6" SSD 3000' Twin 68"x43" EP 60' 12" RCP 192' Open Ditch 800' 15" RCP 218'

The total length of the drain will be 4270 feet.

The retention area located in the preserve at the rear of lots 22-30 and between lots 41 and 42 is not to be considered part of the regulated drain. Only the inlet, outlet and open ditch will be maintained as part of the regulated drain. The maintenance of the preserve will be the responsibility of the Homeowners Association. The Board will however, retain jurisdiction for ensuring the storage volume for which the preserve was designed will be retained. Thereby, allowing no fill or easement encroachments.

The subsurface drains (SSD) to be part of the regulated drain are those located under the curbs and those main lines between lots or in rear yards. Only the main SSD lines which are located within the easement or right-of-way are to be maintained as regulated drain. Laterals for individual lots will not be considered part of the regulated drain. The portion of the SSD which will be regulated in this section are those under curbs.

The open ditch shown above is that portion of Crooked Creek running through this section and that portion of the existing Crooked Creek running between Section 1 of Ashbrooke and Section 2 of Spring Arbor. This section crosses tract 13-07-00-00-040, 18.18 acres, owned by Oscar T. Jr. & Barbara J. Harris (9/10) & J. Chisler (1/10).

Crooked Creek Drain, Spring Arbor Section 2 Arm, 09-01-93, Page Two

I have reviewed the plans and believe the drain will benefit each lot equally. Therefore, I recommend each lot be assessed equally. I also believe that no damages will result to landowners by the construction of this drain. I recommend a maintenance assessment of \$30.00 per lot, \$5.00 per acre for roadways, with a \$30.00 minimum. With this assessment the total annual assessment for the drain this section will be \$870.00.

I believe this proposed drain meets the requirements for Urban Drain Classification as set out in IC 36-9-27-67 to 69. Therefore, this drain shall be designated as an Urban Drain.

I recommend that upon approval of the above proposed drain that the Board also approve the attached non-enforcement request. This request is for the reduction of the regulated drain easement to those easement widths as shown on the secondary plat for Spring Arbor Section 2 as recorder in the office of the Hamilton County Recorder.

I recommend the Board set a hearing for this proposed drain for November 1993.

Kenton C. Ward,

Hamilton County Surveyor

KCW/jh

STATE OF INDIANA)

(SS:

(COUNTY OF HAMILTON)

TO: Hamilton County Drainage Board, Noblesville, Indiana

(County Surveyor, Courthouse, Noblesville, Indiana

In the matter of Spring Arbor Subdivision,

Section II Drain Petition.

Petitioner is the owner of all lots in the land affected by the proposed new regulated drain. The drainage will affect various lots in Spring Arbor

(Drain Petition), a subdivision in Hamilton County, Indiana. The general route of such drainage shall be in existing easements and along

Petitioner believes that the cost, damages and expenses of the proposed improvement will be less than the benefits which will result to the owners of the land likely to be benefited thereby. Petitioner believes the proposed improvement will:

public roads as shown in the plans on file in the Surveyor's Office.

- (a) improve public health
- (b) benefit a public street
- (c) be of public utility

Petitioner agrees to pay the cost of construction of the drainage system and requests periodic maintenance assessments by the Board thereafter. The Petitioner also agrees to the following:

1. To provide the Drainage Board a Performance Bond for the portion of the drainage system which will be made a regulated drain. The bond will be in the amount of 100% of the Engineers estimate. The bond will be in effect until construction of 100% of the system is completed and so certified by the Engineer.

- 2. The Petitioner shall retain the Engineer throughout the construction phase. At completion of the project the Petitioners Engineer shall certify that the drainage system which is to be maintained as a regulated drain has been constructed as per construction plans.
- 3. The Petitioner shall request all changes from the approved plan prior to implementation of the change. All changes shall be documented and given to the Surveyor to be placed in the Drain file.
- 4. The Petitioner shall instruct his Engineer to provide a a reproducable print on a 24" x 36" mylar of the final design of the Drainage System. This shall be submitted prior to the release of the Performance Bond.
- 5. The Petitioner shall comply with the Erosion Control Plan as specified on the construction plans. Failure to comply with the Erosion Control Plan shall be determined by the Board as being an obstruction to the drainage system. The Surveyor shall immediately install or repair the needed measures as per IC 36-9-27-46.

The Petitioner further requests that the Drain be classified as an Urban Drain.

Paul Rous
SIGNED
1 2 '
PAUL KIOUX
PRINTED NAME
SIGNED
PRINTED NAME
RECORDED OWNER (S) OF LAND INVOLVED
Shelbourne Partners, L.P.

DATE December 1

CHAMP1. VRL

encineer's estimate

PROJECT NO. DESCRIPTION	114-0606 SPRING ARBOR SECTION II				
9 OCT,1992 ITEM NO.	DESCRIPTION	QUANTITY	TIKU	UNIT PRICE DOLS.CENTS	amount Dols.Cents
1.	STORM SEWER MANHOLE TYPE "A" END SECTION 12" RCP 15" RCP 68" # 43" ELLIPTICAL PIPE	3 2 2 192 218 2	ea ea lut lut lut ea	2200.00 1600.00 550.00 25.16 30.60 5000.00	66,600.00 83,200.00 81,100.00 64,830.00 66,670.00 610,000.00
2.	STREETS AND DRIVES	1376	LF	22.83	631,406.00
3.	SIDEAYIKS	2752	IF	1,05	52,880,00
. 4.	CONCRETE CURBS	2752	LF	5.10	014,030.01
S .	эгожэ	4	E7	100,08	\$400,00
6 ،	SIGNS, MONUNENTS, AND MARKERS	ı	īŝ	300.00	8300.00
				TOTAL	\$60,726.00



National City Bank, Indiana 101 West Washington Street Indianapolis, IN 46255

International Department

Telex: 244038 Cable: Frenzel

STANDBY LETTER OF CREDIT AMENDMENT

Letter of Credit No.: 44224

Date: August 18, 1994

Issue Date: August 17, 1993

Amendment No.: 1

BENEFICIARY

FOR ACCOUNT OF

HAMILTON COUNTY DRAINAGE BOARD 1 Hamilton County Square Suite 188 Noblesville, IN 46060 Virginia Hughes

SHELBOURNE PARTNERS, L.P. by Estridge Development Co., G.P. 1041 West Main Street Carmel, IN 46032

AMOUNT: USD32,700.00 (Thirty Two Thousand Seven Hundred U.S. Dollars).

In accordance with instructions received, the above mentioned Letter of Credit has been amended as follows:

1. Extend expiration date to August 20, 1995.

ALL OTHER TERMS AND CONDITIONS REMAIN UNCHANGED

National City Bank, Indiana

Operations Manager

& Banking Officer

BOARD - WinnisSIONERS OF THE COUNTY OF HAMILTON

DATE

HAMILTON

STENS, MONUMENTS SIGNS, MONUMENTS + MARICOLS SPRING ARBOR Scotion 2





Kenton C. Ward, Surveyor

Phone (317) 776-8495

Fax (317) 776-9628

Suite 146 One Hamilton County Square Noblesville, Indiana 46060-2230

July 24, 1996

To: Hamilton (County) Drainage Board

Re: Crooked Creek Drain Spring Arbor Section 2

Attached are as-builts, certificate of completion & compliance, and other information for Spring Arbor Section 2. An inspection of the drainage facilities for this section has been made and the facilities were found to be complete and acceptable.

During construction, changes were made to the drain which will alter the plans submitted with my report for this drain dated September 1, 1993. The changes are as follows:

STR 33-34 15" RCP lengthened from 192' to 194' feet. STR 35-36 12" RCP shortened from 151' feet to 148' feet.

The length of the drain due to the changes described above is now 4269 feet.

The non-enforcement was approved by the Board at its meeting on November 22, 1993.

The bond or letter of credit from National City Bank, number 44224, dated August 18, 1994, in the amount of \$32, 700.00 has been released.

I recommend the Board approve the drains construction as complete and acceptable.

Sincerely,

Kenton C. Ward

Hamilton County Surveyor

KCW/ndw

SPRING ARBOR AS-BUILTS

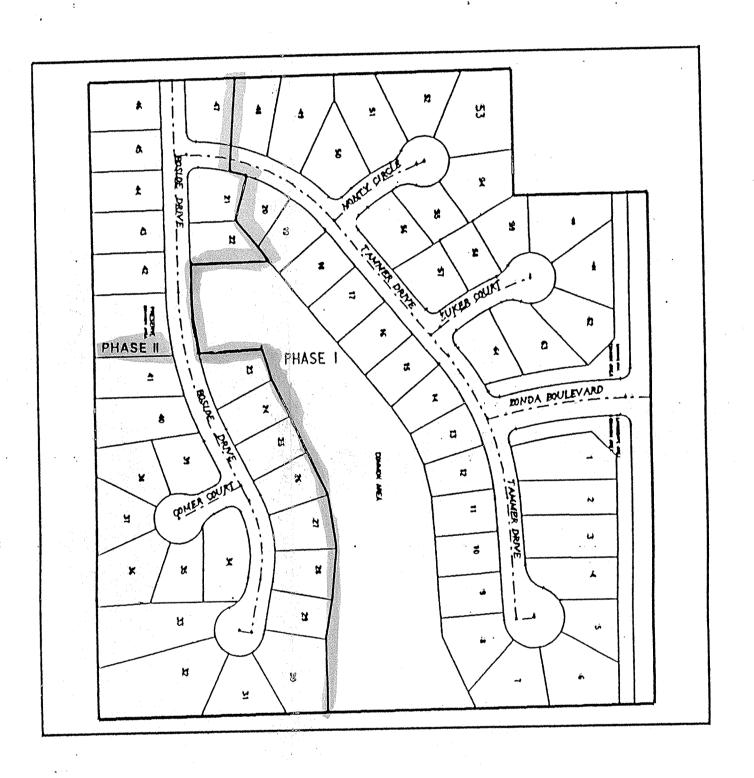
	DESCRIPTION
SHEET NO.	
	TITLE SHEET
2/N/A	SPECIFICATION SHEET
3	SITE UTILITY PLAN
ANA	GRADING PLAN
5-TN/A	STREET PLAN & PROFILES
8-10	SANITARY PLAN & PROFILES
11-13	STORM PLAN & PROFILES
ANA	ENTRANCE DETAIL '
15 NA	CUL-DE-SAC DETAILS
4/4/8/	INTERSECTION DETAILS
17 NIA	EROSION CONTROL PLAN
18-19-1	CONSTRUCTION DETAILS
1000	
<u> </u>	

	REVISIONS INITIAL REL	EASE 9-8-92
SHEET NO.		9-15-92
2,8-10,89	Revised per C.T.R.W.D.	
13	REV. INVERTS & SLOPES FOR STR # 25-29	10/5/92
4,17	REVISED PER SOIL AND WATER CONSERVATION	110/8/92
9,19	REVISED PER C.T.R.W.D.	10/12/92
2	REVISED PER C.T.R.W.D.	10/15/92
17:41	REV. PER HAM. CO. DRAINAGE	10/15/92
	REV. PER HAM. CO. SOIL & WATER CONS.	10/16/92
12 & 17	THE PROPERTY OF A INDIANCE	10/27/92
3,4,& 13		10/28/92
3 17	REV PER CARMEL D.O.C.D.	11/18/92
3,4,& 18	REV. BOSLOE DRIVE CUL-DE-SAC	11/10/82
,		

NOTES!

CONTRACTOR SHALL BE RESPONSIBLE FOR CONTACTING ALL PERMIT ISSUING AGENCIES WITHIN THE TIME FRAME SPECIFIED BY THAT AGENCY PRIOR TO BEGINNING CONSTRUCTION.

ANY ALTERATIONS TO THESE PLANS NOT AUTHORIZED BY MSE ENGINEERING AND NOT IN ACCORDANCE WITH THE PLANS AND RECORDS ON FILE AT MSE ENGINEERING OFFICES SHALL RELIEVE MSE ENGINEERING OF RESPONSIBILITY FOR OVERALL ACCURACY OF PLANS.



PLANS PREPARED FOR

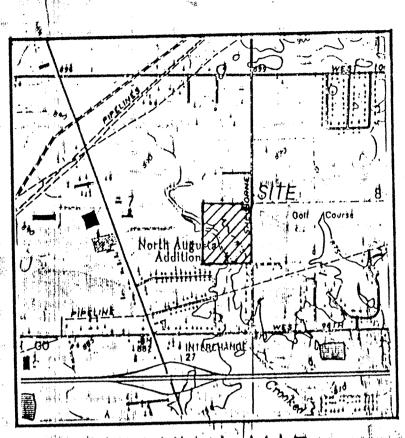
ESTRIDGE DEVELOPMENT COMPANY 148 WEST CARMEL DRIVE CARMEL, INDIANA 46032 (317)846-7311

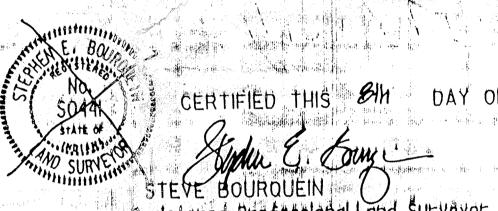
UTILITIES

NOTE: THE PHASE II AS-BUILTS
WERE COMLETED
JANUARY 21, 1994.

TELEPHONE- INDIANA BELL COMPANY CAT.V.- NONE GAS - NONE

WATER - INDIANAPOLIS WATER COMPANY SANITARY - CLAY TOWN, REGIONAL WASTER DIST. ELECTRIC - INDIANAPOLIS POWER AND LIGHT CO.



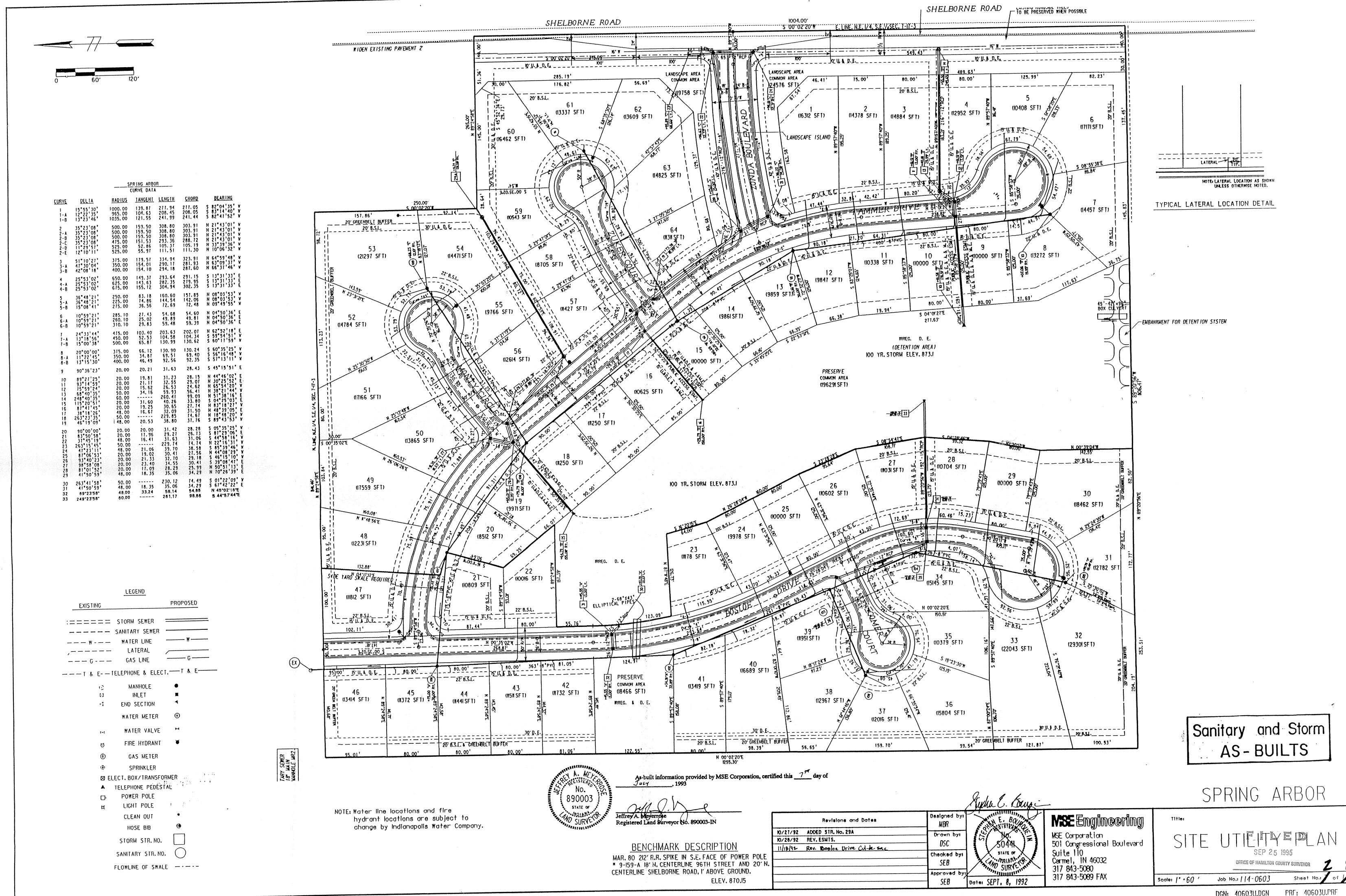


LENGTH IN MILES BOSLOE DRIVE TAMMER DRIVE ZONDA BOULEVARD MONTY CIRCLE

MSE Corporation 501 Congressional Boulevard

PREPARED BY

Suite 110 Carmel, IN 46032 317 843-5080 317 843-5089 FAX



This copy printed from the Digital Archive of the Hamilton County Surveyor's Office; One Hamilton Co. Square, Ste. 188, Noblesville, In 46060

DGN: 40603U.DGN

