Drain: <u>CROOKED CREEK ORAN</u>
Drain #: <u>ZSO</u>
Improvement/Arm: <u>THE MAK AT WESTON PLACE-SECTION 3</u>
Operator: <u>JOH</u>
Date: <u>/2-/-03</u>
Drain Classification: Urban/Rural Year Installed: <u>/997</u>

GIS Drain Input Checklist

- Pull Source Documents for Scanning
 Digitize & Attribute Tile Drains
- Digitize & Attribute Storm Drains
- Digitize & Attribute SSD
- Digitize & Attribute Open Ditch
 N/9
- Stamp Plans Off 17-2
- Sum drain lengths & Validate 22/2-2
- Enter Improvements into Posse

 Cal 12-2
- Enter Drain Age into Posse well 12-12-
- Sum drain length for Watershed in Posse

Gasb 34 Footages for Historical Cost <u>Drain Length Log</u>

Drain-Improvement: CROOKED CREEK DRAIN - THE PARK AT WESTON PLACE - SECTION 3

Price:	Cost:
	
i	
·	





Kenton C. Ward, Surveyor Phone (317) 776-8495 Fax (317) 776-9628

Suite 146 One Hamilton County Square Noblesville, Indiana 46060-2230

September 5, 1997

TO: HAMILTON COUNTY DRAINAGE BOARD

RE: Crooked Creek Drain-The Park @ Weston Place Section 3 Arm

Attached is a petition, plans, non-enforcement request, Calculations, quantity summary and assessment roll for the Park @ Weston Place-Section 3 Arm-Crooked Creek Drain. I have reviewed the submittals and petition and have found each to be in proper form.

I have made a personal inspection of the land described in the petition. Upon doing so, I believe that the drain is practicable; will improve the public health; benefit a public highway and be of public utility; and that the costs, damages and expenses of the proposed drain will probably be less than the benefits accruing to the owners of land likely to be benefited. The drain will consist of the following:

6" SSD 3,621 feet 15" RCP 458 feet 12" RCP 314 feet 18" RCP 594 feet

The total length of the drain will be 4,987 feet.

The subsurface drains (SSD) to be part of the regulated drain are those located within the Right-of-Way are to be maintained as regulated drains. Laterals for individual lots will not be considered part of the regulated. The portion of the SSD which will be regulated other than those under curbs are as follows:

I have reviewed the plans and believe the drain will benefit each lot equally. Therefore, I recommend each lot be assessed equally. I also believe no damages will result to landowners the construction of this drain. I recommend a maintenance assessment of \$30.00 per lot, \$5.00 per acre for roadways, with a \$30.00 minimum. With this assessment the total annual assessment for this drain/this section will be $\frac{$}{1294}$, 88.

The 1,121 feet of 27" storm sewer labeled as offsite storm on Sheets 3 and 13 is included as part of the drain at this time. This line runs along the North line of Lots 115 to 122 and then across the property owned by Suzanne M. Fehsenfeld. The line will serve as the outlet to future sections of Weston Ridge. At the time of development of Weston Ridge, the offsite drain will then be assessed as the J. W. Brendel Drain or Long Branch. When this occurs, Lots 115 to 122 will remain assessed with Crooked Creek and will not be assessed with the Long Branch or J. W. Brendel Drain. The offsite easement for this line is filed in the office of the Hamilton County Recorder as instrument # 9709732211. The length of this line is not included in the above listed drain length for the Parks & Weston Place Section 3 Arm.

I believe this proposed drain meets the requirements for Urban Drain Classification as set out in IC 36-9-27-67 to 69. Therefore, this drain shall be designated as an Urban Drain.

I recommend that upon approval of the above proposed drain that the Board also approve the attached non-enforcement request. This request is for the reduction of the regulated drain easement to those easement widths as shown on the secondary plat for <a href="https://doi.org/10.1007/jhe/201

I recommend the Board set a hearing for this proposed drain for October 27, 1997.

Kenton C. Ward Hamilton County Surveyor KCW/no

STATE OF INDIANA)
)
COUNTY OF HAMILTON)

TO: HAMILTON COUNTY DRAINAGE BOARD

% Hamilton County Surveyor, Courthouse, Noblesville, IN 46060

In the matter of The Park at Weston Place Subdivision, Section Three Drain Petition.

Petitioner is the owner of all lots in the land affected by the proposed new regulated drain. The drainage will affect various lots in The Park at Weston Place subdivision in Hamilton County, Indiana. The general route of such drainage shall be in existing easements and along public roads as shown in the plans on file in the Surveyor's Office.

Petitioner believers that the cost, damages and expenses of the proposed improvement will be less than the benefits which will result to the owners of the land likely to be benefitted thereby. Petitioner believes the proposed improvements will:

- (a) improve public health
- (b) benefit a public street
- (c) be of public utility

Petitioner agrees to pay the cost of construction of the drainage system and requests periodic maintenance assessments by the Board thereafter.

The Petitioner also agrees to the following:

- 1. To provide the Drainage Board a Performance Bond for the portion of the drainage system which will be made a regulated drain. The bond will be in the amount of 100% of the Engineers estimate. The bond will be in effect until construction of 100% of the system is completed and so certified by the Engineer.
- 2. The Petitioner shall retain an Engineer throughout the construction phase. At completion of the project the Petitioner's Engineer shall certify that the drainage system which is to be maintained as a regulated drain has been constructed as per construction plans.

FILED

MAY 16 1997

OFFICE OF HAMILTON COUNTY SURVEYOR

- 3. The Petitioner agrees to request in writing to the County Surveyor any changes from the approved plan and must receive written authorization from the County Surveyor prior to implementation of the change. All changes shall be documented and given to the Surveyor to be placed in the Drain File.
- 4. The Petitioner shall instruct his Engineer to provide a reproducable print on a 24" x 36" mylar of the final design of the Drainage System. This shall be submitted to the County Surveyor prior to the release of the Performance Bond.
- The Petitioner shall comply with the Erosion Control Plan as specified on the construction plans. Failure to comply with the Erosion Control Plan shall be determined by the Board as being an obstruction to the drainage system. The County Surveyor shall immediately install or repair the needed measures at Petitioner cost as per IC 36-9-27-46.

The Petitioner further requests that the Drain be classified as an Urban Drain.

Tim Wa	lter
Printed N	
Signed	
Printed N	Name
I	RECORDED OWNER(S) OF LAND INVOLVED
DATE_	5/14/97

2

MAY 16 1997
OFFICE OF HAMILTON COUNTY SURVEYOR

FORM\PETREG

FINDINGS AND ORDER

CONCERNING THE MAINTENANCE OF THE

Cro	oked	Cı	ceek			DRAIN
The	Park	@	Weston	Place-Arm	#3	

On this <u>27th</u> day of <u>October</u> 1997, the Hamilton County Drainage Board has held a hearing on the Maintenance Report and Schedule of Assessments of the <u>Crooked Creek Drain-The Park @ Wes</u>ton Place Arm 3

Evidence has been heard. Objections were presented and considered. The Board then adopted the original/amended Schedule of Assessments. The Board now finds that the annual maintenance assessments will be less than the benefits to the landowners and issues this order declaring that this <u>Maintenance Fund be</u> established.

HAMILTON COUNTY DRAINAGE BOARD

President

Member

Mombor

ATTEST: Musy Clenofo Administrative Seco

Revised 12/95



April 25, 1997

Hamilton County Surveyor's Office One Hamilton County Square Noblesville, IN 46060

Attention: Kent Ward

Re:

Park at Weston

Section Three

Dear Mr. Ward:

The following is an engineer's estimate for the Park at Weston Place Section Three.

Street Monuments Storm Sewer Sub-surface drains Erosion control

\$700.00 \$60,500.00 \$19,000.00

\$5,500.00

Total:

\$85,700.00

If you have any questions concerning these amounts please contact me at 849-5935.

Very truly yours,

STOEPPELWERTH & ASSOCIATES, INC.

and of Stoeppelwerth David J. Stoeppelwerth

Cc: Tim Walter

WAB97/19584B

APR 29 1997

OFFICE OF HAMILTON COUNTY SURVEYOR

INCORPORATED 5650 S. BRAINARD, LA GRANGE, ILLINOIS 60525 708/352-6282

To Stewart		
LY ARREST		
100	669	
er	# 10 000 to	
A CO.L.	300	
e 1830 m	60 CAS	
	. 34. 5	
		Ł
		٦
		п
1 -		
	Trove	н
	> m	,
		f
_	/	
•	~ ,	
•	_	
-		

ARD OF COMMISSIONE	
HE COUNTY OF HAMILT	ON ATTEST:
	SUBDIVISION BOND
Bond No.: 106092	Principal Amount: \$85,000.00
	BY THESE PRESENTS, that we K.E. Properties, L.L.C.
	Carmel, IN 46032 as Principal, and
Frontier Insurance	Company a New York Corporation,
as Surety, are h	neld and firmly bound unto Hamilton County Commissioners
One Hamilton Count	y Square, Noblesville, IN in the penal sum of
Eighty Five Thousa	nd and 00/100(Dollars)
(\$ <u>85,000.00</u>), lawful money of the United States of America,
	of which well and truly to be made, we bind
	eirs, executors, administrators, successors and
assigns, jointly	and severally, firmly by these presents.
	K.E. Properties, L.L.C.
	enstruct in Park at Weston Place, Section 3 Subdivision,
in Hami	lton County, IN the following
improvements:	

NOW, THEREFORE, THE CONDITION OF THIS OBLIGATION IS SUCH, that if the said Principal shall construct, or have constructed, the improvements herein described, and shall save the Obligee harmless from any loss, cost or damage by reason of its failure to complete said work, then this obligation shall be null and void, otherwise to remain in full force and effect, and the Surety, upon receipt of a resolution of the County Commissioners indicating that the improvements have not been installed or completed, will complete the improvements or pay to the Municipality such amount up to the Principal amount of this bond which will allow the municipality to complete the improvements.

Signed, sealed and dated, this 9th day of April, 1997.

K.E.	Properties, L.L.C. Principal		Frontier Insurance Company Surety
Dere			By: Clui Choad, Attorney-in-Fact
By:_			Alice Rhoads, Attorney-in-Fact

Frontier Insurance Company

POWER OF ATTORNEY

អាពេល All Herr By Chese Presents: That FRONTIER INSURANCE COMPANY, a New York Corporation, having its principal office in Rock Hill, New York, pursuant to the following resolution, adopted by the Board of Directors of the Corporation on the 4th day of November, 1985:

"RESOLVED, that the Chairman of the Board, the President, or any Vice President be, and hereby is, authorized to appoint Attorneys-in-Fact to represent and act for and on behalf of the Company to execute bonds, undertakings, recognizances and other contracts of indemnity and writings obligatory in the nature thereof, and to attach thereto the corporate seal of the Company, in the transaction of its surety business;

"RESOLVED, that the signatures and attestations of such officers and the seal of the Company may be affixed to any such Power of Attorney or to any certificate relating thereto by facsimile, and any such Power of Attorney or certificate bearing such facsimile signatures or facsimile seal shall be valid and binding upon the Company when so affixed with respect to any bond, undertaking, recognizance or other contract of indemnity or writing obligatory in the nature thereof;

"RESOLVED, that any such Attorney-in-Fact delivering a secretarial certification that the foregoing resolutions still be in effect may insert in such certification the date thereof, said date to be not later than the date of delivery thereof by such Attorney-in-Fact."

		to to the later than the date of denvery thereof by such Attorney-in-Fact.
This Power of Attorney	is signed and sealed in	facsimile under and by the authority of the above Resolution.
DOES HEREBY MAKE, C	ONSTITUTE AND APPO	INT: Lewis James Schoor Michael I Schoor Alia Di
La Grange	James I. Moore	Bonnie Kruse Stephen T. Kazmer Dawn L. Morgan , in the State of Illinois and authority hereby conferred in its name, place and stead to sign, execute, acknowledge and
		uaranteeing the performance of contracts other than
State of Illin County of Cook		or permitted in all actions or proceedings or by law ND (\$3,500,000.00) DOLLARS; and to bind FRONTIER
ocon.		artaking was signed by the duly authorized officers of nt to the authority herein given are hereby ratified and
On April 9		
herein, duly commis		s caused this Power of Attorney to be signed by its President , ¹⁹ 90
nown to me to be A1		NY
e corporation descr id instrument in be		Walter & Rhall
WITNESS WHER		WALTER A. RHULEN, President
		before the subscriber, a Notary Public of the State of A. RHULEN of FRONTIER INSURANCE COMPANY to
Commission Expir		d the preceding instrument, and acknowledged the → the Company aforesaid, and that the seal affixed to the

NOTARY AUBLIC S

t Rock Hill, New York, the day and year above written.

iture as an officer were duly affixed and subscribed to the Company, referred to in the preceding instrument,

CHRISTINE I. LANE Notary Public State of New York Sullivan County Clerk's No. 1996 Commission Expires May 2, 1998

CERTIFICATION

I, JOSEPH P. LOUGHLIN, Secretary of FRONTIER INSURANCE COMPANY of Rock Hill, New York, do hereby certify that the foregoing Resolution adopted by the Board of Directors of this Corporation and the Powers of Attorney issued pursuant thereto, are true and correct, and that both the Resolution and the Powers of Attorney are in full force and effect.

In Witness Whereof, I have hereunto set my hand and affixed the facsimile seal of the corporation this 9th day of April 1997

JOSEPH P. LOUGHLIN, Secretary

M

In Cestimony 2

BEFORE THE HAMILTON COUNTY DRAINAGE BOARD IN THE MATTER OF THE Crooked Creek Drain-The Park @ Weston Place Arm #3

NOTICE


TO WHOM IT MAY CONCERN AND	
Notice is hereby given of the Hearing of the Hamilton	n County
Drainage Board on the Crooked Creek Drai	n, on
October 27, 1997 , at 10:00 A.M. in the Commissioners'	s Court,
Hamilton County Judicial Center, One Hamilton County Squa	re
Noblesville, Indiana and which the Maintenance Report of	the
Board have been filed and are available for public inspec	tion in
the Office of the Hamilton County Surveyor.	
Hamilton County Drainag	e Board
ATTEST Nanayellen Olaham Administrative Secretary	


ONE TIME ONLY

CERTIFICATE OF COMPLETION AND COMPLIANCE STORM SEWER

Address of premises on which land alteration was accomplished 106th Street and Shell	borne Road
Inspection Date(s):	Permit No
Relative to plans prepared by: Stoeppelwerth & As	ssociates, Inc.
on <u>2/17</u> , <u>1997.</u>	
I hereby certify that:	
To the best of my knowledge, information a performed and completed in conformity with the im None	proved plan, except
Signature The Parling	Date: 11/11/97
Type Name: Jeffory W. Darling	Phone: (317) 849-5935
Business Address: 9940 Allisonville Road, Fishers,	IN 46038
Surv. X Engr. X Arch. Indiana Regi	stration No. R.L.S. 900017

(SEAL)







Structure:

Kenton C. Ward, Surveyor Phone (317) 776-8495

Fax (317) 776=9628

T.C.:

I.E.:

Suite 146 One Hamilton County Square Noblesville, Indiana 46060=2230

To: Hamilton County Drainage Board

September 2, 1999

Original Plane:

Re: Crooked Creek Drain: The Park at Weston Place Sec. 3 Arm

Attached are as-builts, certificate of completion & compliance, and other information for The Park at Weston Place Sec. 3 Arm. An inspection of the drainage facilities for this section has been made and the facilities were found to be complete and acceptable.

During construction, changes were made to the drain which will alter the plans submitted with my report for this drain dated September 5, 1997. The changes are as follows:

Pine:

		*****	ı ibe.	Longai.	Original Flans:	Difference:
EX. STR.	899.77	897.48]	<u> </u>		1
97	0 900.77	897.75	18	113		<u> </u>
97	0 900.77	897.75				
97	1 901.19	897.99	18	116	117	-1
97	1 901.19	897.99				-
97	901.23	898.18	18	76		
97	2 901.23	898.18				
97	3 900.89	898.44	18	127		
97	3 900.89	898.44	· · · · · · · · · · · · · · · · · · ·			
97	4 902.8	899.03	18	127		
97	4 902.8	899.03	· · · · · · · · · · · · · · · · · · ·			<u> </u>
97	5 902.8	899.43	15	76		
97	5 902.8	899.43				
97	6	899.65	12	101	104	-3
97	7	899.1	·			
97	3 900.89	898.44	12	150		
97	3 900.89	898.44	<u> </u>			
97				251	215	36
97	9 903.61				210	
98		<u> </u>		30		

980	903.6	899.19				
981	904.23	898.5	15	78		
981	904.23	897.47				
EX. STR.	905.57	897.25	15	24		
982	903.1	899.74				
983	903.13	899.53	12	30		
983	903.13	899.53				
984	903.62	899.2	15	65		· · · · · · · · · · · · · · · · · · ·
984	903.62	899.12				
985	905.36	898.26	18	33	34	-1
OFFSITE STORM						-1
950E		898.35				
950F	903.45	899.25	27	403	407	
950F	903.45	899.25		- 100	407	
950C	905.08	899.35	27	47	46	1
950C	905.08	899.35				<u> </u>
950B	904.67	899.9	27	309	318	-9
950B	904.67	899.9			318	- 8
950A	903.8	900.7	27	350		-

6" SSD Streets:

WESTON DRIVE	610.54
VANGUARD CIRCLE	600
BRIGADE CIRCLE	600
	X 2

Total:

3621.08

RCP Pipe Totals:

12	592	- 311
15	494	
18	_311	597

6" SSD Lots:

Total:

The length of the drain due to the changes described above is now 5,018 feet. The length of the offsite drain due to the changes described above is now 1,109 feet.

The non-enforcement was approved by the Board at its meeting on October 27, 1997 and recorded under instrument #9809802696.

The bond or letter of credit from Frontier Insurance Company, number 1060092 and 106089; in the amount of \$85,000 for storm sewers, erosion control, subsurface drains and \$700 for street monumentation was released June 29, 1998.

I recommend the Board approve the drains construction as complete and acceptable.

Sincerely,

Kenton C. Ward,

Hamilton County Surveyor

KCW/slm

Asbuilt Structures

Project: THE PARK @ WESTON PLACE SEC. 3

Eng. Proj. #: 195584b Stoeppelwerth Engineers

Structure: T.C.: I.E.: Pipe: Length: Original Plans: Difference:

EX. STR.	899.77	897.48	<u> </u>		r	
970	900.77	897.75				
970	900.77	897.75	18	113		
971	901.19	897.79	40	446		
971	901.19	897.99	18	116	117	1
972	901.23	898.18	10	70		
972	901.23	898.18	18	76		
973	900.89	898.44	40	407		
973	900.89	898.44	18	127		
974	902.8	899.03	18	407		
974	902.8	899.03	10	127		
975	902.8	899.43	15	70		
975	902.8	899.43	15	76		
976	302.0	899.65	12	404		
977		899.1	12	101	104	-3
973	900.89	898.44	12	450		
973	900.89	898.44		150		
978	901.67	898.97	15			
979	903.61	899.25	[5]	251	215	36
980	903.6	899.19	12	30	<u>-</u> <u>-</u>	
980	903.6	899.19	12	30		
981	904.23	898.5	15	78		
981	904.23	897.47				
EX. STR.	905.57	897.25	15	24		
982	903.1	899.74	13			· · · · · · · · · · · · · · · · · · ·
983	903.13	899.53	12	30		
983	903.13	899.53	12			
984	903.62	899.2	15	65		. <u> </u>
984	903.62	899.12		03		<u></u>
985	905.36	898.26	18	33	24	
OFFSITE STORM		000.20			34	
950E		898.35				
950F	903.45	899.25	27	403	407	
950F	903.45	899.25		703	407	4
950C	905.08	899.35	27	47	46	
950C	905.08	899.35			40	1
950B	904.67	899.9	27	309	318	
950B	904.67	899.9		009	310	-9
950A	903.8	900.7	27	350		
				000		

6" SSD Streets:

WESTON DRIVE	610.54
VANGUARD CIRCLE	600
BRIGADE CIRCLE	600
	X 2

T	ota	l	
	O LU		

3621.08

RCP Pipe Totals:

12	592
 15	494
18	311

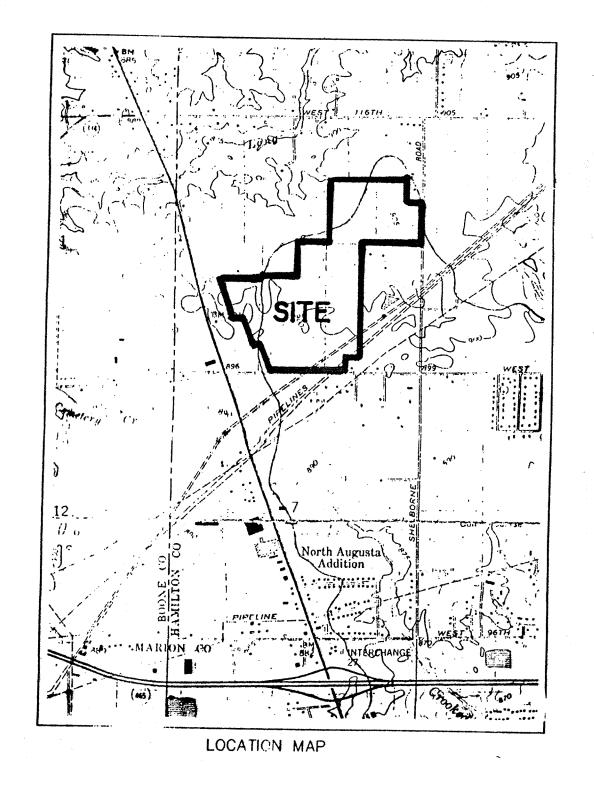
Total Length of Drain: Offsite:

6"	SSD	Lots:
----	-----	-------

_ ,	
Total	•
I O LO	_

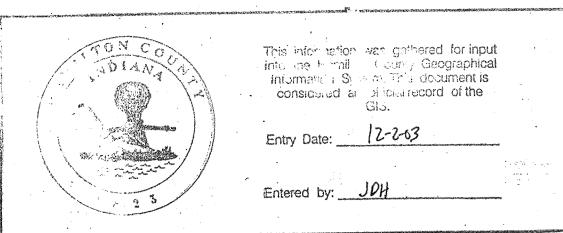
· · · · · · · · · · · · · · · · · · ·

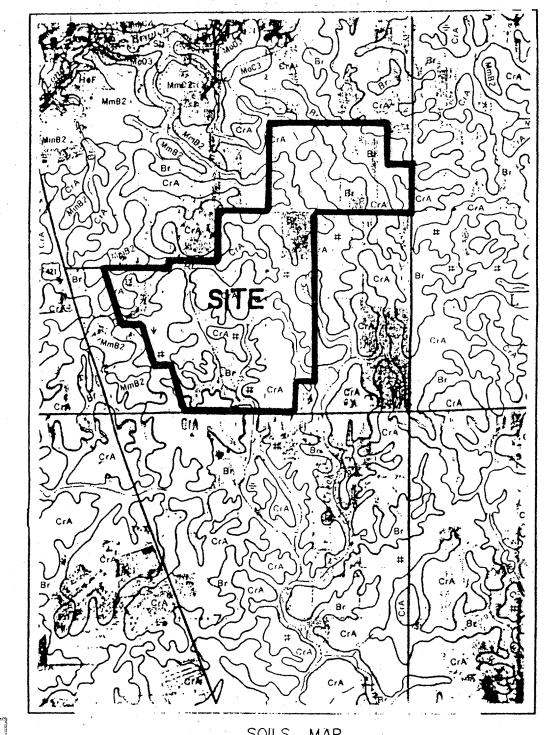
	5,018
	1,109



THE PARK @ WESTON PLACE SECTION THREE

Developed by: ESTRIDGE DEVELOPMENT CO., INC. 1041 WEST MAIN STREET CARMEL, INDIANA 46032 (317) - 846 - 7311






N.O.I. LETTER OPERATOR ESTRIDGE DEVELOPMENT COMPANY, INC

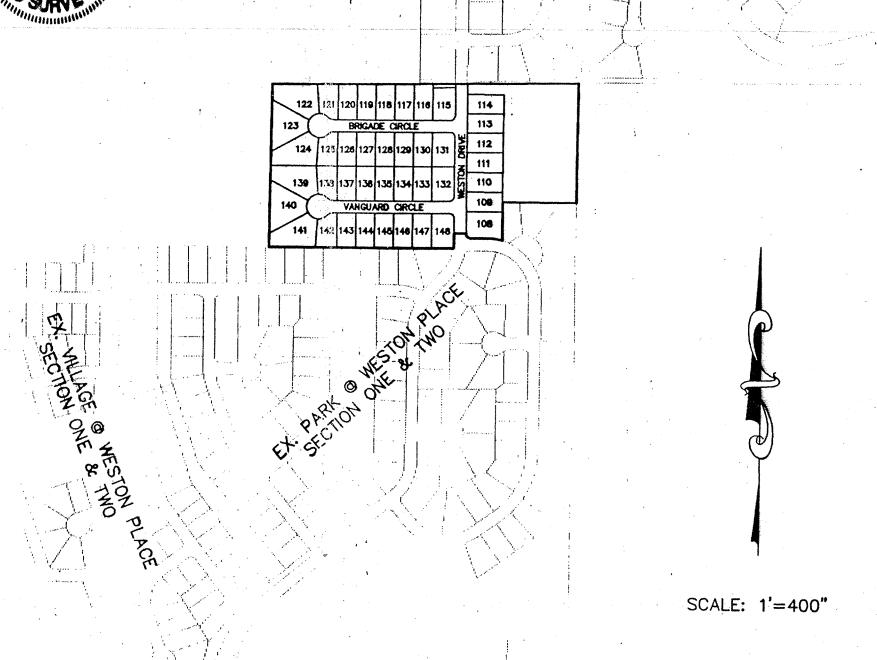
DESCRIPTION COVER SHEET TOPOGRAPHICAL SURVEY SITE DEVELOPMENT PLAN EROSION CONTROL PLAN STREET PLAN & PROFILE STREET PLAN & PROFILE STREET PLAN & PROFILE TRAFFIC CONTROL PLAN 10 | SANITARY SEWER PLAN & PROFILES SANITARY SEWER PLAN & PROFILES 12 STORM SEWER PLAN & PROFILES 13 STORM SEWER PLAN & PROFILES WATER PLAN CONSTRUCTION DETAILS CONSTRUCTION DETAILS CONSTRUCTION DETAILS

	REVISIONS
SHT.	DESCRIPTION
ALL	REV. PER DEV. & TAC COMMENTS 3/3/97
3,4,6, 8-10,13,15	REV. PER TAC COMMENTS 3/20/97
ALL	REV. PER BOUNDRY & STROM CHANGE 5/7/97



DATE Registered Land Surveyor





DESIGN DATA

= 2.25 LOTS/ACRE 41 LOTS 18.239 AC.

WESTON DRIVE BRIGADE CIRCLE VANGUARD CIRCLE

610.54 L.F. 600.00 L.F. 600.00 L.F.

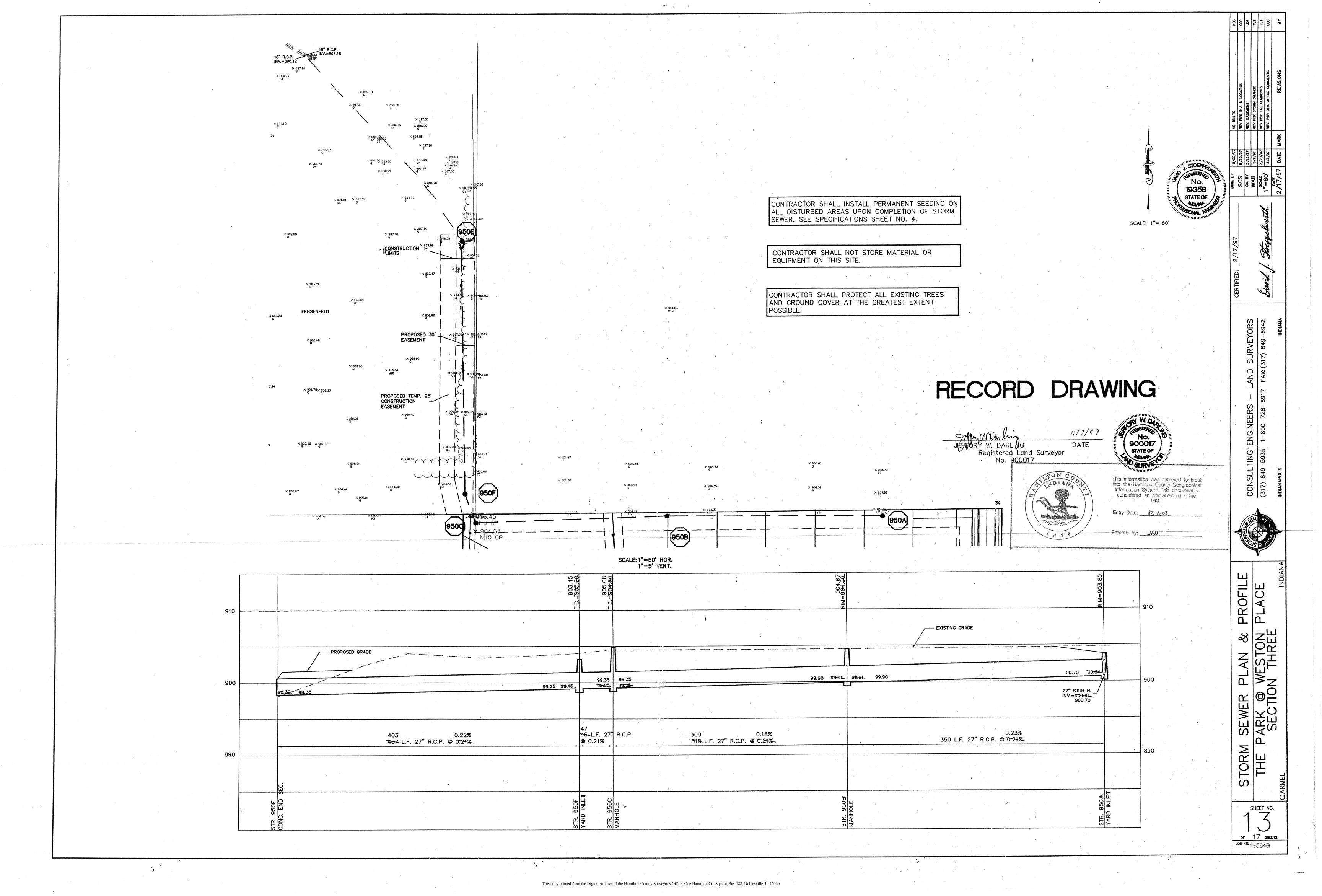
PLANS PREPARED BY:

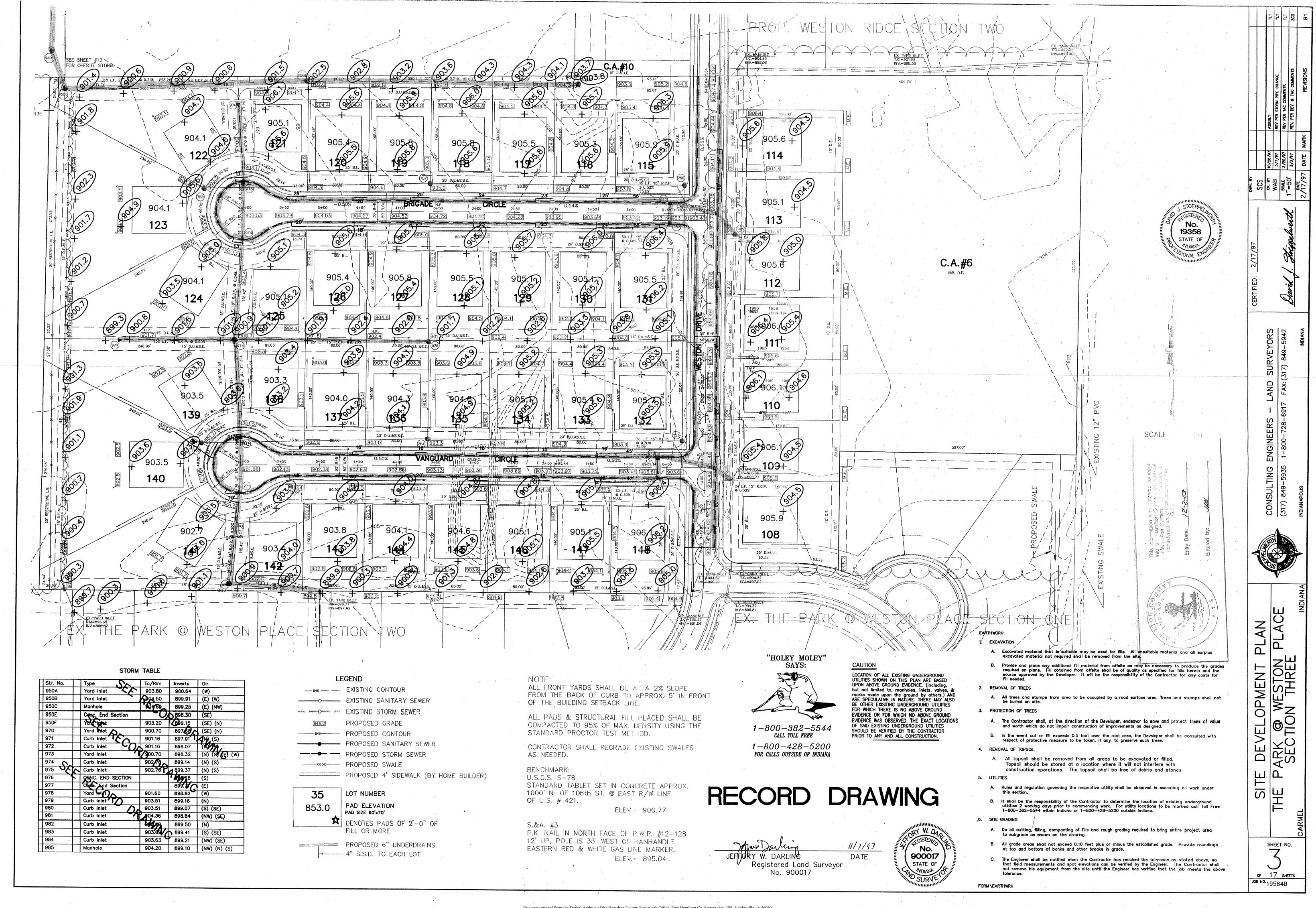
STOEPPELWERTH & ASSOCIATES, INC. CONSULTING ENGINEERS & LAND SURVEYORS 9940 ALLISONVILLE ROAD P.O. BOX 509007 INDIANAPOLIS, INDIANA 46250 PHONE: (317)-849-5935 FAX: (317)-849-5942

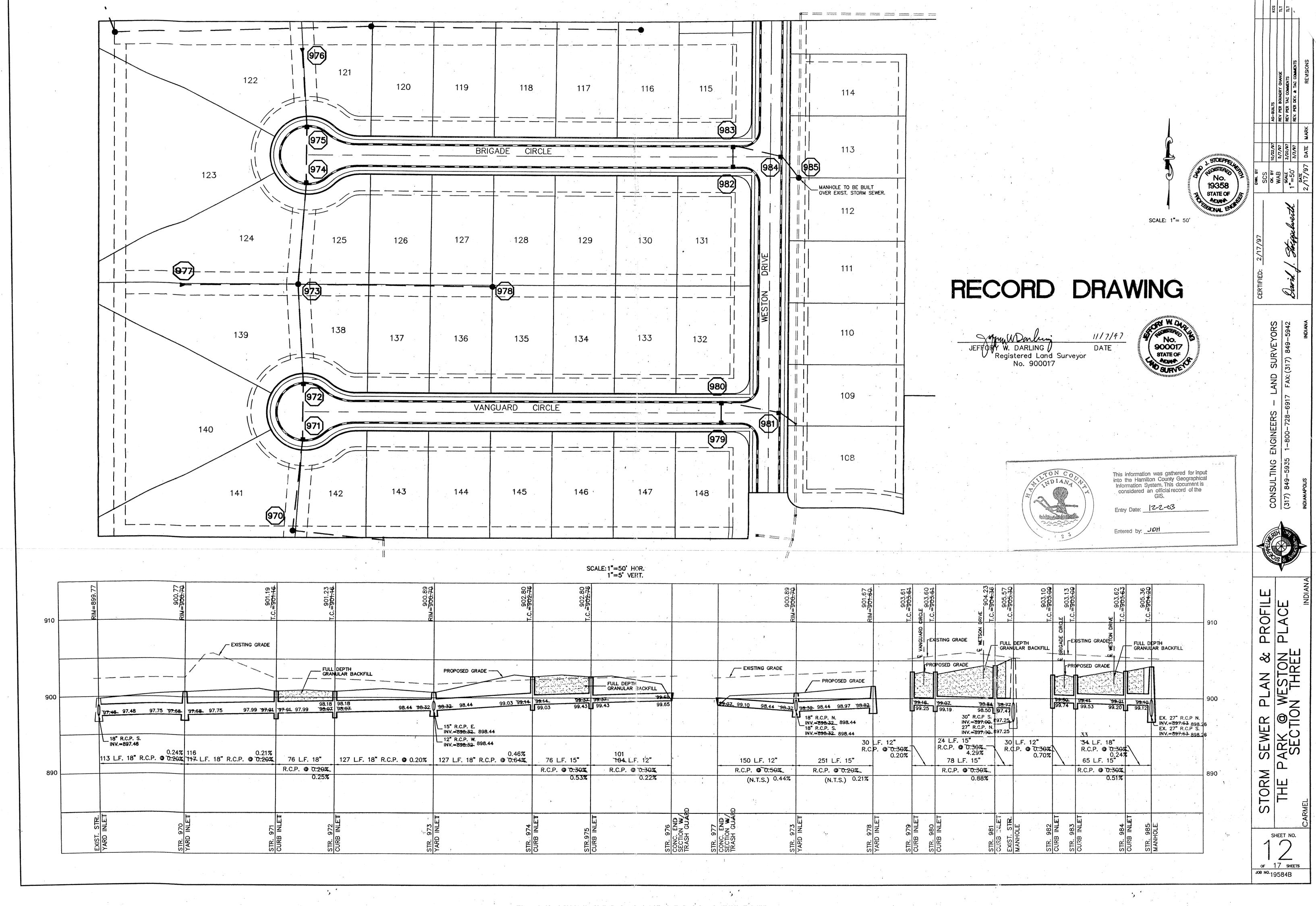
PLANS CERTIFIED BY:

DAVID J. STOEPPELWERTH PROFESSIONAL ENGINEER NO. 19358

106TH STREET







This copy printed from the Digital Archive of the Hamilton County Survéyor's Office; One Hamilton Co. Square, Ste. 188, Noblesville, In 46060