

Kenton C. Ward, CFM Surveyor of Hamilton County Phone (317) 776-8495 Fax (317) 776-9628 Suite 188 One Hamilton County Square Noblesville, Indiana 46060-2230

<...

August 5, 2013

#### TO: Hamilton County Drainage Board

#### RE: Crooked Creek Drain, Extension of North Augusta Arm #1 (Walnut Creek Drive Extension)

Attached is a petition filed by G. William Armstrong of Guarantee Properties Limited Partnership, along with plans, calculations, and quantity summary for an arm extension to the Crooked Creek Drain. This proposed drain is located in Clay Township. I have reviewed the submittals and petition and have found each to be in proper form.

I have made a personal inspection of the land described below. Upon doing so, I believe that the drain is practicable, will improve the public health, benefit a highway and be of public utility and that the costs, damages and expenses of the proposed drain will probably be less than the benefits accruing to the owners of land likely to be benefited. The drain will consist of the following:

12" RCP – 33 feet	18" RCP – 16 feet
15" RCP – 54 feet	24" RCP – 359 feet

The total length of the drain will be 462 feet.

The extension of this arm shall begin at Str. 611 in the plans for Walnut Creek Drive Extension by Civil Site Group, Inc., having project number ADI.002, and last revision date of August 8, 2012. This structure is the terminus of the North Augusta Arm #1, per my report dated December 14, 2009, which was approved by the Board at hearing on February 22, 2010 (See Hamilton County Drainage Board Minutes Book 12, pages 420 to 421). The cost of the arm is to be paid by the petitioner, Guarantee Properties Limited Partnership.

The petitioner has submitted surety for the proposed drain at this time. The sureties which are in the form of a Performance Bond are as follows:

Agent:Bond Safeguard Insurance CompanyDate:July 1, 2013Number:5040921For:Storm SewersAmount:\$88,644.00

This bond covers the original North Augusta Arm #1 of the Crooked Creek Drain and this extension as outlined in this report.

I believe this proposed drain meets the requirements for Urban Drain Classification as set out in IC 36-9-27-67 to 69. Therefore, this drain shall be designated as an Urban Drain.

The parcels involved with this new arm extension are:

Parcel	Owner
17-13-07-04-01-005.000	Armtrust III, LLC
17-13-07-04-01-004.000	Armstrong Family Charitable Trust
17-13-07-04-01-003.000	Armstrong Family Charitable Trust
17-13-07-04-01-002.000	Armstrong Family Charitable Trust
98 <sup>th</sup> Street ROW	City of Carmel

The easement for the drain should be the existing drainage easement as described in the drainage easement granted by Armstrong Family Charitable Trust and Armtrust III, LLC, which are recorded in the Office of the Hamilton County Recorder as instrument numbers 2013024116 and 2013024115, respectively. These are the additional easements described in my report for North Augusta Arm #1.

I recommend that the Board set a hearing for this arm on September 23, 2013.

Sincerely,

at I. W.

Kenton C. Ward, CFM Hamilton County Surveyor

KCW/pll

Come now the Board of Commissioners of Hamilton County, who petition the Hamilton County

Drainage Board as follows:

- 1. They are the duly elected Board of Commissioners of Hamilton County, Indiana.
- 2. That in that capacity they are responsible for the drainage of public highways.
- 3. That they now desire that a regulated drain be reconstructed in Clay Township which involves 98<sup>th</sup> Street and various areas surrounding the road in the drainage shed.
- 4. The names and address of each owner affected by the proposed public drainage are attached hereto, made a part hereof, and marked Exhibit "A", which area of land involved in the proposed drainage area is located in Section 7 Township 17 north, Range 3 east, Hamilton County, Indiana.
- 5. No other public lands or owners are located in the area which would affect improvement.
- 6. That the general route of the proposed drain is the existing drain tile system as shown in Exhibit "B".
- 7. That in the opinion of the Petitioner, the costs, damages, and expenses of the proposed improvement will be less than the benefits which will result to the owners of the land to be benefited thereby.
- 8. That in the opinion of the Petitioner, the proposed improvement will benefit a public highway in Hamilton County, Indiana.
- 9. That the name of the attorney representing Petitioner in the drainage petition is Michael Howard, 694 Logan St., P.O. Box 410, Noblesville, Indiana.
- 10. That Petitioners shall pay the cost of notice and all legal costs if the Petition is dismissed.
- 11. Petitioner shall post a bond, if required, to pay the cost of notice and all legal costs in the case the improvement is not established.

Board of Commissioners of Hamilton County, Indiana BY: Steven BY: BY:

Attest: Dawn Coverdale/Auditor of Hamilton County

STATE OF INDIANA ) ) SS: COUNTY OF HAMILTON)

Subscribed and sworn to before me, A Notary Public this 26 day of October 2009

	Anone and an an an a
BY PTY	KIMBERLY R. RAUCH
	NOTARY PUBLIC
1 10 10 H	HAMILTON COUNTY
SEAL S	MY COMMISSION EXPIRES
PERCENTION OF	JANUARY 31, 2010
My Commission Expires	*****

Kimberly R Racel Notary Public of Hamilton County

viy Commission Expires:

1-31-2010

### IN THE MATTER OF THE CROOKED CREEK DRAIN, NORTH AUGUSTA ARM 2 HAMILTON COUNTY DRAINAGE BOARD

Come now the Board of Commissioners of Hamilton County, who petition the Hamilton County

Drainage Board as follows:

- 1. They are the duly elected Board of Commissioners of Hamilton County, Indiana.
- 2. That in that capacity they are responsible for the drainage of public highways.
- 3. That they now desire that a regulated drain be reconstructed in Clay Township which involves 98<sup>th</sup> Street and various areas surrounding the road in the drainage shed.
- 4. The names and address of each owner affected by the proposed public drainage are attached hereto, made a part hereof, and marked Exhibit "A", which area of land involved in the proposed drainage area is located in Section 7 Township 17 north, Range 3 east, Hamilton County, Indiana.
- 5. No other public lands or owners are located in the area which would affect improvement.
- 6. That the general route of the proposed drain is the existing drain tile system as shown in Exhibit "B".
- 7. That in the opinion of the Petitioner, the costs, damages, and expenses of the proposed improvement will be less than the benefits which will result to the owners of the land to be benefited thereby.
- 8. That in the opinion of the Petitioner, the proposed improvement will benefit a public highway in Hamilton County, Indiana.
- 9. That the name of the attorney representing Petitioner in the drainage petition is Michael Howard, 694 Logan St., P.O. Box 410, Noblesville, Indiana.
- 10. That Petitioners shall pay the cost of notice and all legal costs if the Petition is dismissed.
- 11. Petitioner shall post a bond, if required, to pay the cost of notice and all legal costs in the case the improvement is not established.

Board of Commissioners of Hamilton County, Indiana BY President Holt Steve BY mher Dillinger BY: Altman, Member stine

Attest: Daure Courdal

Dawn Coverdale/Auditor of Hamilton County

STATE OF INDIANA ) ) SS: COUNTY OF HAMILTON)

Subscribed and sworn to before me, A Notary Public this Aladay of October 2009

KIMBERLY R. RAUCH NRY FUE NOTARY PUBLIC NOTAF HAMILTON COUNTY SEAL MY COMMISSION EXPIRES JANUARY 31, 2010 SOFINS

Jotary Public of Hamilt

My Commission Expires:

1-31-2010

Come now the Board of Commissioners of Hamilton County, who petition the Hamilton County

Drainage Board as follows:

- 1. They are the duly elected Board of Commissioners of Hamilton County, Indiana.
- 2. That in that capacity they are responsible for the drainage of public highways.
- 3. That they now desire that a regulated drain be reconstructed in Clay Township which involves 98<sup>th</sup> Street and various areas surrounding the road in the drainage shed.
- 4. The names and address of each owner affected by the proposed public drainage are attached hereto, made a part hereof, and marked Exhibit "A", which area of land involved in the proposed drainage area is located in Section 7 Township 17 north, Range 3 east, Hamilton County, Indiana.
- 5. No other public lands or owners are located in the area which would affect improvement.
- 6. That the general route of the proposed drain is the existing drain tile system as shown in Exhibit "B".
- 7. That in the opinion of the Petitioner, the costs, damages, and expenses of the proposed improvement will be less than the benefits which will result to the owners of the land to be benefited thereby.
- 8. That in the opinion of the Petitioner, the proposed improvement will benefit a public highway in Hamilton County, Indiana.
- 9. That the name of the attorney representing Petitioner in the drainage petition is Michael Howard, 694 Logan St., P.O. Box 410, Noblesville, Indiana.
- 10. That Petitioners shall pay the cost of notice and all legal costs if the Petition is dismissed.
- 11. Petitioner shall post a bond, if required, to pay the cost of notice and all legal costs in the case the improvement is not established.

Board of Commissioners of Hamilton County, Indiana

B Holt. Pr BY Steven Dillinger. Member BY Altman.

Attest: Dawn Coverdale/Auditor of Hamilton County

STATE OF INDIANA ) ) SS: COUNTY OF HAMILTON)

Subscribed and sworn to before me, A Notary Public this <u>26</u> day of <u>October</u> 2009



My Commission Expires:

-31-2010

# **Exhibit** A

Parcel - 17-13-07-00-24-009.000

.

Owner: West Carmel Marketplace Owners Association Inc 191 West Nationwide Blvd. Suite 200 Columbus, OH 43215-2558

# Exhibit B



STATE OF INDIANA ) ) ss: COUNTY OF HAMILTON ) BEFORE THE HAMILTON COUNTY DRAINAGE BOARD NOBLESVILLE, INDIANA

IN THE MATTER OF THE RECONSTRUCTION OF THE Crooked Creek Drain, Extension of North Augusta Arm #1 (Walnut Creek Drive Extension)

#### FINDINGS AND ORDER FOR RECONSTRUCTION

The matter of the proposed Reconstruction of the **Crooked Creek** Drain, Extension of North Augusta Arm #1 (Walnut Creek Drive Extension) came before the Hamilton County Drainage Board for hearing on September 23, 2013, on the Reconstruction Report consisting of the report and the Schedule of Damages and Assessments. The Board also received and considered the written objection of an owner of certain lands affected by the proposed Reconstruction, said owner being:

Evidence was heard on the Reconstruction Report and on the aforementioned objections.

The Board, having considered the evidence and objections, and, upon motion duly made, seconded and unanimously carried, did find and determine that the costs, damages and expenses of the proposed Reconstruction will be less than the benefits accruing to the owners of all land benefited by the Reconstruction.

The Board having considered the evidence and objections, upon motion duly made, seconded and unanimously carried, did adopt the Schedule of Assessments as proposed, subject to amendment after inspection of the subject drain as it relates to the lands of any owners which may have been erroneously included or omitted from the Schedule of Assessments.

The Board further finds that it has jurisdiction of these proceedings and that all required notices have been duly given or published as required by law.

Wherefore, it is ORDERED, that the proposed Reconstruction of the Crooked Creek Drain, Extension of North Augusta Arm #1 (Walnut Creek Drive Extension) be and is hereby declared established.

Thereafter, the Board made inspection for the purpose of determining whether or not the lands of any owners had been erroneously included or excluded from the Schedule of Assessments. The Board finds on the basis of the reports and findings at this hearing as follows:

COUNTY DRAINAGE BOARD

Member

ATTEST:

To: Hamilton County Drainage Board

Date: October 19, 2009

Re: Crooked Creek Drain

Guarantee Properties Limited Partnership (Here-in-after "Petitioner"), hereby petitions

the Hamilton County Drainage Board under IC 36-9-27-66 for an arm to be installed to the

Crooked Creek Drain, to be known as North Augusta Arm 1, in order to serve the property of the

petitioner. The petitioner, in support of said petition, advises the Board that:

- 1. The Crooked Creek Drain is presently on a maintenance program and that land of the petitioner is assessed as benefited by the maintenance of the regulated drain
- 2. There is no known adequate open or tiled drain connecting the land of the petitioner with the regulated drain.
- 3. The waters from the petitioners land flow over or through land owned by others but is subject to a regulated drain easement to reach the regulated drain.
- 4. The general route of the proposed new regulated drain and method of construction is shown on Exhibit "A" which is attached.
- 5. Petitioner agrees to pay all legal and construction costs involved with the construction of the proposed new arm of the regulated drain and the design cost of Arm 2.

Signed Printed G. WILLIAM ARMSTRONG GEN MARANTEE PROPERTIES LIMITED PART Annothong.

This copy is from the Digital Archive of the Hamilton County Surveyor's Office; Noblesville, In 46060

73,870

# **Engineer's Opinion of Probable Costs**

Armstrong Property - Carmel, IN

### North Augusta Arm #1 Drainage Connection 5/15/2012

ltem No.	Description	Quantity	Units	Unit Price	Total Price
1	Erosion Control & Seeding	1244	Square Yards	\$ 1.50	\$ 0 -1,866
2	Mobilization / Demobilization & Construction Engineering / Site Layout	1	Lump Sum	\$ 5,000	\$ 0-5,000
3	Rip-Rap Stabilization	74	Square Yards	\$ 6.00	\$ 444
4	Tree Removal / Replacement	3	Each	\$ 500	\$ 0 1,500
5	6-inch Perforated/Sock SSD (Includes #8 stone)	400	Linear Feet	\$ 14.00	\$ 5,600
6	Site Grading Restoration / Finish Grading	1244	Square Yards	\$ 2.75	\$ 0 3,421
7	24" RCP Storm Sewer	421	Linear Feet	\$ 54.00	\$ 22,734
8	24" RCP End Section	1	Each	\$ 1,500.00	\$ 1,500
9	18" RCP Storm Sewer	61	Linear Feet	\$ 32.00	\$ 1,952
10	15" RCP Storm Sewer	58	Linear Feet	\$ 31.00	\$ 1,798
11	12" RCP Storm Sewer	33	Linear Feet	\$ 24.00	\$ 792
12	6' Dia. Storm MH w/ Casting (7.5' Deep) Str. #611	1	Each	\$ 6,500.00	\$ 6,500
13	6' Dia. Storm MH w/ Casting (11' Deep) Str. #613	1	Each	\$ 7,500.00	\$ 7,500
14	5' Dia. Storm MH w/ Casting (7.5' Deep)	3	Each	\$ 4,000.00	\$ 12,000
15	4' Dia. Storm MH w/ Casting (7.5' Deep)	3	Each	\$ 3,250.00	\$ 9,750
16	Inlet Type J w/ Casting (5' Deep)	1	Each	\$ 1,800.00	\$ 1,800
17	Inlet Type A w/ Casting (3' Deep)	1	Each	\$ 1,500.00	\$ 1,500
18	Snout BMP Str. #613	1	Each	\$ 1,200.00	\$ 0 <del>1,200</del>

Estimated Total Construction Costs = \$ -86,857



MAY 1 7 2012

# +CDB-2013-60038



#### BOND SAFEGUARD INSURANCE COMPANY Woodridge, IL 60517

#### SUBDIVISION PERFORMANCE BOND

#### BOND #5040921

KNOW ALL MEN BY THESE PRESENTS, That we, Armtrust V, LLC, 10654 Sunset Point Lane, Fishers, IN 46037, as Principal, and Bond Safeguard Insurance Company, 900 S. Frontage Road, Suite 250, Woodridge, IL 60517, as Surety, are held and firmly bound unto the Hamilton County Board of Commissioners, One Hamilton County Square, Noblesville, IN 46060 as Owner, in the sum of **\*\*Eighty Eight** Thousand Six Hundred Forty-Four and 00/100 **\*\*Dollars (\$88,644.00)** for payment of which we firmly bind ourselves, our heirs, executors, administrators, and assigns.

**THE CONDITION OF THIS BOND** is such that if the said Principal shall complete the construction of **Armstrong Property**, **North Augusta Arm #1 Drainage Connection** according to the approved plans and specifications on file with the **Hamilton County Board of Commissioners**, then this obligation is null and void, otherwise to remain in full force and effect.

**IN WITNESS WHEREOF**, we have hereunto set our hands and seal this 1st Day of July, 2013.

Armtrust V, LLC

Bond Safeguard Insurance Company

4RM STRONG

By: Ochange M. Batt

Deborah M. Roth, Attorney-in-Fact

American Contracting Services, Inc. 340 E. Thompson Road Indianapolis, IN 46227 (317) 780-1919 POWER OF ATTORNEY

Bond Safeguard INSURANCE COMPANY

its true and lawful Attorney(s)-In-Fact to make, execute, seal and deliver for, and on its behalf as surety, any and all bonds, undertakings or other writings obligatory in nature of a bond.

This authority is made under and by the authority of a resolution which was passed by the Board of Directors of **BOND SAFEGUARD INSURANCE COMPANY** on the 7th day of November, 2001 as follows:

Resolved, that the President of the Company is hereby authorized to appoint and empower any representative of the Company or other person or persons as Attorney-In-Fact to execute on behalf of the Company any bonds, undertakings, policies, contracts of indemnity or other writings obligatory in nature of a bond not to exceed \$1,000,000.00, One Million Dollars, which the Company might execute through its duly elected officers, and affix the seal of the Company thereto. Any said execution of such documents by an Attorney-In-Fact shall be as binding upon the Company as if they had been duly executed and acknowledged by the regularly elected officers of the Company. Any Attorney-In-Fact, so appointed, may be removed for good cause and the authority so granted may be revoked as specified in the Power of Attorney.

Resolved, that the signature of the President and the seal of the Company may be affixed by facsimile on any power of attorney granted, and the signature of the Assistant Secretary, and the seal of the Company may be affixed by facsimile to any certificate of any such power and any such power or certificate bearing such facsimile signature and seal shall be valid and binding on the Company. Any such power so executed and sealed and certificate so executed and sealed shall, with respect to any bond or undertaking to which it is attached, continue to be valid and binding on the Company.

IN WITNESS THEREOF, **BOND SAFEGUARD INSURANCE COMPANY** has caused this instrument to be signed by its President, and its Corporate seal to be affixed this 7<sup>th</sup> day of November, 2001.



BOND SAFEGUARD INSURANCE COMPANY

David E. Campbell President

#### ACKNOWLEDGEMENT

On this 7th day of November, 2001, before me, personally came David E. Campbell to me known, who being duly sworn, did depose and say that he is the President of **BOND SAFEGUARD INSURANCE COMPANY**, the corporation described in and which executed the above instrument; that he executed said instrument on behalf of the corporation by authority of his office under the By-laws of said corporation.

"OFFICIAL SEAL" MAUREEN K. AYE Notary Public, State of Illinois My Commission Expires 09/21/13

Maureen K. Aye Notary Public

#### CERTIFICATE

I, the undersigned, Assistant Secretary of **BOND SAFEGUARD INSURANCE COMPANY**, An Illinois Insurance Company, DO HEREBY CERTIFY that the original Power of Attorney of which the foregoing is a true and correct copy, is in full force and effect and has not been revoked and the resolutions as set forth are now in force.

Signed and Sealed at Woodridge, Illinois this_	1st	Day of _July	, <sub>20</sub> 13
AN ILLINOIS INSURANCE		P	hilip Laun
			* Philip G. Lauer

Assistant Secretary

"WARNING: Any person who knowingly and with intent to defraud any insurance company or other person, files an application for insurance or statement not complete the statement of the statement

#### BEFORE THE HAMILTON COUNTY DRAINAGE BOARD IN THE MATTER OF

#### Crooked Creek Drain, Extension of North Augusta Arm #1 (Walnut Creek Drive Extension)

#### NOTICE

To Whom It May Concern and:\_\_\_\_\_

Notice is hereby given of the hearing of the Hamilton County Drainage Board concerning the reconstruction of the **Crooked Creek Drain, Extension of North Augusta Arm #1 (Walnut Creek Drive Extension)** on **September 23, 2013** at 9:15 A.M. in Commissioners Court, Hamilton County Judicial Center, One Hamilton County Square, Noblesville, Indiana. Construction and maintenance reports of the Surveyor and the Schedule of Assessments proposed by the Drainage Board have been filed and are available for public inspection in the office of the Hamilton County Surveyor.

Hamilton County Drainage Board

Attest:Lynette Mosbaugh

ONE TIME ONLY

This copy is from the Digital Archive of the Hamilton County Surveyor's Office; Noblesville, In 46060

STATE	OF	INDIANA	)		
			)	SS	
			)		

COUNTY OF HAMILTON )

BEFORE THE HAMILTON

DRAINAGE BOARD

IN THE MATTER OF Crooked Creek Drain, Extension of North Augusta Arm #1 (Walnut Creek Drive Extension)

#### NOTICE

Notice is hereby given that the Hamilton County Drainage Board at its regular meeting **September 23, 2013** adopted the reconstruction report of the Surveyor and the Amended Schedule of damages and assessments including annual assessment for periodic maintenance, finding that the costs, damages and expense of the proposed improvement would be less than the benefits which will result to the owner of lands benefited thereby.

The Board issued an order declaring the proposed improvement established. Such findings and order were marked filed and are available for inspection in the Office of the Hamilton County Surveyor.

If judicial review of the findings and order of the Board is not requested pursuant to Article VIII of the 1965 Indiana Drainage Code as amended within twenty (20) days from the date of publication of this notice, the findings and order shall become conclusive.

#### HAMILTON COUNTY DRAINAGE BOARD

BY: Christine Altman PRESIDENT

ATTEST: Pamela Louks SECRETARY

This copy is from the Digital Archive of the Hamilton County Surveyor's Office; Noblesville, In 46060

STATE OF INDIANA	)	
	) SS	BEFORE THE HAMILTON
	)	
COUNTY OF HAMILTO	N )	DRAINAGE BOARD

#### IN THE MATTER OF Crooked Creek Drain, Extension of North Augusta Arm #1 (Walnut Creek Drive Extension)

#### NOTICE

Notice is hereby given that the Hamilton County Drainage Board at its regular meeting **September 23, 2013** adopted the reconstruction report of the Surveyor and the Amended Schedule of damages and assessments including annual assessment for periodic maintenance, finding that the costs, damages and expense of the proposed improvement would be less than the benefits which will result to the owner of lands benefited thereby.

The Board issued an order declaring the proposed improvement established. Such findings and order were marked filed and are available for inspection in the Office of the Hamilton County Surveyor.

If judicial review of the findings and order of the Board is not requested pursuant to Article VIII of the 1965 Indiana Drainage Code as amended within twenty (20) days from the date of publication of this notice, the findings and order shall become conclusive.

#### HAMILTON COUNTY DRAINAGE BOARD

BY: Christine Altman PRESIDENT

ATTEST: Lynette Mosbaugh SECRETARY

This copy is from the Digital Archive of the Hamilton County Surveyor's Office; Noblesville, In 46060



#### DRAINAGE EASEMENT

2013024115 EASEMENTS \$0.00 04/18/2013 03:44:20P 4 PGS Mary L. Clark HAMILTON County Recorder IN Recorded as Presented

1of 3

THIS INDENTURE WITNESSETH: That ARMTICUST THE LLC

(referred to herein as the "Grantor") for good and valuable consideration, the receipt and sufficiency of which are hereby acknowledged, does hereby convey to the Board of Commissioners of Hamilton County, ("Grantee") a non-exclusive perpetual easement through, upon, over, along and across the following described real property located in Hamilton County, Indiana, ("the Easement") to-wit;

#### See Exhibit A.

This Easement is granted for the purpose of providing overland or subsurface paths and courses for the construction, maintenance, preservation of storm drainage. The Grantor reserves for themselves and their successors and assigns the right to use the Easement for any uses which are not inconsistent with the purposes herein. However, in the event the Grantor, or their successors, elect or desire to do any construction or alterations to the Real Estate within the Easement, they shall do so only upon approval of the Grantee. The Grantor further agrees that they shall not grant any easements to any other utilities, or other persons, through the real estate described herein, without the consent of the Grantees, and if said grants are given, those easements shall be subject to the Grantee's rights to regulate and permit construction or alteration with the Easement.

In the event the Grantee, its employees, or contractors are required to come upon the real estate contained in the Easement to replace, restore, or clear any drainage structures, ditches, drains, or swales contained therein, the Grantee shall only be liable to restore the Grantor's real estate to its previous grade, and to re-seed and undertake erosion control measures as are required by 327 IAC15-5 as amended. The Grantee, its employees, or contractors shall not be liable to Grantor, or his successor in title, for any improvements to the real estate, landscaping, sod, or any other improvements within the Easement which are damaged in the course of the repair of the drainage structure, ditches, drains, or swales contained in the Easement area.

This copy is from the Digital Archive of the Hamilton County Surveyor's Office, Noblesville, In 46060

This Drainage Easement and the agreements herein shall run with the land and shall be binding upon and inure to the benefit of the Grantor and its successors and assigns and upon the Grantee and its successors.

IN WITNESS WHEREOF, The Grantor has executed this Drainage Easement on this

2 day of May ,20/2.

GRANTOR ; ARMTRUST IT LLC

ampete

STATE OF INDIANA SS: COUNTY OF HAMILTON )

Subscribed and sworn to before me, a N	lotary P	ublic this <u>Jnd</u> da	y of Maly,
$20 \frac{12}{personally}$ appeared the within named	6.	Willton	Amstring
			F

and acknowledged the execution of the foregoing document.

WITNESS my hand and official seal.



Jusc J. Sich

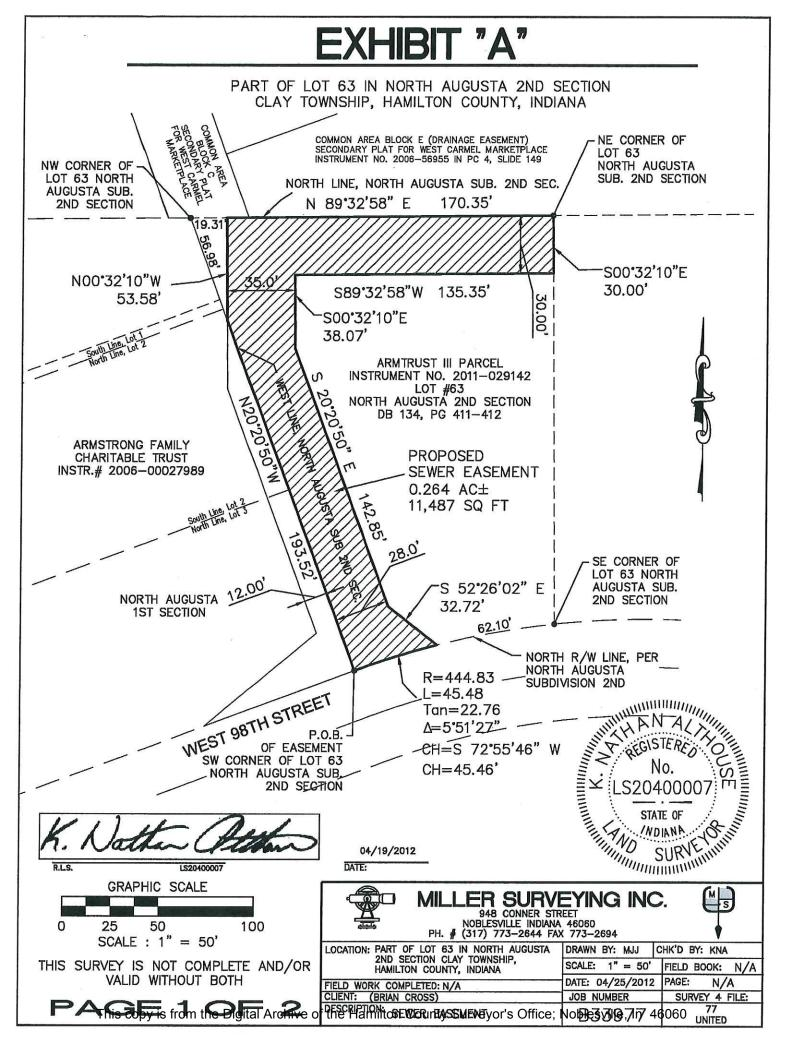
Notary Public, Residing in Hamilton County, IN

My Commission Expires:

-10-201

This instrument prepared by Michael A. Howard, Attorney at Law, 694 Logan Street, P.O. Box 309, Noblesville, Indiana 46060, (317) 773-4212.

2of 3 Form revised 01/02/02 مطالبة عليه المعالية عليه المعالية المعالية المعالية المعالية المعالية المعالية المعالية المعالية المعالية الم



# EXHIBIT "A"

PART OF LOT 63 IN NORTH AUGUSTA 2ND SECTION CLAY TOWNSHIP, HAMILTON COUNTY, INDIANA

## LAND DESCRIPTION

PART OF LOT 63 IN NORTH AUGUSTA 2ND SECTION IN CLAY TOWNSHIP. HAMILTON COUNTY, INDIANA, DESCRIBED AS FOLLOWS:

BEGINNING AT THE SOUTHWEST CORNER OF LOT 63 IN NORTH AUGUSTA, 2ND SECTION RECORDED IN DEED BOOK 134 PAGE 411-412 IN THE RECORDER'S OFFICE OF HAMILTON COUNTY INDIANA; THENCE ON THE WEST LINE OF LOT 63 NORTH 20 DEGREES 20 MINUTES 50 SECONDS WEST (ASSUMED BEARING) 193.52 FEET; THENCE NORTH 00 DEGREES 32 MINUTES 10 SECONDS WEST 53.58 FEET TO THE NORTH LINE OF SAID LOT 63; THENCE ON SAID NORTH LINE NORTH 89 DEGREES 32 MINUTES 58 SECONDS EAST 170.35 FEET TO THE NORTHEAST CORNER OF SAID LOT 63: THENCE ON THE EAST LINE OF SAID LOT 63 SOUTH 00 DEGREES 32 MINUTES 10 SECONDS EAST 30.00 FEET; THENCE SOUTH 89 DEGREES 32 MINUTES 58 SECONDS WEST 135.35 FEET; THENCE SOUTH 00 DEGREES 32 MINUTES 10 SECONDS EAST 38.07 FEET; THENCE SOUTH 20 DEGREES 20 MINUTES 50 SECONDS EAST 142.85 FEET; THENCE SOUTH 52 DEGREES 26 MINUTES 02 SECONDS EAST 32.72 FEET TO NON-TANGENT CURVE ON THE SOUTH LINE OF LOT 63 WITH A RADIUS OF 444.83 FEET AND THE CENTRAL ANGLE OF 5 DEGREES 51 MINUTES 27 SECONDS; THENCE ON THE ARC OF SAID CURVE 45.48 FEET WITH A CHORD BEARING SOUTH 72 DEGREES 55 MINUTES 46 SECONDS WEST 45.46 FEET TO THE POINT OF BEGINNING, CONTAINING 0.264 ACRES MORE OR LESS.

THE WITHIN LAND DESCRIPTION AND/OR		No. LS20400007 STATE OF NO. SURVENING
EXHIBIT DRAWING WAS PREPARED BASED UPON RECORD INFORMATION AND/OR PRIOR SURVEYS OF THE PARENT TRACT. NO FIELD SURVEY WAS PERFORMED AND NO MONUMENTS WERE SET WITH THIS WORK.	K. Nathan Atta	04/19/2012 DATE:
THIS LAND DESCRIPTION IS SUBJECT TO CHANGE BASED UPON A REVIEW OF A CURRENT BOUNDARY SURVEY OF THE PREMISES.		46060 773–2694
HIS SURVEY IS NOT COMPLETE AND/OR VALID WITHOUT BOTH	LOCATION: PART OF LOT 63 IN NORTH AUGUSTA 2ND SECTION CLAY TOWNSHIP, HAMILTON COUNTY, INDIANA FIELD WORK COMPLETED: N/A CLIENT: (BRIAN CROSS)	DRAWN BY: MJJ CHK'D BY: KNA   SCALE: 1" = 50' FIELD BOOK: N/A   DATE: 04/25/2012 PAGE: N/A   JOB NUMBER SURVEY 4 FILE:
PAGE topy is nom the Digital Archive o	DESCRIPTION: the Hamiltose WER Into SEVIENE yor's Office; I	Not 10 77 46060 77 UNITED

#### DRAINAGE EASEMENT

2013024116 EASEMENTS \$0.00 04/18/2013 03:44:20P 4 PGS Mary L. Clark HAMILTON County Recorder IN Recorded as Presented

1of 3

THIS INDENTURE WITNESSETH: That ARMSTRONG FAMILY CHARLITABLE THUS

(referred to herein as the "Grantor") for good and valuable consideration, the receipt and sufficiency of which are hereby acknowledged, does hereby convey to the Board of Commissioners of Hamilton County, ("Grantee") a non-exclusive perpetual easement through, upon, over, along and across the following described real property located in Hamilton County, Indiana, ("the Easement") to-wit;

#### See Exhibit A.

This Easement is granted for the purpose of providing overland or subsurface paths and courses for the construction, maintenance, preservation of storm drainage. The Grantor reserves for themselves and their successors and assigns the right to use the Easement for any uses which are not inconsistent with the purposes herein. However, in the event the Grantor, or their successors, elect or desire to do any construction or alterations to the Real Estate within the Easement, they shall do so only upon approval of the Grantee. The Grantor further agrees that they shall not grant any easements to any other utilities, or other persons, through the real estate described herein, without the consent of the Grantees, and if said grants are given, those easements shall be subject to the Grantee's rights to regulate and permit construction or alteration with the Easement.

In the event the Grantee, its employees, or contractors are required to come upon the real estate contained in the Easement to replace, restore, or clear any drainage structures, ditches, drains, or swales contained therein, the Grantee shall only be liable to restore the Grantor's real estate to its previous grade, and to re-seed and undertake erosion control measures as are required by 327 IAC15-5 as amended. The Grantee, its employees, or contractors shall not be liable to Grantor, or his successor in title, for any improvements to the real estate, landscaping, sod, or any other improvements within the Easement which are damaged in the course of the repair of the drainage structure, ditches, drains, or swales contained in the Easement area.

Form revised 01/02/02. Addition County Surveyor's Office; Noblesville, In 46060 the Hamilton County Surveyor's Affice; Noblesville, In This Drainage Easement and the agreements herein shall run with the land and shall be binding upon and inure to the benefit of the Grantor and its successors and assigns and upon the Grantee and its successors.

IN WITNESS WHEREOF, The Grantor has executed this Drainage Easement on this

day of May ,2012


GRANTOR " A pan STREAL FAMILY CHARITABLE TRUST.

TRUSTEE

STATE OF INDIANA SS: COUNTY OF HAMILTON)

Subscribed and sworn to before me, a Notary Public this <u>2nd</u> day of <u>Mau</u>	
20 Depersonally appeared the within named 6. William Armstron	3
	F

and acknowledged the execution of the foregoing document.



Lusc J. Dicha

Notary Public, Residing in Hamilton County, IN

My Commission Expires:

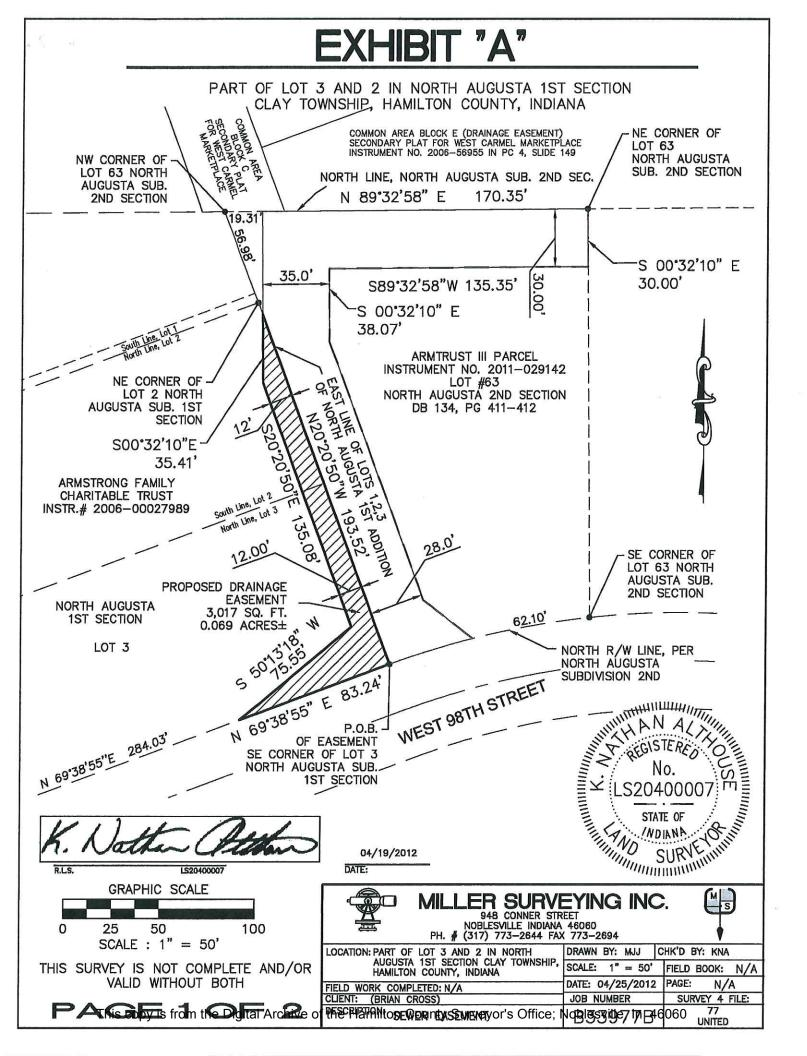
201

This instrument prepared by Michael A. Howard, Attorney at Law, 694 Logan Street, P.O. Box 309, Noblesville, Indiana 46060, (317) 773-4212.

2of 3

Form revised 01/02/02

Adome PDF Fillable Form on the Digital Archive of the Hamilton County Surveyor's Office; Noblesville, In 46060



# (HIBIT "A

PART OF LOT 3 AND 2 IN NORTH AUGUSTA 1ST SECTION CLAY TOWNSHIP, HAMILTON COUNTY, INDIANA

## LAND DESCRIPTION

A PART OF LOTS 2 AND 3 IN NORTH AUGUSTA 1ST ADDITION IN CLAY TOWNSHIP. HAMILTON COUNTY, INDIANA, DESCRIBED AS FOLLOWS:

BEGINNING AT THE SOUTHEAST CORNER OF LOT 3 IN NORTH AUGUSTA 1ST SECTION RECORDED IN RECORD 132 PAGE 446 IN THE OFFICE OF THE RECORDER OF HAMILTON COUNTY, INDIANA; THENCE ON THE EAST LINE OF LOTS 3 AND 2 OF SAID NORTH AUGUSTA 1ST SECTION NORTH 20 DEGREES 20 MINUTES 50 SECONDS WEST (ASSUMED BEARING) 193.52 FEET; THENCE SOUTH 00 DEGREES 32 MINUTES 10 SECONDS 35.41 FEET; THENCE SOUTH 20 DEGREES 20 MINUTES 50 SECONDS EAST 135.08 FEET; THENCE SOUTH 50 DEGREES 13 MINUTES 18 SECONDS WEST 75.55 FEET TO THE SOUTH LINE OF SAID LOT 3; THENCE ON SAID SOUTH LINE NORTH 69 DEGREES 38 MINUTES 55 SECONDS EAST 83.24 FEET TO THE POINT OF BEGINNING. CONTAINING 0.069 ACRES MORE OR LESS.



"THE WITHIN LAND DESCRIPTION AND/OR EXHIBIT DRAWING WAS PREPARED BASED UPON RECORD INFORMATION AND/OR PRIOR SURVEYS OF THE PARENT TRACT. NO FIELD SURVEY WAS PERFORMED AND NO MONUMENTS WERE SET WITH THIS WORK.	K. Nathan Atta		04/27/2012 ATE:
THIS LAND DESCRIPTION IS SUBJECT TO CHANGE BASED UPON A REVIEW OF A CURRENT BOUNDARY SURVEY OF THE PREMISES.	948 CONNER STR 948 CONNER STR NOBLESVILLE INDIANA PH. ∉ (317) 773-2644 FAX	EET 46060	. Ms
	LOCATION: PART OF LOT 3 AND 2 IN NORTH AUGUSTA 1ST SECTION CLAY TOWNSHIP.		HK'D BY: KNA
HIS SURVEY IS NOT COMPLETE AND/OR	HAMILTON COUNTY, INDIANA	SCALE: $1'' = 60'$	FIELD BOOK: N/A
VALID WITHOUT BOTH	FIELD WORK COMPLETED: N/A	DATE: 04/27/2012	PAGE: N/A
	CLIENT: (BRIAN CROSS)	JOB NUMBER	SURVEY 4 FILE:
PAGE is from the Digital Archive o	the Hamiltor Wern to Stand yor's Office; I	NBBB3997,76B46	060 UNITED



Kenton C. Ward, CFM Surveyor of Hamilton County Phone (317) 776-8495 Fax (317) 776-9628 Suite 188 One Hamilton County Square Noblesville, Indiana 46060-2230 RECON

#### To: Hamilton County Drainage Board

#### July 16, 2014

#### Re: Crooked Creek: Walnut Creek Dr. Extension

Attached are as-builts, certificate of completion & compliance, and other information for Walnut Creek Dr. Extension. An inspection of the drainage facilities for this section has been made and the facilities were found to be complete and acceptable.

During construction, changes were made to the drain, which will alter the plans submitted with my report for this drain-dated August 5, 2013. The report was approved by the Board at the hearing held September 23, 2013. (See Drainage Board Minutes Book 15, Pages 176-177) The changes are as follows:

The 12" RCP was shortened from 33 feet to 28 feet. The 15" RCP was shortened from 54 feet to 47 feet. The 18" RCP was lengthened from 16 feet to 36 feet. The 24" RCP was lengthened from 359 feet to 425 feet. The length of the drain due to the changes described above is now **536 feet**.

The drainage easements are those as outlined in my original report and recorded under instrument numbers #2013024116 and #2013024115.

The following sureties were guaranteed by Bond Safeguard Insurance Company and released by the Board on its July 14, 2014 meeting.

Bond-LC No: 5040921 Insured For: Storm Sewers Amount: \$88,644.00 Issue Date: July 1, 2013 I recommend the Board approve the drain's construction as complete and acceptable.

Sincerely,

Kenton C. Ward, CFM Hamilton County Surveyor

KCW/slm

#### CERTIFICATE OF COMPLETION AND COMPLIANCE

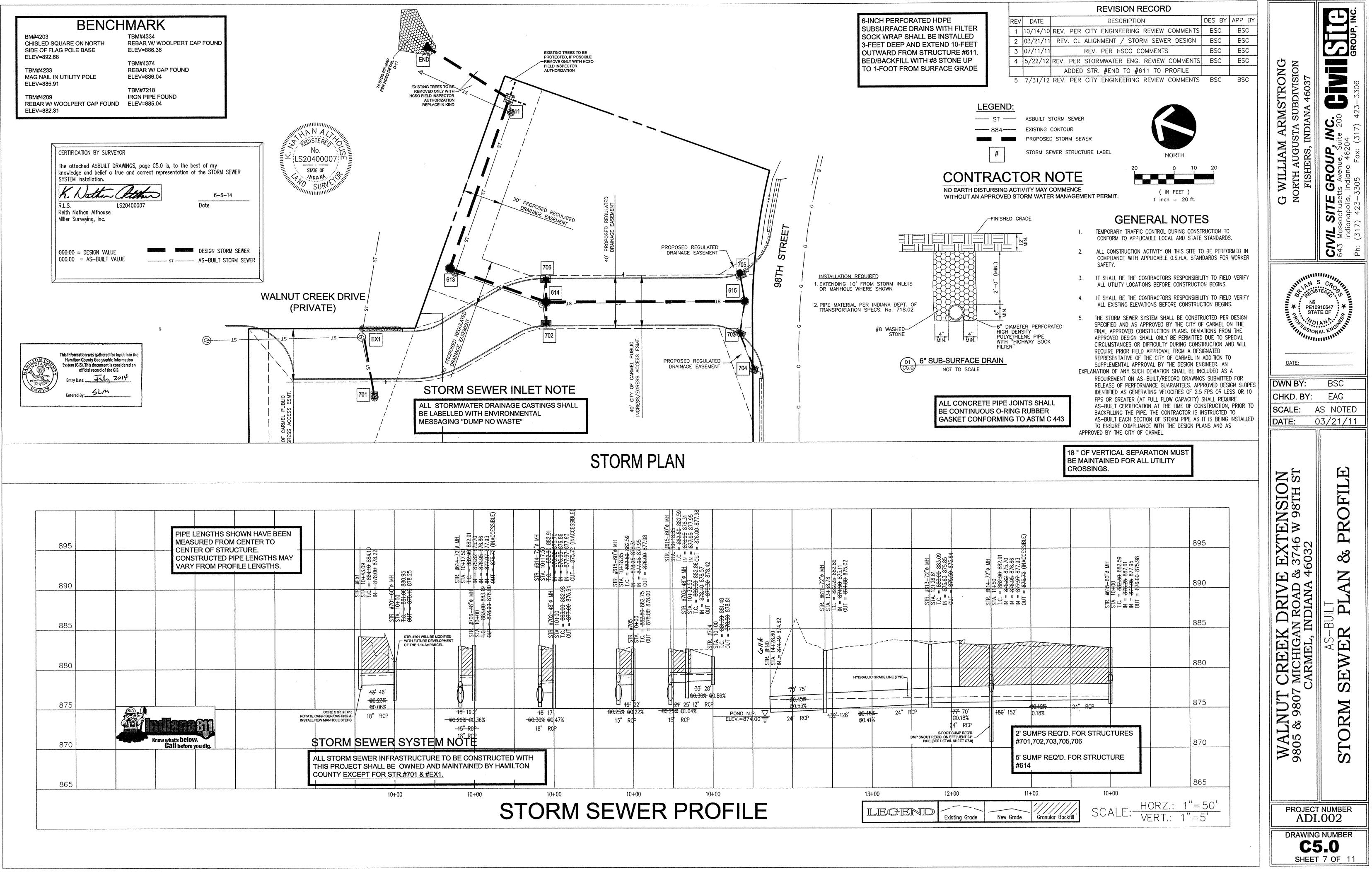
To: Hamilton County Surveyor

RE: NORTH AUGUSTA ARM 1 + ARM 1 EXTENSION

I hereby certify that:

- 1. I am a Registered Land Surveyor or Engineer in the State of Indiana.
- 2. I am familiar with the plans and specifications for the above referenced subdivision.
- 3. I have personally observed and supervised the completion of the drainage facilities for the above referenced subdivision.
- 4. The drainage facilities within the above referenced subdivision to the best of my knowledge, information and belief have been installed and completed in conformity with all plans and specifications.
- 5. The drainage facilities within the above referenced subdivision to the best of my knowledge, information and belief have been correctly represented on the Record Drawings, Digital Record Drawings and the Structure Data Spreadsheet.

Signature: Brim D. Cron Date: 6/2/14
Type or Print Name: BRIAN 5. CROSS
Business Address: CIVIL SITE GROUP, INC.
<u>160 W CARMEL DR., STE 240, CARMEL, IN 46032</u> Telephone Number: <u>317-810-1677</u>
INDIANA REGISTRATION NUMBER PE (09/0647 NO.



This copy printed from Digital Archive of the Hamilton County Surveyor's Office; One Hamilton Co. Square, Ste., Noblesville, In 46060