



Kenton C. Ward, CFM Surveyor of Hamilton County Phone (317) 776-8495 Fax (317) 776-9628

Suite 188
One Hamilton County Square
Noblesville, Indiana 46060-2230

To: Hamilton County Drainage Board

Date: October 10, 2006

Re: Brandywine Subdivision Arm of Crooked Creek Drain

The following report is a revision of my report dated June 16, 2006. At the July 24, 2006 meeting of the Hamilton County Drainage Board, the board conducted a hearing for the construction of the proposed Brandywine Subdivision Arm of Crooked Creek Drain. (See Drainage Board Minutes Book 9, pages 325 to 330) At that time, the Drainage Board tabled the proposal in order for a new report to be generated which would modify the reconstruction assessment and reduce the scope of work for this arm.

Attached are plans, specifications, drain map, drainage-shed map, and schedule of assessments for the Reconstruction of the Brandywine Subdivision Regulated Drain located in Clay Township. This drain was petitioned by Marilyn Anderson & Randy Krupshaw on December 20, 2003 and forwarded by the Hamilton County Drainage Board at its January 12, 2004 to the Hamilton County Surveyor's Office for reconstruction.

This project will reconstruct the downstream portions of the pond outlet and regulate existing drainage features in the subdivision. The downstream portions will cover a distance of 1,539 feet that eventually outlets into the Crooked Creek Drain. Also, sub-surface drains are proposed to be regulated within the platted subdivision. The drainage area covers portions of Sections 6, Township 17 North, Range 3 East with a total acreage of approximately 15.6 acres.

Construction Project:

- 1) Clearing trees and brush along the existing drain.
- 2) Dredging the channel of the existing drain at a depth of 1.16 feet.
- 3) Placing 2-48" HDPE pipe and 1-24" RCP over six Eastern Panhandle high pressure gas lines within the drain.

4) Replacing the existing 24" CMP a new 24" RCP for the subdivision's pond outlet.

Below is the hydraulic data for the proposed project:

Watershed = 83.0 acres Brandywine Subdivision. Q_2 = 5 cfs Brandywine Subdivision Q_{10} = 50 cfs Brandywine Subdivision Q_{25} = 65 cfs Brandywine Subdivision. Q_{100} = 85 cfs 106^{th} Street Pipe Capacity(48"CMP) = 87.3 cfs

A 48" dia. CMP will convey the flow of the 100-year storm.

The construction of this drain will require acquisition of new easement from a triangular portion of the Evelyn N. Dunwoody property, Tract #17-13-06-00-00-027.000 west of the existing drain. The new easement will reflect a 30 foot easement from the top of bank of the reconstructed ditch. No construction is to be performed in the new easement. The easement is necessary in order to meet the requirements of IC 36-9-27-33. The easement is described as follows:

Brandywine drainage easement across Evelyn N. Dunwoody, (DR. Bk.353, Pg.7117).

A part of the West half of the Southeast Quarter of Section 6, Township 17 North, Range 3 East, in Clay Township, Hamilton County, Indiana and being more particularly described as follows:

Commencing at the Southeast corner of the West half of the Southwest Quarter of Section 6, Township 17 North, Range 3 East, said point also being the Southeast corner of the lands described in Deed Record Book 353, Page 717; thence North 0 degrees 17 minutes 36 seconds East, along the East line of the said half quarter, also being the East line of the said lands a distance of 231.84 feet to the POINT OF BEGINNING of the easement herein described; thence continuing North along said line, a distance of 118.16 feet to the Northeast corner of the said lands; thence South 89 degrees 43 minutes 05 seconds West, parallel to the South line of the said half quarter section, being along the North line of the said lands a distance of 37.60 feet; thence South 17 degrees 24 minutes 45 seconds East, a distance of 123.64 feet to the POINT OF BEGINNING, said easement containing 0.051 acres more or less.

The description of the drain to be reconstructed is as follows:

Description for the Mainline of the Brandywine Drain.

A part of the Southeast Quarter of Section 6, Township 17 North, Range 3 East, in Clay Township, Hamilton County, Indiana and being described as follows:

Commencing at the Southeast corner of the Southeast Quarter of Section 6, Township 17 North, Range 3 East; thence South 89 degrees 42 minutes 22 seconds West, along the South line of the said Quarter section a distance of 1219.97 feet to a point intersection with the approximate center of the existing Brandywine Drain; thence South 17 degrees 24 minutes 45 seconds East, along the center of the said drain a distance of 25.92 feet to the POINT OF BEGINNING of this description; thence North 17 degrees 24 minutes 45 seconds West, along the center of the said drain a distance of 364.35 feet; thence North 0 degrees 17 minutes 36 seconds East, along the center of the said drain, being parallel to the West line of the East half of the said Quarter section a distance of 314.92 feet to the South line of the Brandywine Section Two Addition, Recorded in Plat Book 7, Pages 155-158, in the Hamilton County Records Office; thence North 51 degrees 04 minutes 14 seconds East, along the center of the said drain and being along the said South line a distance of 633.04 feet; thence North 1 degree 58 minutes 50 seconds East, a distance of 290.11 feet to the POINT OF ENDING

The description of the drains within Brandywine Subdivision which will become regulated drain and to be maintained is as follows:

Description for the Line A of the Brandywine Drain.

A part of the Southeast Quarter of Section 6, Township 17 North, Range 3 East, in Clay Township, Hamilton County, Indiana and being described as follows:

Commencing at the Southeast corner of the Southeast Quarter of Section 6, Township 17 North, Range 3 East; thence South 89 degrees 42 minutes 22 seconds West, along the South line of the said Quarter section a distance of 721.79 feet; thence North 0 degrees 00 minutes 00 seconds East, a distance of 1668.54 feet to the POINT OF BEGINNING of this description; thence North 2 degrees 34 minutes 14 seconds East, a distance of 320.22 feet; thence North 59 degrees 34 minutes 14 seconds East, a distance of 103.74 feet; thence North 11 degrees 40 minutes 46 seconds West, a distance of 271.21 feet; thence North 4 degrees 55 minutes 19 seconds West, a distance of 50.33 feet; thence North 11 degrees 10 minutes 46 seconds West, a distance of 307.81 feet to the POINT OF ENDING. This line runs along the east side of lots 5, 7, 30, 29 and 28 and the west side of lots 4, 8, 17, 16 and 15.

Description for the Line B of the Brandywine Drain.

A part of the Southeast Quarter of Section 6, Township 17 North, Range 3 East, in Clay Township, Hamilton County, Indiana and being described as follows:

Commencing at the Southeast corner of the Southeast Quarter of Section 6, Township 17 North, Range 3 East; thence South 89 degrees 42 minutes 22 seconds West, along the South line of the said Quarter section a distance of 441.61 feet; thence North 0 degrees 00 minutes 00 seconds East, a distance of 1566.89 feet to the POINT OF BEGINNING of this description; thence North 54 degrees 13 minutes 25 seconds East, a distance of 160.25 feet; thence North 50 degrees 04 minutes 14 seconds East, a distance of 336.99 feet; thence North 0 degrees 03 minutes 20 seconds East, a distance of 788.29 feet to the POINT OF ENDING. This line runs along the east side of lots 1, 10, 11 and the south side of lots 12, 13 and 14.

Description for the Line "C" of the Brandywine Drain.

A part of the Southeast Quarter of Section 6, Township 17 North, Range 3 East, in Clay Township, Hamilton County, Indiana and being described as follows:

Commencing at the Southeast corner of the Southeast Quarter of Section 6, Township 17 North, Range 3 East; thence South 89 degrees 42 minutes 22 seconds West, along the South line of the said Quarter section a distance of 756.15 feet; thence North 0 degrees 00 minutes 00 seconds East, a distance of 1520.11 feet to the POINT OF BEGINNING of this description; thence North 87 degrees 25 minutes 46 seconds West, along the projection of the South line of lot #27 of the Brandywine Addition Section Two, Recorded in Plat Book 7, Pages 155-158, in the Hamilton County Records Office a distance of 299.34 feet; thence North 2 degrees 34 minutes 14 seconds East, parallel with and 12.00 feet East of the East line of lot #22 a distance of 135.00 feet to the POINT OF ENDING. This line runs between lots 26 and 27 and along the east side of lots 9 and 10.

Description for the Line "D" of the Brandywine Drain.

A part of the Southeast Quarter of Section 6, Township 17 North, Range 3 East, in Clay Township, Hamilton County, Indiana and being described as follows:

Commencing at the Southeast corner of the Southeast Quarter of Section 6, Township 17 North, Range 3 East; thence South 89 degrees 42 minutes 22 seconds West, along the South line of the said Quarter section a distance of 566.24 feet; thence North 0 degrees 00 minutes 00 seconds East, a distance of 1601.49 feet to the POINT OF BEGINNING of this description; thence North 34 degrees 50 minutes 27 seconds East, along the projection of the East line of lot #15 of the Brandywine Addition Section One, Recorded in Plat Book 6, Pages 52-56, in the Hamilton County Records Office a distance of 190.46 feet to the mid point of a curve, being a non-tangent curve, concave to the North, having a radius of 38.00 feet, with the bearing to the radius being North 34 degrees 50 minutes 27 seconds East, a central angle of 127 degrees 01 minutes 39 seconds, and a chord of 68.02 feet bearing South 55 degrees 22 minutes 42 seconds East and being the POINT OF ENDING. This line runs between lots 14 and 15.

The Mainline consists of 1593 feet of open ditch.

Line "A" consists of 597 feet of open ditch (swale), 236 feet of 18" X 28" RCP and 205 feet of open ditch (swale).

Line "B" consists of 340 feet of two (2)- variable diameter (12"-18") PVC pipe, 513 feet of open ditch (swale), and 61 feet of two (2)- 18"X28" RCP.

Line "C" consists of 258 feet of 18" RCP and 153 feet of 6" SSD.

Line "D" consists of 183 feet of 15" CMP.

No construction is to be performed on Lines A, B, C and D under this report. These portions of the drain are to be accepted into the regulated drain system under current conditions. Improvements to these lines will be done under maintenance.

COST ESTIMATE

The cost estimate for this work shall be as follows:

assessment of \$2,000.00 for each parcel.

Mainline Work

+ 1	b Total (Mainline Work) 5% contingencies	\$1,500.00 \$15,000.00 \$105,340.00 \$15,801.00
Damages (30' Easement on Dunwoody par	rcel)	\$ 3,500.00 \$ 124,641.00

I have reviewed the drainage shed for Brandywine Subdivision Drain and upon considering all parcels individually; I believe that each parcel within the drainage shed will have equal benefits by land use as provided by the drain. Therefore I recommend each tract be assessed on the same basis equally by land use. I recommend that each tract within Brandywine be assessed as residential at a reconstruction assessment of \$2,689.00 per lot. For Highways and Roads, I recommend a reconstruction assessment of \$20,000.00 lump sum. For the Pilgrim Lutheran Church of Indianapolis Parcel # 17-13-06-04-05-001.000, I recommend an assessment of \$20,000.00. For Parcels # 17-13-06-04-05-001.001 and 17-13-06-04-05-001.004 owned by the Corporation of the Presiding Bishop, I recommend an

The landowners are currently being assessed for maintenance in the Crooked Creek Drain shed. Therefore, the maintenance rates will not change.

I believe that there will be damages on the parcel owned by Evelyn Dunwoody. (Parcel #17-13-06-00-00-027.000) on this project. Based on the market value of \$70,000 per acre and .05 acres of easement on this land, damages to be given to Evelyn Dunwoody will total \$3,500.00.

I believe that there will no damages on the parcel owned by Pilgrim Lutheran Church of Indianapolis Inc. (Parcel # 17-13-06-04-05-001.000) on this project. The improvements on this tract are on the existing open ditch which crosses the tract. Also, the improvements required on the proposed easement of this property would be required for any future building project for this parcel.

An existing 30' drainage easement is located in Park at Weston Place Section 1, P.C.#1,Slide Number 58, Instrument #9537316, June 2, 1995 recorded by the Hamilton County Recorder adjoins this drain. Therefore, additional easement will not be required.

Two parcels in the Brandywine Subdivision will have work done in existing easements. Those easements are shown on the the plat of Brandywine Subdivision as recorded by the Hamilton County Recorder, Book 6, Page Nos.52-56, Instrument #4653, November 12,1976. Those parcels are shown in the following table. I believe no damages will be incurred by these parcels as a result of this proposal.

Property Owner	Parcel #	Parcel Acreage
Allen, James N. & Monica M.	17-13-06-04-04-006.000	2.63
Jordan, S Anita	17-13-06-04-04-007.000	3.76

Since this area is an urbanized area, the Brandywine Subdivision Drain will be designated an urban drain per IC 36-9-27-67.

This project requires working in three gas pipeline easements and two pipeline companies. On October 28, 2005, our office requested permission to work in Eastern Panhandle's easement. In an e-mail dated November 21, 2005, Teresa McGee requested some additional details and text which have since been made to the plan. Later that day, Ms. McGee per phone conversation with the Project Engineer verbally agreed that these conditions would meet their requirements to work in Eastern Panhandle's easement. An approval email was sent on September 12, 2006 by Eastern Panhandle.

The second company, Buckeye Pipe Line Company, requested an application be made to work in their easement. Plans were submitted to their office on January 26, 2006 and February 13, 2006. In a letter dated March 18, 2006, Buckeye Pipe Line Company approved the plans for this project and granted permission to work in their easement.

This project will require a Rule 5 NPDES permit since the area of disturbed land will be more than 1 acre. This NPDES plan was deemed sufficient on May 5, 2006. A letter to the Army Corps of Engineers was sent on May 8, 2006 to determine if a Section 404 permit would be required for this project. In a letter dated July 11, 2006, the Corps of Engineers responded that no permit would be required. Due to this, a 401 Water Quality Certification will not be required by IDEM. Because the drainage area upstream of this construction is less than 1 square mile, a permit from IDNR will not be required.

A letter was sent to the Joel Thurman with the County Highway department on September 12, 2006 to address an existing surface water problem in the right-of-way on 3862 Brandywine Court.

I recommend that the Board set a hearing for this reconstruction for November 27, 2006.

Walter A. Evans, P.E.

Project Engineer

Hamilton County Surveyor's Office

wae

Comes now the undersigned landowners of Hamilton County, who petition the Hamilton County Drainage Board as follows:

- 1. They are the owners of a least 10% or more in acreage within the drainage shed of the proposed drain.
- 2. That they are the owners of the lands described.
- 3. That they now desire that a regulated drain be established in _C____ Township.
- 5. No other public lands or owners are located in the area which would affect improvement.
- 6. That the general route of the proposed drain is shown in the attached plan which is marked Exhibit "B" and made a part hereof.
- 7. That in the opinion of the Petitioner, the costs, damages, and expenses of the proposed improvement will be less than the benefits which will result to the owners of the land to be benefited thereby.
- 8. That in the opinion of Petitioner, the proposed improvement will benefit a public highway in Hamilton County, Indiana, improve the public health and be of public utility.

9. That Petitioners shall pay the cost of notice and all legal costs if the Petition is dismissed.

10. Petitioner shall post a bond, if required, to pay the cost of notice and all legal costs in the case the improvement is not established.

	/ v not established/	V	V \
	9		\ \ \ \ \ \ \ \ \ \ \ \ \ \ \ \ \ \ \
	Signature	Printed Name	Printed Address
	, Jaman	James N. ALLEN	3933 Shelborne Ct
	2 Set Watern	daNet Watkins	3840 Shelharne Ct
	3 Sicher L. Ellswort	A Richard C. Illswort	the 3744 Theborne ct-
	y Dance Roeder	Janke Roeder	3717 Shelborne Ct.
	5 Jewi Bro	KENIN BROWN	3773 SHELBORNECT.
	6 Dine D. Moran	Diane D. Moran	3847 Shelborne G. Dynorax
	7 Polyply	Phill-PA REPLOGIE	3613 BRANSY WWW. Cirk-
7	& Hay Berlyn	MANK HENDENSON	3901 ShELBORNE CT
	Sasta Manau	Handall Krypsaw	3884 Shelborne Cf.
ĵ	in Earl & Pope	Earl E. Pope	3805 Shelborne A
0	Ja Ell	Guy Eoff	3610 Shelborne Ct.
)	12 SA Jordan	SA JORD AN	39.28 Sh of home (

GRRY A. MILLER

3661 SHELBORNE CT.

grinsed name Sign.

Sign.

Sign. TONY LUU 3643 BRANDY WINE CIR, 14 Billie J. Scott 3637 Brandywine Cir. 5 am Murtock Ann Mardock 3631 Brandywine Cir. 16 Sherman Lee 3619 Brandywine Cir. 17 Debra B. Loyd Debra B. Loyd 3818 Shelborne Ct. 18 John melandin 3655 Brandywine Circle. John McCarle 19 Solome JOHN B CRAWE 3780 Shelbome Ct. 20 1900 3906 The Boxes Ct. GEORGE Did!

STATE OF INDIANA)
COUNTY OF HAMILTON)

BEFORE THE HAMILTON COUNTY DRAINAGE BOARD NOBLESVILLE, INDIANA

IN THE MATTER OF THE RECONSTRUCTION OF THE

Crooked Creek Drain, Brandywine Subdivision Reconstruction

FINDINGS AND ORDER FOR RECONSTRUCTION

The matter of the proposed Reconstruction of the Crooked Creek Drain, Brandywine Subdivision Reconstruction came before the Hamilton County Drainage Board for hearing on November 27, 2006, on the Reconstruction Report consisting of the report and the Schedule of Damages and Assessments. The Board also received and considered the written objection of an owner of certain lands affected by the proposed Reconstruction, said owner being:

Evidence was heard on the Reconstruction Report and on the aforementioned objections.

The Board, having considered the evidence and objections, and, upon motion duly made, seconded and unanimously carried, did find and determine that the costs, damages and expenses of the proposed Reconstruction will be less than the benefits accruing to the owners of all land benefited by the Reconstruction.

The Board having considered the evidence and objections, upon motion duly made, seconded and unanimously carried, did adopt the Schedule of Assessments as proposed, subject to amendment after inspection of the subject drain as it relates to the lands of any owners which may have been erroneously included or omitted from the Schedule of Assessments.

The Board further finds that it has jurisdiction of these proceedings and that all required notices have been duly given or published as required by law.

Wherefore, it is ORDERED, that the proposed Reconstruction of the Crooked Creek Drain, Brandywine Subdivision Reconstruction be and is hereby declared established.

Thereafter, the Board made inspection for the purpose of determining whether or not the lands of any owners had been erroneously included or excluded from the Schedule of Assessments. The Board finds on the basis of the reports and findings at this hearing as follows:

HAMILTON COUNTY DRAINAGE BOAF

PRESIDENT

Member

Member

ATTEST

BEFORE THE HAMILTON COUNTY DRAINAGE BOARD IN THE MATTER OF

Crooked Creek Drain, Brandywine Reconstruction

N	\cap	П	1 -	Г	\sim	ᄗ
TA	U	1	-	L	C	ட

То	Whom	Ιt	May	Concern	and: Hairston,	Dyrll	Т.	
					N			

Notice is hereby given of the hearing of the Hamilton County Drainage Board concerning the reconstruction of the Crooked Creek Drain, Brandywine Reconstruction on November 27, 2006, at 9:05 A.M. in Commissioners Court, Hamilton County Judicial Center, One Hamilton County Square, Noblesville, Indiana. Construction and maintenance reports of the Surveyor and the Schedule of Assessments proposed by the Drainage Board have been filed and are available for public inspection in the office of the Hamilton County Surveyor.

Hamilton County Drainage Board

Attest:Lynette Mosbaugh

IN THE MATTER OF

Brandywine Subdivision Arm of Crooked Creek Drain

NOTICE

To Whom It May Concern

In compliance with 327 IAC 15-5 (Rule 5), notice is hereby given that construction of Brandywine Subdivision Arm of Crooked Creek Drainage project located in Clay Township, Hamilton County, Indiana is scheduled to commence on July 1, 2006 and construction should be completed on October 1, 2006. The project is located south of Brandywine Subdivision near the intersection of 106th Street and Shelbourne Road. Run-off from the project site will discharge to Crooked Creek. Questions or comments should be directed to Walter Evans P.E. One Hamilton County Square, Suite 188 Noblesville, IN 46060, (317) 776-8495."

Hamilton County Drainage Board

Attest: Lynette Mosbaugh

IN THE MATTER OF

Brandywine Arm of Crooked Creek Drain

NOTICE

To Whom It May Concern

In compliance with 327 IAC 15-5 (Rule 5), notice is hereby given that the Brandywine Arm of the Crooked Creek Drain project located in Clay Township, Hamilton County, Indiana is scheduled to commence after January 1, 2007 and construction should be completed on June 1, 2007. The project is located west of Shelborne Road north of 106 Street. Run-off from the project site will discharge to Crooked Creek. Questions or comments should be directed to Andrew Conover, One Hamilton County Square, Suite 188 Noblesville, IN 46060, (317) 776-8495."

Hamilton County Drainage

Board

Attest:Lynette Mosbaugh

STATE (OF :	INDIANA)				
)	SS	BEFORE	THE	HAMILTON
)				
COUNTY	OF	HAMILTON)		DRAINAG	GE BO	OARD

IN THE MATTER OF Crooked Creek Drain, Brandywine Reconstruction

NOTICE

Notice is hereby given that the Hamilton County Drainage Board at its regular meeting November 27, 2006 adopted the reconstruction report of the Surveyor and the Amended Schedule of damages and assessments including annual assessment for periodic maintenance, finding that the costs, damages and expense of the proposed improvement would be less than the benefits which will result to the owner of lands benefited thereby.

The Board issued an order declaring the proposed improvement established. Such findings and order were marked filed and are available for inspection in the Office of the Hamilton County Surveyor.

If judicial review of the findings and order of the Board is not requested pursuant to Article VIII of the 1965 Indiana Drainage Code as amended within twenty (20) days from the date of publication of this notice, the findings and order shall become conclusive.

HAMILTON COUNTY DRAINAGE BOARD

BY: Steven C. Dillinger
PRESIDENT

ATTEST: Lynette Mosbaugh

EXECUTIVE SECRETARY

BEFORE THE HAMILTON COUNTY DRAINAGE BOARD IN THE MATTER OF

Crooked Creek Drain, Brandywine Reconstruction

7.	0	П	7	г,	~	L
Γ		ш		L		Ľ

То	Whom	It	Мау	Concern	and: Hairston,	Dyrll	T

Notice is hereby given of the hearing of the Hamilton County Drainage Board concerning the reconstruction of the Crooked Creek Drain, Brandywine Reconstruction on July 24, 2006, at 10:00 A.M. in Commissioners Court, Hamilton County Judicial Center, One Hamilton County Square, Noblesville, Indiana. Construction and maintenance reports of the Surveyor and the Schedule of Assessments proposed by the Drainage Board have been filed and are available for public inspection in the office of the Hamilton County Surveyor.

Hamilton County Drainage Board

Attest:Lynette Mosbaugh

OFFICE OF

HAMILTON COUNTY DRAINAGE BOARD

Notice of Hearing on Reconstruction & Schedule of Assessments and Damages on the Crooked Creek, Brandywine Arm. Revised Hearing

Hairston, Dyrll T 3879 Shelborne Ct Carmel, IN 46032

The reconstruction report of the Surveyor and schedule of damages and benefits as determined by the Drainage Board for the proposed improvement known as **Crooked Creek**, **Brandywine Arm** have been filed and are available for inspection in the office of the County Surveyor. The schedule of assessments shows the following lands in your name are affected as follows:

Description of Land	Acres	Damages	Reconst.	% of	Maint.
17-13-06-04-04-004.000	Benefited		Assmt.	Total	Assmt.
BRANDYWINE 2ND LOT 27	One Lot	Zero	\$2,689	2.16%	*
*No change in current maintenance asses	ssment rate.				

The hearing on the Surveyor's reconstruction report and on the schedules of damages and assessments are set for hearing at 9:05 A.M. on November 27, 2006, in the Commissioner's Court. The law provides the objects must be written and filed not less than 5 days before the date of the hearing. Objections may be for causes as specified by law and which are available at the Surveyor's Office. Written evidence in support of objections may be filed. The failure to file objections constitutes a waiver of your right to thereafter object, either before the Board or in court on such causes, to any final action of the Board. On or before the day of the hearing before the Board, the Surveyor shall and any owner of affected lands may cause written evidence to be filed in support of or in rebuttal to any filed objections.

HAMILTON COUNTY DRAINAGE BOARD One Hamilton County Square, Ste. 188 Noblesville, IN 46060-2230

This drain shall be designated as an Urban Drain.

AFTER FIVE DAYS RETURN TO
HAMILTON COUNTY DRAINAGE BOARD

SUITE 188 ONE HAMILTON COUNTY SQUARE NOBLESVILLE, INDIANA 46060-2230





landdollandollaladdolladdolladdolladd



46032+8275-79 R027





Kenton C. Ward, CFM Surveyor of Hamilton County Phone (317) 776-8495 Fax (317) 776-9628

Suite 188 One Hamilton County Square Noblesville, Indiana 46060-2230

March 25, 2008

To: Hamilton County Drainage Board

Re: Brandywine Arm to Crooked Creek Regulated Drain Reconstruction Final Inspection Report

FINAL INSPECTION REPORT

Please regard this letter as the inspector's final report on the Brandywine Arm to Crooked Creek Regulated Drain construction, located in Section 6 Township 17 North, Range 3 East, Clay Township in Hamilton County, Indiana.

The construction installed a new arm, the Brandywine Arm, to Crooked Creek Drain. The new arm consisted of 1544 feet of open ditch and 96' of 36" HDPE pipe. The as-built plans have been completed and are attached.

The date of the Surveyor's Report for the Brandywine Arm to Crooked Creek Drain was October 10, 2006. The Reconstruction Hearing was held on November 27, 2006. (Drainage Board Minutes Book 9, Pages 547 -556).

The Hamilton County Drainage Board awarded the contract on January 22, 2007 to Valenti Held Contractor / Developer. Valenti Held Contractor / Developer bid amount was \$68.381.00 (Drainage Board Minute Book 10, Page 35).

Statement of All Incurred Expenses Paid signed by the contractor as required in IC 36-9-27-82(b) was received on October 29, 2007. The contractors claim for release of retainage was submitted on July 5, 2007.

On 4-10-2008, during the preparation of the final report of the project, it was discovered that the contractor had received payment of \$2,352.00 for 80 feet of 24" HDPE pipe that had been deleted from the project. The contractor was notified of this error and on 4-29-2008 a check was received from the contractor, Valenti-Held, for the amount of \$2,352 to reimburse for the overpayment. The amount was placed into the reconstruction account for the Brandywine Arm to Crooked Creek.

There was one change order for this project Change Order #1 Dated March 25, 2008.

The change order details are as follows:

Change Order #1

The following items were deleted from the Brandywine Arm to Crooked Creek Reconstruction Project:

19" x 30" ERCP 20 LF @ \$75.10 per LF 19" x 30" Elliptical End Section 2@ \$1,555.00 each 24: HDPE Dual Wall Non-perforated pipe 80 LF @ \$29.40 per LF Reno Mattress 16' x 12'x 9' - 1 each @ \$1,650.00 Change Order #1 Total (deduct)	\$1,502.00 \$3,110.00 \$2,352.00 <u>\$1,650.00</u> \$8,614.00
Contractor's Bid Less Change Order #1 (deduct) Reconstruction Total	\$68,381.00 - <u>\$8,614.00</u> \$59,767.00
Payment for N.O.I. Total construction cost	\$100.00 \$59,867.00

As of April 29, 2008, I hereby attest to and agree that the construction was installed according to the specified plans and change orders and have approved such work under IC 36-9-27-82(a). All inspections have been completed. Final inspection was on October 17, 2007 for the work.

Pay Requests for this project submitted and paid as allowed in IC 36-9-27-81 are as follows:

Pay Request #1 submitted 4-16-07	\$1,935.00
15% Retainage withheld	\$290.25
Claim Paid 5-15-2007	\$1,644.75
B B 1 1 1 1 1 1 1 1 1 1 1 1 1 1 1 1 1 1	
Pay Request #2 submitted 5-10-07	\$4515.00
15% Retainage withheld	<u>\$677.25</u>
Claim Paid 5-30-2007	\$3,837.75

Pay Request #3 submitted 6-12-07 15% Retainage withheld Claim Paid 7-10-2007	\$55,669.00 <u>\$8,350.35</u> \$47,318.65
Retainage Request submitted 7-5-07 Claim Paid 11-14-2007	\$9,317.85 \$9,317.85
Contractor's Bid Total paid to Valenti Held Contractor	\$68,381.00 \$62,119.00
Returned from Valenti Held Contractor	\$2,352.00
Reconstruction Total Payment for N.O.I. Total construction cost	\$59,767.00 \$100.00 \$59,867.00
Engineer's Estimate	\$124,641.00
Reconstruction Assessment Total Reconstruction Cost Unexpended Funding	\$124,641.00 \$59,867.00 \$64,774.00

Per Indiana Code 36-9-27-85(d), I recommend that the unexpended construction funds be transferred to the periodic maintenance fund for the Brandywine Arm to Crooked Creek Regulated Drain. This would allow some of the work on lines A, B, C, and D as shown on the plan to be done. This was outline in my report.

I recommend the Board approve the construction as complete and acceptable.

Respectfully,

Andrew Conover

	· · · · ·	Commence of the Commence of th	Annual profession in	
	BRANdywing Asb	UIT. 7 6-4-07		
574	Description	ELEURION		
0+00	R 48" CMP	888.71 89.33		
0+18 0+72	FL 36' Porcy			
	. 1 L	889.67		
1+22	F 36" Pory	870.24		
1+27	FL 12" Cmp	890.19		
4412	FE 36" Pay	891.31		
4+62	FE 36" Pory	89/,57'		·
13+00	F Direy	894.23		
13+16	A Concrite	894.7g		~~~ <u>~</u>
14197	R 74"cmp	895.50		Fallenge - C
15+17	R 24" Cmp	895,39		
15+17	Oven From	897.52'		
18'	0+00-0+18= 3.448	6pen		
<i>54′</i>	O+18-0+72 = 10.6398	Open		
50'	0+72 - 1+22 = 1.14%	36" Pay	-	
290'	1+22-4+12 = 0.37%	Open		
So'	4HZ-4+6Z= 0.5Z8	" 34" Pory		
<i>8</i> 38'	4-2-13+00= 0.32%	Openj		
16'	13+00 - 13+16 = 3.44%	open Tapen		
181	1346-14497 - 0,40%	Concrete Su	14 L T	
20'	14+97 - 1547 = -0.55%	24"CMP		
				Vinda de la companya
			an mananan kanada garanga kata yan man in awan mili a manin kananan manin a	The state of the s
			and the second s	·
			a and a december of the state 	ar van die een een gebeure de kommen de een de de kommen de een de e Een de een d

This copy is from the Digital Archive of the Hamilton County Surveyor's Office; Noblesville, In 46060





Kenton C. Ward, CFM Surveyor of Hamilton County Phone (317) 776-8495 Fax (317) 776-9628

Suite 188 One Hamilton County Square Noblesville, Indiana 46060-2230

Map Correction-Field Verification

Drain Number: #250

Drain Length: 2546

Drain Name: Crooked Creek: Brandywine Arm

Change + / -: + 24

Date: 05-29-09

New Length: 2570

Verified By: SLM

Notes & Sketch:

a report was unitle on Oct. 10, 2006 and approved by the Board On Nov. 27, 2000. This outlined the pipe for the Brandy wine Arm of the Crooked Creck Drain. In mapping this arm two Changes should be much to the drain. I) The 4"SSD on Line "C" was never installed and therefore, it was mapped as 153' of 4"SSD. 2) Line "C" also contains 24' of 12"RCP between Strs. 192. This was never listed on the original uport.

* See attached Plans.

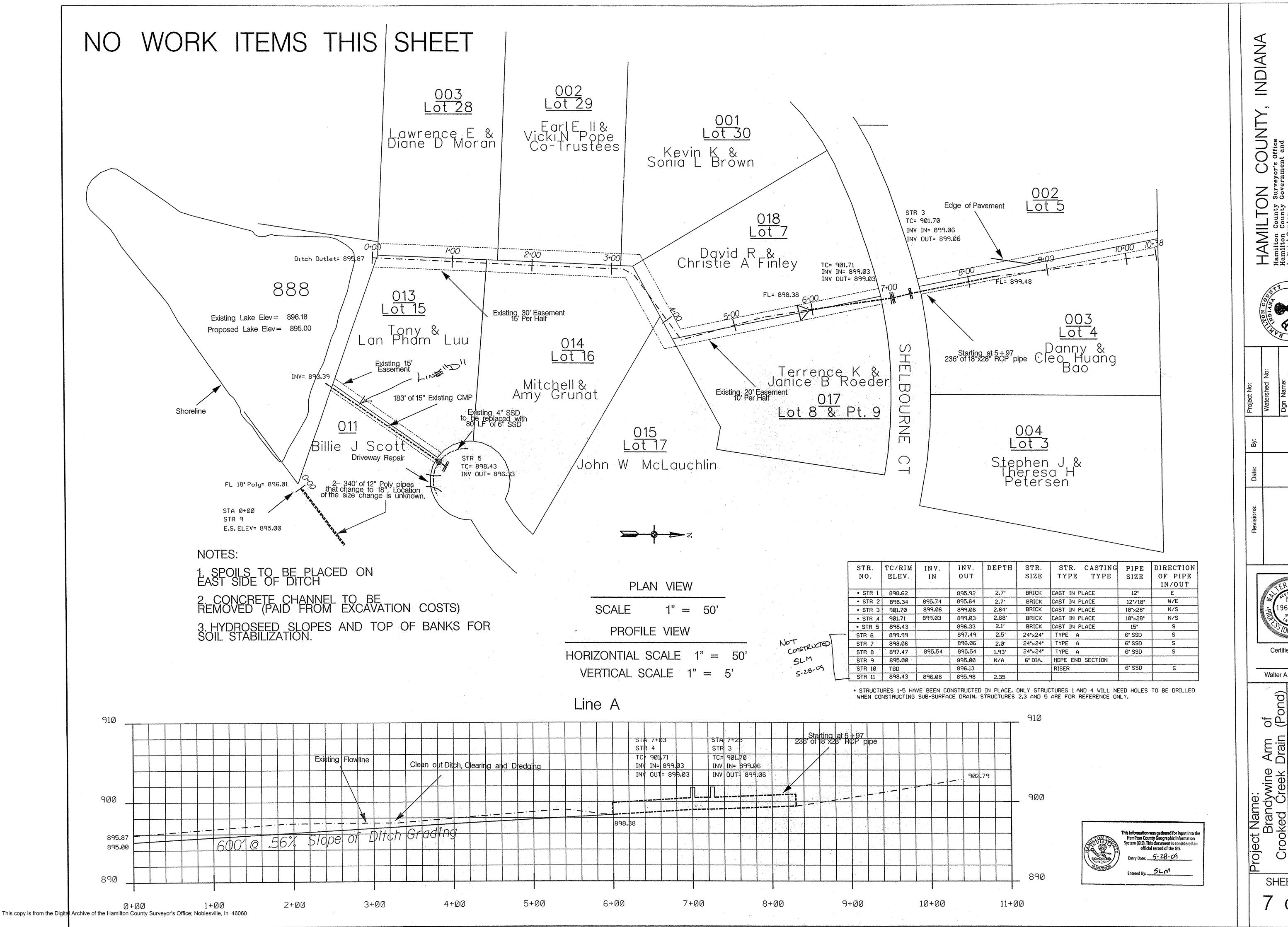
Suzanne L. Mills GIS Specialist

Gasb 34 Asset Price & Drain Length Log


Drain-Improvement: Crooked Creek Drain: Brandywine Arm

					If Applicable	
Drain Type:	Size:	Length	Length (DB Query)	Length Reconcile	Price:	Cost:
SUBDIVISION DRAIN					-	
Open		802	802		\$19.55 LF	\$15,679.10
RCP	18" x 28"	236	236		\$40.70 LF	\$9,605.20
PVC (Variable Size)	12" / 18"	*680	340		\$13.00 LF	\$8,840.00
Open		513	513		\$19.55 LF	\$10,029.15
RCP	18" x 28"	*122	61		\$40.70 LF	\$4,965.40
SSD	4"	153	153		\$0.75 LF	\$114.75
СМР	15"	183	183		\$18.00 LF	\$3,294.00
RCP	12"	24	24		\$7.25 LF	\$174.00
RCP	18"	258	258		\$10.50 LF	\$2,709.00
OFFSITE DRAIN	OPEN	1640	1640**		\$19.55 LF	\$32,062.00

Sum:		0	\$87,472.60
Final Report: 2570***			
Comments: *ParallelPipe	<u> </u>		
** PIPES INSTALLED WITH RECONSTRU	ICTION MAKES TO	TAL LINEAR FOOTAGE O	F DRAIN 1640.
*** DOES NOT INCLUDE OFFSITE FOOT	AGE		



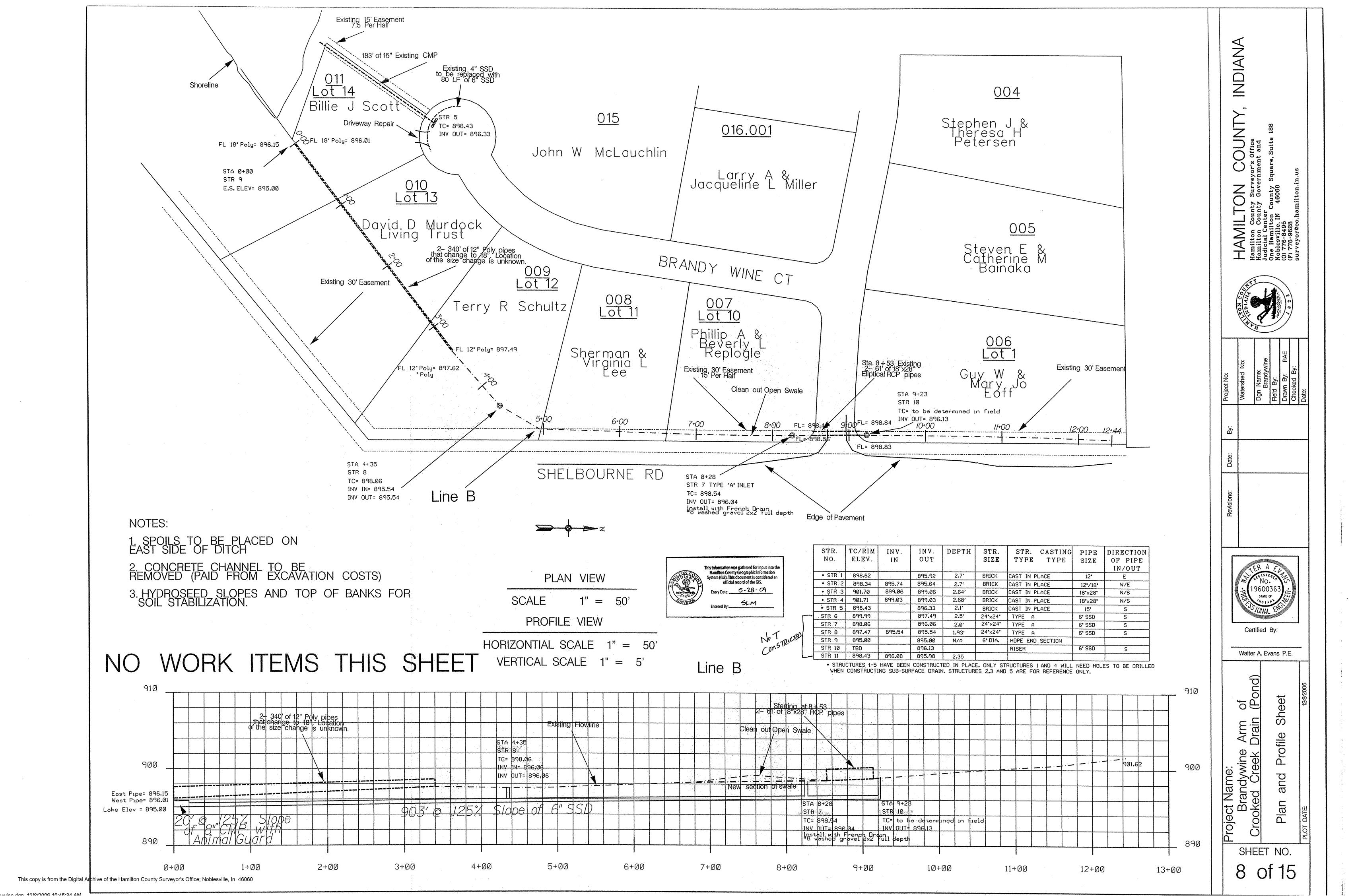


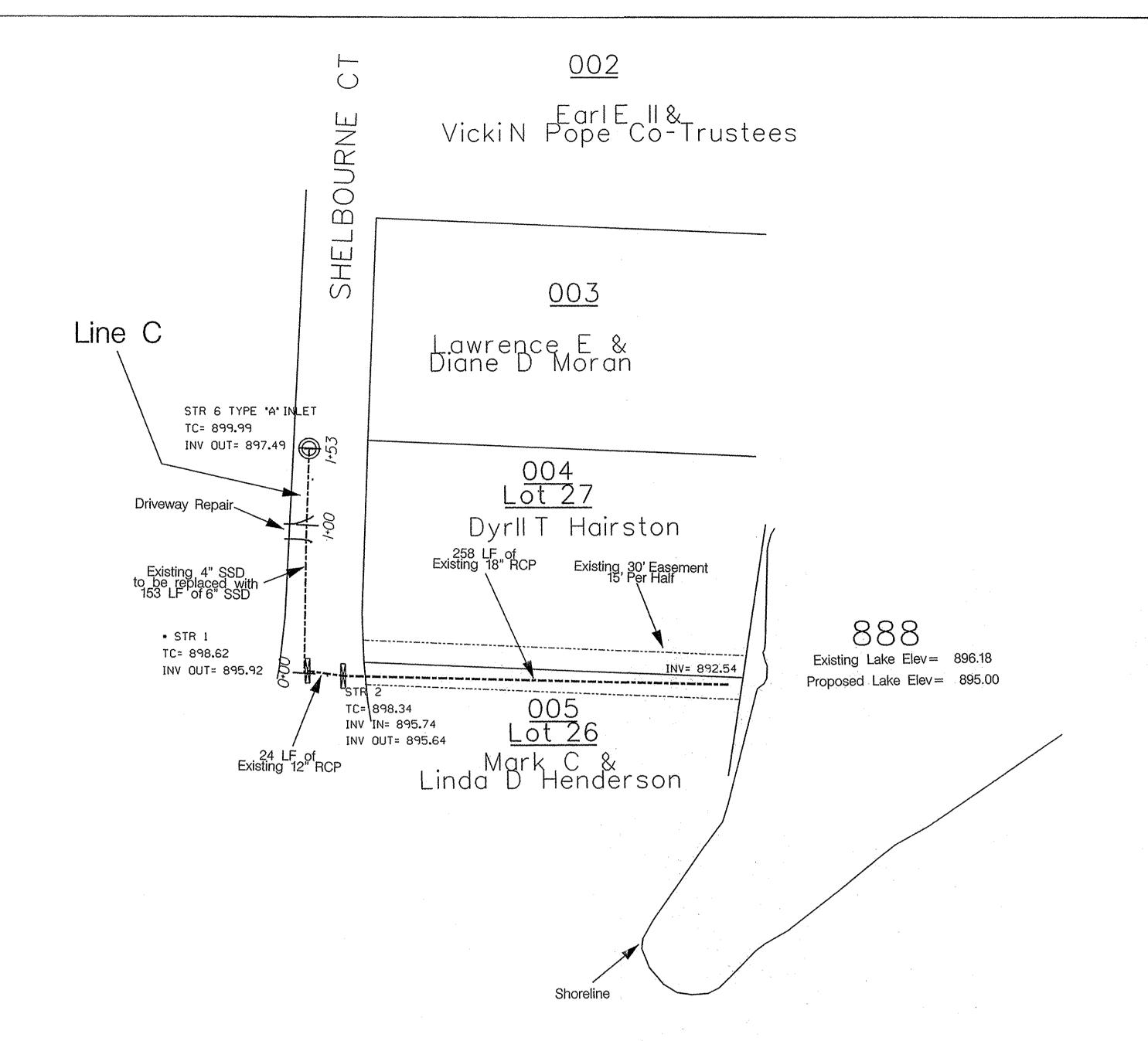


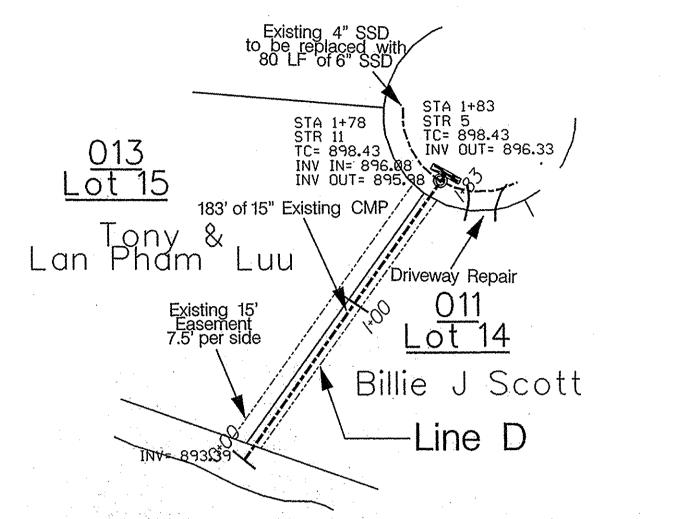
Walter A. Evans P.E.

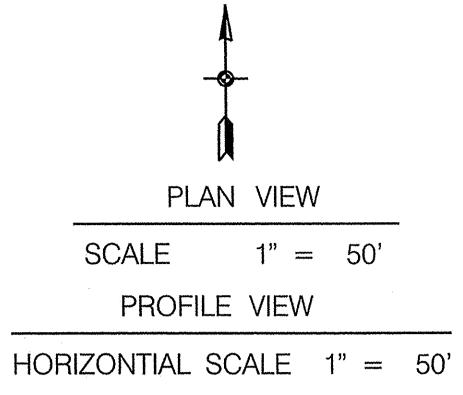
व D of and

> SHEET NO of 15









VERTICAL SCALE 1" = 5'

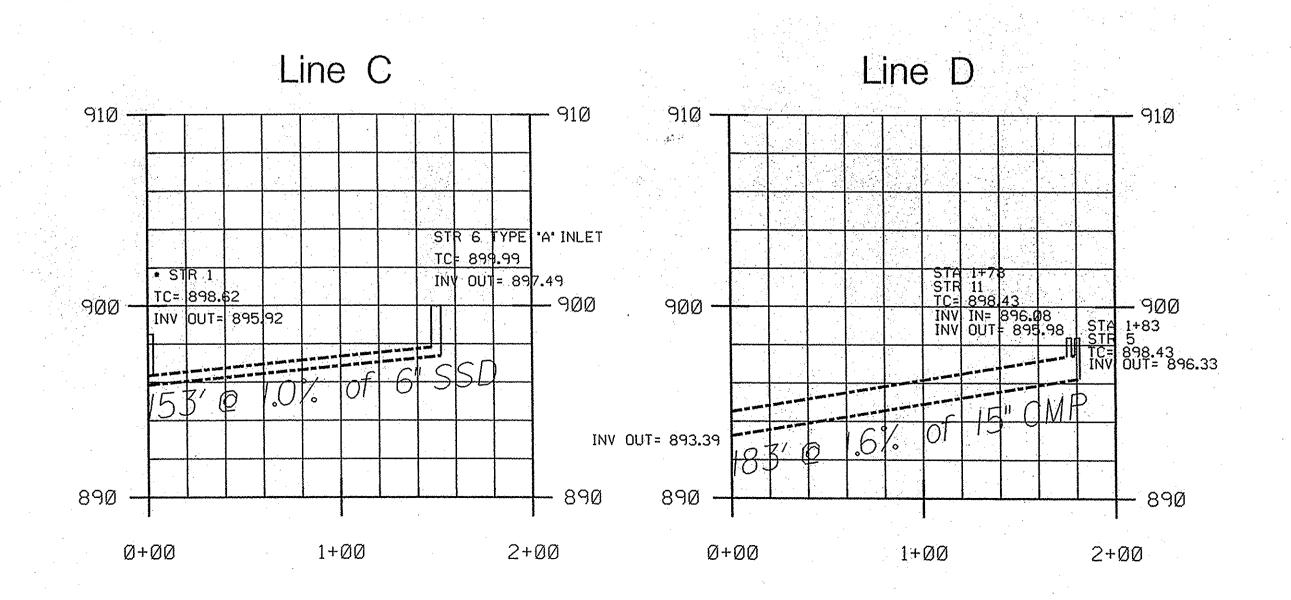
NO WORK ITEMS THIS SHEET


	STR.	TC/RIM	INV.	INV.	DEPTH	STR.	STR. CASTING	PIPE	DIRECTION
	NO.	ELEV.	IN	OUT		SIZE	TYPE TYPE	SIZE	OF PIPE IN/OUT
	• STR 1	898.62		895.92	2.7′	BRICK	CAST IN PLACE	12"	E
	• STR 2	898.34	895.74	895.64	2.7′	BRICK	CAST IN PLACE	12"/18"	W/E
	• STR 3	901.70	899.06	899.06	2.64	BRICK	CAST IN PLACE	18*×28*	N/S
to the second of	• STR 4	901.71	899.03	899.03	2.68′	BRICK	CAST IN PLACE	18*×28*	N/S
	• STR 5	898.43		896.33	2.1'	BRICK	CAST IN PLACE	15"	S
	STR 6	899.99		897.49	2.5′	24"×24"	TYPE A	6* SSD	S
10 TONSTRUCTED	STR 7	898.06	` .	896.06	2.0′	24"×24"	TYPE A	6* SSD	S
STRUCTOR	STR 8	897.47	895.54	895.54	1.93′	24"×24"	TYPE A	6* SSD	S
Collin	STR 9	895.00		895.00	N/A	6' DIA.	HDPE END SECTION		
\\\\\\\\\\\\\\\\\\\\\\\\\\\\\\\\\\\\\\	STR 10	TBD		896.13			RISER	6* SSD	S
	STR 11	898.43	896.08	895.98	2.35				

NOTES:

- 1. Str. 5 (Brandy Wine Ct.)— SSD to be at 2' depth. Invert of SSD to be at invert of structure.
- 2. Str 1 (Shelbourne Ct.)— SSD to be at 2' depth. Invert of SSD to be at invert of structure.
- 3. Hydroseed slopes and top of banks for soil stabilization.

This copy is from the Digital Archive of the Hamilton County Surveyor's Office; Noblesville, In 46060





INDIANA COUNTY,

Walter A. Evans P.E. of (Pond) Sheet

SHEET NO.

9 of 15